

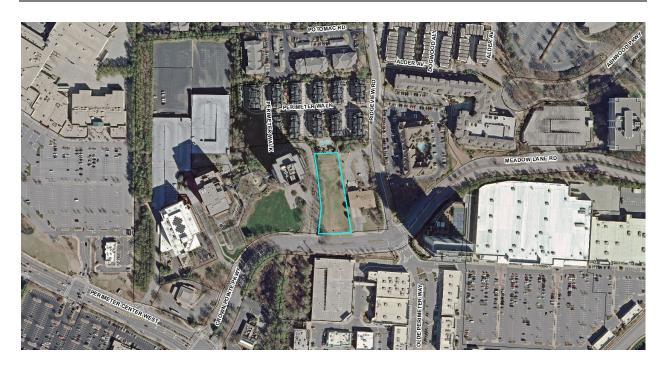
MEMORANDUM

To: Mayor and Council

From: Steve Foote, AICP

Date: July 28, 2014

Subject: RZ 14-061: Pursuant to the City of Dunwoody Zoning Ordinance, applicant, Marian C. Adeimy, on behalf of NitNeil Partners, LLC, seeks permission to rezone property currently zoned Office-Institution Conditional (O-Ic) to Office-Distribution (O-D) to allow for a change of previously approved use. The subject property is located at 1274 Crown Pointe Parkway, Dunwoody, GA 30338. The tax parcel is 18 349 01 003.



BACKGROUND

The site is located on the northern side of Perimeter Center West, along Crown Pointe Parkway, west of its intersection with Olde Perimeter Way. The property is currently zoned O-Ic (Office-Institution conditional District), with the following entitlements:

• Six (6)-story, 120-room hotel and two (2)-level parking deck

Pursuant to the City of Dunwoody Zoning Ordinance, applicant, Marian C. Adeimy seeks permission on behalf of NitNeil Partners, LLC to rezone the property currently zoned Office-Institution Conditional (O-Ic) to Office-Distribution (O-D) to allow for a change of previously approved use. The property consists of approximately 1.019 acres of land, located at 1274 Crown Pointe Parkway, Dunwoody, Georgia 30338. According to the conceptual site plan dated July 23, 2014, the applicant proposes to construct a four (4)-story self-storage

#L.2.



#L.2.

facility, totaling 80,872 square feet of gross floor area—only 61,527 square feet of which is net rentable unit and office space. The site will also include 8 parking and 2 loading spaces in an 8,250 square foot parking garage on the first level, and 3 additional parking spaces adjacent to the western side of the building.

Based on comments and concerns received at the City Council's First Read on June 9, 2014, the applicant has revised the proposed site plan, and other applicable documents, to reflect the changes discussed herein. The conditions of approval have also been modified as necessary and the changes are incorporated into the proposed Ordinance for Second Reading.

Because special land use permits and variances run with the land and are not affected by changes in tenancy or ownership, the applicant does not need to seek new requests for a change in building height to four (4)-stories or reduction in front and side yard setbacks as previously approved by DeKalb County.

Direction	Zoning	Use	Current Land Use
Ν	ORC	Residential	Attached Single- Family Residential
S	ORC	Commercial	Retail
E	O-I	Institutional	Emergency Services- Fire Station
W	O-I	Commercial	Office

ANALYSIS

O-D District Analysis

The nonresidential and mixed-use zoning districts are generally intended to promote consistency with the comprehensive plan and provide opportunities for shopping, employment, entertainment and living. The primary purpose of the Office-Distribution (O-D district), more specifically, is to provide convenient locations for office and distribution establishments. The types of commercial uses permitted by right include: communication services (i.e. telecommunication towers or radio and television broadcasting stations), financial institutions, lodging, office buildings, medical offices/clinics, research and testing services, participant sports and recreation facilities, and warehousing and storage.

Comprehensive Plan Analysis

The Dunwoody Comprehensive Plan is organized primarily by regions, delineated as 'character areas'. The subject parcel is located in the 'Perimeter Center Character Area,' summarized on the attached excerpt from the Comprehensive Plan. The intent of this area is to create a "livable" regional center with first-class office, retail, and high-end restaurants in a pedestrian- and bicycle-oriented environment that serves as a regional example of high quality design standards. The Perimeter Center Character Area is divided into three distinct sub-areas—transitional, high-density, and transit village—in order to guide development and design standards effectively as the commercial center moves towards residential



#L.2.

neighborhoods. Because the subject property is located just outside the boundary of the Perimeter Community Improvement District (PCID), it should demonstrate conformance with the development principles of the transitional sub-area—limiting new construction to low and medium density, encouraging usable open space, and creating buffers between intense uses.

Site Plan Analysis

The site -zoned O-Ic- is currently vacant and comprises approximately 1.019 acres of land. The property is generally flat, but slopes upwards toward the northern property line. Besides the mature trees lining the private drive between the subject parcel and the adjoining office building, there is no landscaping currently in existence.

According to the conceptual site plan revised July 23, 2014, the applicant proposes to construct a four (4)-story, 80,872 square foot self-storage facility. While the third and fourth floors of the building will contain 24,343 square feet of unit space, the first and second floors will contain only 16,093 square feet because an 8,250 square foot parking garage is accessible in the middle of the building. There will be 10 parking spaces located in the parking garage and 3 additional spaces at the architectural front of the building.

The City of Dunwoody's parking regulations do not specify the appropriate off-street parking ratio for self-storage warehouses. As a result, pursuant to Section 27-203(5), the community development director is authorized to establish a minimum off-street parking requirement for the proposed use in accordance with subsection (6)—

"Such ratios may be established on the basis of a similar use/parking determination (as described in subsection (5)), on parking data provided by the applicant or information otherwise available to the community development director. Parking data and studies must include estimates of parking demand based on reliable data collected from comparable uses or on external data from credible research organizations (e.g., Institute of Transportation Engineers (ITE) or American Planning Association [APA]). Comparability will be determined by density, scale, bulk, area, type of activity and location."

Based on research the applicant compiled from surrounding jurisdictions national parking data from the *Self-Storage Almanac*, and the Institute of Transportation Engineers' Trip Generation Manual, 12 to 13 parking spaces is sufficient for the proposed self-storage use on the subject property. Staff will use this information to determine a parking requirement for self-storage or forward the request to the Zoning Board of Appeals for approval.

The facility will be comprised of 536 storage units and a 777 square foot office. The developer has provided the following breakdown (below) of rental unit sizes per floor. Making up the majority of the units are 10'x10' and 10'x15'—to be exact, 31 percent will be 100 square feet and 21 percent will be 150 square feet. The revised layout of the building has eliminated the possibility of 10'x30' units, and 10'x25' units have been limited to a total of 6, or 1 percent. Because the site is not designed to accommodate commercial moving vans (i.e. tractor trailers), staff supports the developer's unit distribution, as it will help control undesirable traffic congestion on the site/entrance driveway.



Dunwoody Self St	orage								SI	inard Architecture, Inc.
SF per Unit		25	50	75	100	150	200	250	300	7/23/2014
Conditioned Stora	de:	20	00	10	100	100	200	200	000	
1st Floor	Gross SF	5x5	5x10	7.5x10	10x10	10x15	10x20	10x25	10x30	Total
Units		2	17	3	21	17	24	3	0	87 Total Units
Total SF	16,093	50	850	225	2,100	2,550	4,800	750	0	11,325 Net Rentable
2nd Floor	Gross SF	5x5	5x10	7.5x10	10x10	10x15	10x20	10x25	10x30	Total
Units		4	13	3	26	19	27	3		95 Total Units
Total SF	16,093	100	650	225	2,600	2,850	5,400	750	0	12,575 Net Rentable
3rd Floor	Gross SF	5x5	5x10	7.5x10	10x10	10x15	10x20	10x25	10x30	Total
Units		6	17	45	59	37	13	0	0	177 Total Units
Total SF	24,343	150	850	3,375	5,900	5,550	2,600	0	0	18,425 Net Rentable
4th Floor	Gross SF	5x5		7.5x10	10x10	10x15	10x20		10x30	Total
Units		6	17	45	59	37	13	0	0	177 Total Units
Total SF	24,343	150	850	3,375	5,900	5,550	2,600	0	0	18,425 Net Rentable
Total	Gross SF	5x5					10x20			Total
		18	64	96	165	110	77	6	0	536 Total Units
Total SF	80,872	450	3,200				15,400	1,500	0	60,750 Net Rentable
% Units		3%	12%	18%	31%	21%	14%	1%	0%	100%
										113 Ave SF/Unit
										75% Efficiency
Office SF	777 SF									
Parking area on 1st	and 2nd floors	are not	include	ed in the	SF					

Note: Unit sizes indicated are nominal, and are subject to variation.

The conceptual landscape plan revised July 23, 2014 shows that the applicant proposes to keep four of the existing street trees along the private drive—having to remove the others for the impending curb-cut. While landscaping has been proposed throughout the site, in order to alleviate any negative impacts associated with the proposed use and the adjoining condominium complex, the applicant proposes to plant a landscape buffer along the rear property line—containing 10 to 12-foot Cryptomeria and a mix of other plants and shrubs. Along the Crown Pointe Parkway street frontage, the landscape plan also suggests installing street furniture at the back side of the sidewalk, and a pedestrian light pole and "Share the Road" sign to help increase public safety. Rather than comply with the PCID streetscaping standards, the developer intends to maintain the existing sidewalk so as to be consistent with the surrounding area and not install street trees due to existing utilities and grade changes. The developer will, however, plant trees and shrubs and install furniture on the back side of the sidewalk, along the property line.

Lastly, the exterior elevations dated July 18, 2014 suggest the use of high quality building materials-showing brick veneer, colored CMU split-face block, and colored metal panelssimilar to that of Perimeter Place Shopping Center located to the south.

Conditions of the Zoning Ordinance

Chapter 27, §27-335 identifies the following standards and factors are found to be relevant to the exercise of the city's zoning powers and shall govern the review of all proposed amendments to the official zoning map by the planning department, Boards, Commissions, and Councils. These criteria are enumerated and analyzed as follows:

1. Whether the zoning proposal is in conformity with the policy and intent of the comprehensive plan;

The Comprehensive Plan is a living document that is created from public input and sentiment; it lays out the community's vision for how to grow and develop today and in the future. The Dunwoody Comprehensive Plan is organized primarily by regions, delineated as 'character areas.' While the subject parcel is located in the 'Perimeter Center Character Area,' which envisions a "livable" regional center that is a walkable, high-end, mixed-use environment, the property is, more specifically, in the transitional sub-area.



#L.2.

Therefore, the appropriate use should be low to medium density so as to establish a buffer between intense, high-density uses and single-family communities.

Unless accompanied by exceptional buffering and/or usable open space provisions, the City of Dunwoody considers density in the transitional area to be no greater than 4-8 units to the acre and commercial to be very low intensity (under 20,000 square feet). This is not consistent with the applicant's request, however, which is proposing a 4-story, 80,872 square foot (gross) self-storage facility on 1.019 acres. That being established, industry standards for parking at self-storage properties allude to sporadic customer use, which makes the facility a less intense use than other commercial/retail possibilities.

- 2. Whether the zoning proposal will permit a use that is suitable in view of the use and development of adjacent and nearby properties; The proposed use has the ability to provide services to not only the tenants of nearby multi-family residential complexes but also restaurant and retail owners in the Perimeter Place Shopping Center, local office buildings, and the neighboring fire station.
- Whether the property to be affected by the zoning proposal has a reasonable economic use as currently zoned;
 Even though the 1.019 acre lot is currently vacant, the property does have some economic use as currently zoned due to the existing entitlement for a 6-story hotel.
- 4. Whether the zoning proposal will adversely affect the existing use or usability of adjacent or nearby property;

It is not anticipated that the proposal will have an adverse effect on the adjacent or nearby properties. As suggested at the Community Council meeting in April, the facility's leasing office will be open during typical business hours, from 9:30 a.m. to 6:00 p.m., Monday through Friday; however, the majority of operations will take place after hours, as the facility will be open to tenants from 6:00 a.m. to 10:00 or 11:00 p.m., and on Saturdays. The neighboring property most affected by the proposed change in use is the condominium complex to the north, whose clubhouse and swimming pool exist along the rear property line. To help mitigate any noise or other impacts, the applicant proposes to plant a landscaping buffer with approximately ten 10 to 12-foot tall Cryptomeria and a mix of other plants and bushes.

5. Whether there are other existing or changing conditions affecting the use and development of the property that provide supporting grounds for either approval or disapproval of the zoning proposal;

The conditions of the PCID transitional sub-area call for new construction to be low and medium density so as to create buffers between intense uses.

The request is consistent with this goal. Additionally, the character and quality of the proposed development is better aligned with the recommendations of the Comprehensive Plan than the previous entitlement—the proposal offers a shorter building height, high-quality materials, and less vehicular trips from impending customers.

#L.2.

6. Whether the zoning proposal will adversely affect historic buildings, sites, districts, or archaeological resources; and

Staff cannot identify nor is aware of any such historic buildings, sites, districts, or archaeological resources in the area.

7. Whether the zoning proposal will result in a use that will or could cause an excessive or burdensome use of existing streets, transportation facilities, utilities, or schools. *The existing street and utility infrastructure is expected to be adequate to service the proposed self-storage facility while continuing to serve the continued uses around the site. Additionally, there will be no school-aged children generated as a consequence of this development.*

RECOMMENDATION

Community Council

At their regular April meeting, the Community Council heard the applicant's request to rezone the property from O-Ic to O-D for a self-storage facility. After much discussion with the applicant related to the proposed use of the subject property, a motion was made to recommend approval of the request. The motion was voted and passed (4 - 0). Tony Delmichi abstained.

Planning Commission

On May 13, 2014, the Planning Commission reviewed the item and made a motion to recommend approval of the rezoning request with proposed conditions from the applicant. The motion passed 4 - 3 votes. Bob Dallas, Bill Grossman, and Paul Player were the dissenting votes.

Staff Recommendation

Based on the above analysis and findings, staff has determined that the requested amendments to the official zoning map meet the requirements of Chapter 27, §27-335. Therefore, staff recommends the application be **approved** and the rezoning of this property shall consist of the following Exhibits:

- Exhibit A: Includes plan sheets C001, Conceptual Site Plan, and L001, Conceptual Landscape Plan produced by Wolverton & Associates, last revised on July 23, 2014.
- Exhibit B: Includes plan sheets A1.1, Building Elevations (including color renderings), and A1.2 and A1.3 Floor Plan produced by Stinard Architecture Inc., dated July 18, 2014 and April 16, 2014 respectively.

Development of the site shall be substantially consistent with the above Exhibits, Zoning Ordinance, and the following conditions:

- 1. Developer shall develop the ± 1.019 acre undeveloped portion of the Subject Property substantially as depicted in the above Exhibits, copies of which are attached hereto and incorporated herein by reference.
- 2. Subject to review and approval by the Community Development Director, Developer shall landscape the undeveloped portion of the Subject Property in general compliance with the conceptual landscape plans submitted with this



41 Perimeter Center East, Suite 250 Dunwoody, Georgia 30346 **P** (678) 382-6700 **F** (678) 382-6701

dunwoodyga.gov

zoning request, a copy of which is attached hereto and incorporated herein by reference, and the Zoning Ordinance. The final Landscape Plan shall comply with the Perimeter Community Improvement District standards for landscaping along the property frontage, except that the existing sidewalk is to remain in place and kept at its current width, with new trees planted behind the existing sidewalk, due to existing site limitations.

- 3. A minimum of four (4) of the existing seven (7) oak trees along the private entrance driveway shall be preserved and protected during construction. Any such tree that is significantly damaged, destroyed, or dies as a result of construction shall be replaced with a minimum four (4) inch caliper tree of a similar species. The remaining existing oak trees approved for removal shall be replaced with a minimum of three (3) trees, each a minimum three (3) inch caliper in size and be of oak or other species.
- 4. The hours of operation for the personal storage facility for customer access shall be from 7:00 a.m. to 11:00 p.m., except where specifically applied for and approved by the storage operator, for business customers only.
- 5. The total gross floor area (GFA) of the development for the \pm 1.019 acre undeveloped portion of the Subject Property shall not exceed 82,000 square feet of enclosed building space and shall be limited to use as a self-storage warehouse use and accessory office use, as further described in the Rezoning Application and site plan attached hereto and incorporated herein by reference. Further, the height of the development shall be limited to four stories.
- 6. Developer shall follow the 2007 Perimeter CID Public Standards for "Avenues" for all signs and lighting it installs in the public right-of-way.
- 7. Developer will provide street furniture to include one bench and one trash and recycling receptacle along its property frontage along Crown Pointe Parkway per PCID standards, to be maintained and emptied by the property owner and be located behind the existing sidewalk instead of in the PCID's designated "furniture zone", due to existing site limitations.
- 8. During construction of the \pm 1.019 acre undeveloped portion of the Subject Property, portions of the \pm 1.019 acre undeveloped area on the Subject Property that are not being developed or used for staging areas will be landscaped and maintained in an aesthetically pleasing manner.
- 9. Neon, gas, flashing, animated, sound emitting or rotating signs are prohibited. A majority of outdoor lighting shall be contained in adjustable wall pack fixtures mounted on the building and angled downward, shielded from the adjacent residential and fire station properties.
- 10. Developer will plant and landscape a staggered row of ten (10), 10-12 foot evergreen trees for screening purposes at the rear, northern boundary of the undeveloped portion of the Subject Property, using some combination of the following: Cryptomeria, Nellie R. Stevens (Holly), and Magnolia, and in compliance with the City of Dunwoody's Zoning and Land Development Ordinances, whichever is more stringent. It is understood that, for the building proposed, the architectural style of the building, quality of construction, and general feel of the development shall be substantially similar to the renderings submitted with this Rezoning Application and attached hereto and incorporated herein. The facades of the building shall reflect a mixture of materials, which may include brick, natural stone, cast stone, stucco, precast, limestone stucco, ETFS, EIFS, CMU split-face block, and/or pre-fabricated metal or cementitious panels, consistent with the materials board submitted with this rezoning application.

#L.2.

- 11. The exterior color palette of the structure(s) on the Subject Property will be limited to natural and earth tones in substantial compliance with the elevations submitted with this Rezoning Application.
- 12. The refuse and/or trash facility will be located in an enclosed structure made of brick, stone, block, or a mix of approved external materials used on the principal building, outside of the street side setback. Appropriate landscaping shall be provided to screen the enclosure from the adjacent driveways.
- 13. Parking shall comply with applicable ordinances, subject to approval by the Zoning Board of Appeals, an administrative variance, or approval for a reduced and/or specified number of parking spaces.
- 14. No parking shall be permitted on the private driveway on the adjacent property and "No Parking" signs shall be installed where reasonably appropriate.
- 15. Tractor trailer and 18-wheeler type moving vans shall not be permitted on site and Developer shall post a sign notifying entrants of the same. Occupant employees shall notify customers that tractor trailer trucks are prohibited prior to leasing.

Attachments

- Rezoning Ordinance
- Exhibit A & B
- Proposed Zoning Map for Adoption
- Location Map, Zoning Districts Map, Future Land Use Map
- Comprehensive Plan excerpt
- Application packet
- DeKalb County Minutes and Site Plan
- Planning Commission Meeting Minutes
- Community Council Meeting Minutes

AN ORDINANCE TO AMEND THE CITY OF DUNWOODY ZONING CLASSIFICATION AND MAP FOR ZONING CONDITIONS OF LAND LOT 349, District 18 IN CONSIDERATION OF ZONING CASE RZ-14-061 (1274 Crown Pointe Parkway)

- **WHEREAS:** NitNeil Partners, LLC seeks permission to rezone and change zoning conditions located on the Northern side of Perimeter Center West, along Crown Point Parkway, west of its intersection with Olde Perimeter Way; and
- WHEREAS: the Property, consisting of 1.019 acres of land, is currently zoned Office-Institution-conditional (O-Ic), conditioned to a six (6) story, 120-room hotel and a 2-level parking deck and the applicant seeks permission to amend the site plan to rezone the Property to Office-Distribution (O-D) to allow for the construction of a 4-story self-storage facility, with a maximum of 80,872 square feet of gross floor area; and
- **WHEREAS,** the Property is currently a vacant lot and the character and quality of the proposed development is better aligned with the recommendations of the Comprehensive Plan than the existing hotel entitlement, both in the reduction of the building height and proposed use of higher quality materials and less potential daily traffic; and
- **WHEREAS:** Notice to the public regarding said rezoning and modification to conditions of zoning has been duly published in The Dunwoody Crier, the Official News Organ of the City of Dunwoody; and
- **WHEREAS:** A public hearing was held by the Mayor and City Council of the City of Dunwoody as required by the Zoning Procedures Act.

NOW THEREFORE, The Mayor and City Council of the City of Dunwoody hereby **ORDAINES AND APPROVES** the rezoning of this said property from Office-Institutionalconditional (O-Ic) to Office-Distribution (O-D) district. The rezoning of this property shall consist of the following Exhibits.

- Exhibit A: Includes plan sheets C001, Conceptual Site Plan, and L001, Conceptual Landscape Plan produced by Wolverton & Associates, last revised on July 23, 2014.
- Exhibit B: Includes plan sheets A1.1, Building Elevations (including color renderings), and A1.2 and A1.3 Floor Plan produced by Stinard Architecture Inc., dated July 18, 2014 and April 16, 2014 respectively.

Development of the site shall be substantially consistent with the above Exhibits, Zoning Ordinance, and the following conditions:

- 1. Developer shall develop the \pm 1.019 acre undeveloped portion of the Subject Property substantially as depicted in the above Exhibits, copies of which are attached hereto and incorporated herein by reference.
- 2. Subject to review and approval by the Community Development Director, Developer shall landscape the undeveloped portion of the Subject Property in

STATE OF GEORGIA CITY OF DUNWOODY

ORDINANCE 2014-XX-XX

general compliance with the conceptual landscape plans submitted with this zoning request, a copy of which is attached hereto and incorporated herein by reference, and the Zoning Ordinance. The final Landscape Plan shall comply with the Perimeter Community Improvement District standards for landscaping along the property frontage, except that the existing sidewalk is to remain in place and kept at its current width, with new trees planted behind the existing sidewalk, due to existing site limitations.

- 3. A minimum of four (4) of the existing seven (7) oak trees along the private entrance driveway shall be preserved and protected during construction. Any such tree that is significantly damaged, destroyed, or dies as a result of construction shall be replaced with a minimum four (4) inch caliper tree of a similar species. The remaining existing oak trees approved for removal shall be replaced with a minimum of three (3) trees, each a minimum three (3) inch caliper in size and be of oak or other species.
- 4. The hours of operation for the personal storage facility for customer access shall be from 7:00 a.m. to 11:00 p.m., except where specifically applied for and approved by the storage operator, for business customers only.
- 5. The total gross floor area (GFA) of the development for the \pm 1.019 acre undeveloped portion of the Subject Property shall not exceed 82,000 square feet of enclosed building space and shall be limited to use as a self-storage warehouse use and accessory office use, as further described in the Rezoning Application and site plan attached hereto and incorporated herein by reference. Further, the height of the development shall be limited to four stories.
- 6. Developer shall follow the 2007 Perimeter CID Public Standards for "Avenues" for all signs and lighting it installs in the public right-of-way.
- 7. Developer will provide street furniture to include one bench and one trash and recycling receptacle along its property frontage along Crown Pointe Parkway per PCID standards, to be maintained and emptied by the property owner and be located behind the existing sidewalk instead of in the PCID's designated "furniture zone", due to existing site limitations.
- 8. During construction of the \pm 1.019 acre undeveloped portion of the Subject Property, portions of the \pm 1.019 acre undeveloped area on the Subject Property that are not being developed or used for staging areas will be landscaped and maintained in an aesthetically pleasing manner.
- 9. Neon, gas, flashing, animated, sound emitting or rotating signs are prohibited. A majority of outdoor lighting shall be contained in adjustable wall pack fixtures mounted on the building and angled downward, shielded from the adjacent residential and fire station properties.
- 10. Developer will plant and landscape a staggered row of ten (10), 10-12 foot evergreen trees for screening purposes at the rear, northern boundary of the undeveloped portion of the Subject Property, using some combination of the following: Cryptomeria, Nellie R. Stevens (Holly), and Magnolia, and in compliance with the City of Dunwoody's Zoning and Land Development Ordinances, whichever is more stringent. It is understood that, for the

ORDINANCE 2014-XX-XX

building proposed, the architectural style of the building, quality of construction, and general feel of the development shall be substantially similar to the renderings submitted with this Rezoning Application and attached hereto and incorporated herein. The facades of the building shall reflect a mixture of materials, which may include brick, natural stone, cast stone, stucco, precast, limestone stucco, ETFS, EIFS, CMU split-face block, and/or pre-fabricated metal or cementitious panels, consistent with the materials board submitted with this rezoning application.

- 11. The exterior color palette of the structure(s) on the Subject Property will be limited to natural and earth tones in substantial compliance with the elevations submitted with this Rezoning Application.
- 12. The refuse and/or trash facility will be located in an enclosed structure made of brick, stone, block, or a mix of approved external materials used on the principal building, outside of the street side setback. Appropriate landscaping shall be provided to screen the enclosure from the adjacent driveways.
- 13. Parking shall comply with applicable ordinances, subject to approval by the Zoning Board of Appeals, an administrative variance, or approval for a reduced and/or specified number of parking spaces.
- 14. No parking shall be permitted on the private driveway on the adjacent property and "No Parking" signs shall be installed where reasonably appropriate.
- 15. Tractor trailer and 18-wheeler type moving vans shall not be permitted on site and Developer shall post a sign notifying entrants of the same. Occupant employees shall notify customers that tractor trailer trucks are prohibited prior to leasing.

The City of Dunwoody Zoning Map shall be changed to reflect said rezoning.

SO ORDAINED AND EFFECTIVE, this the <u>day of</u>, 2014.

Approved by:

Approved as to Form and Content

Michael G. Davis, Mayor

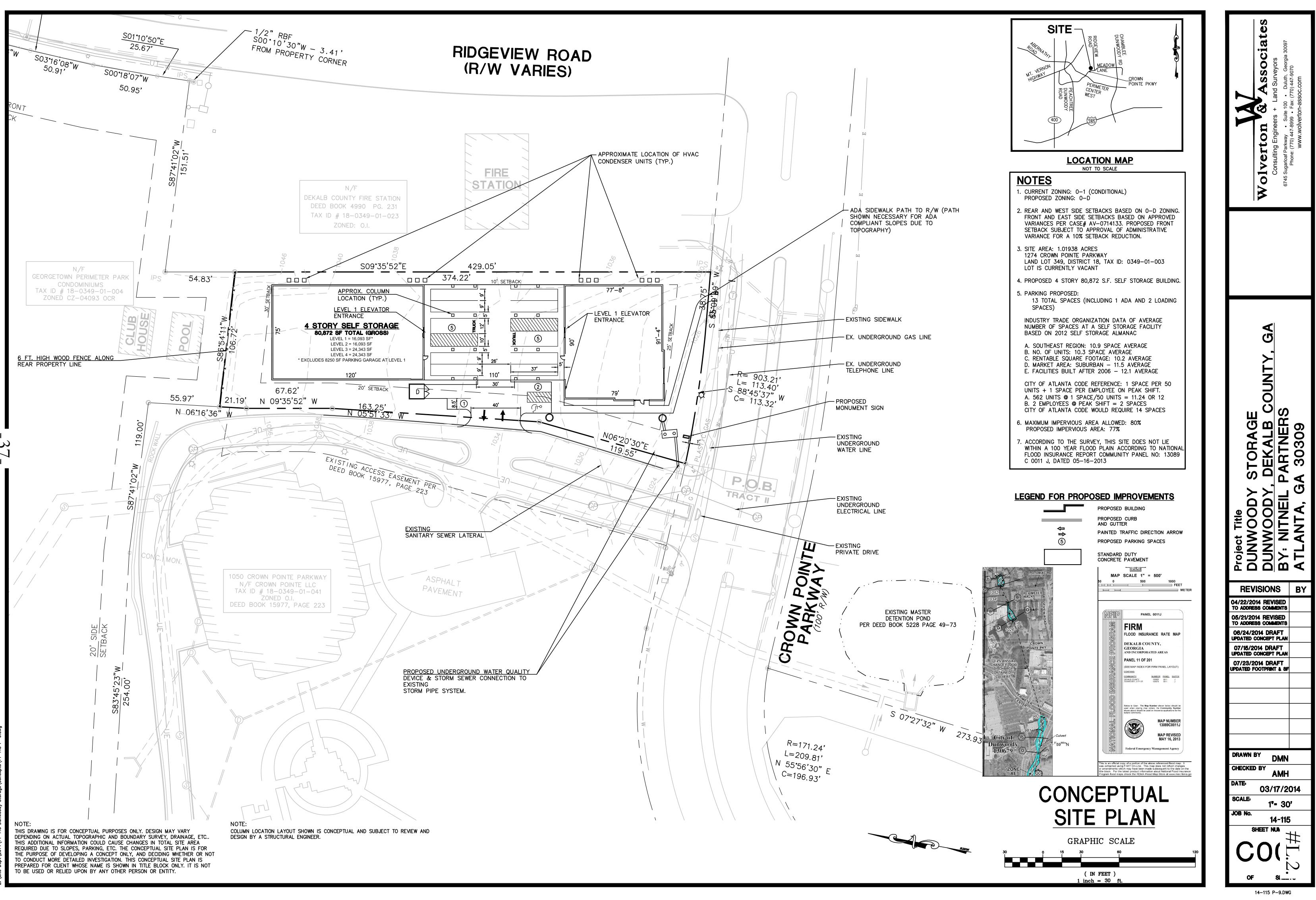
City Attorney

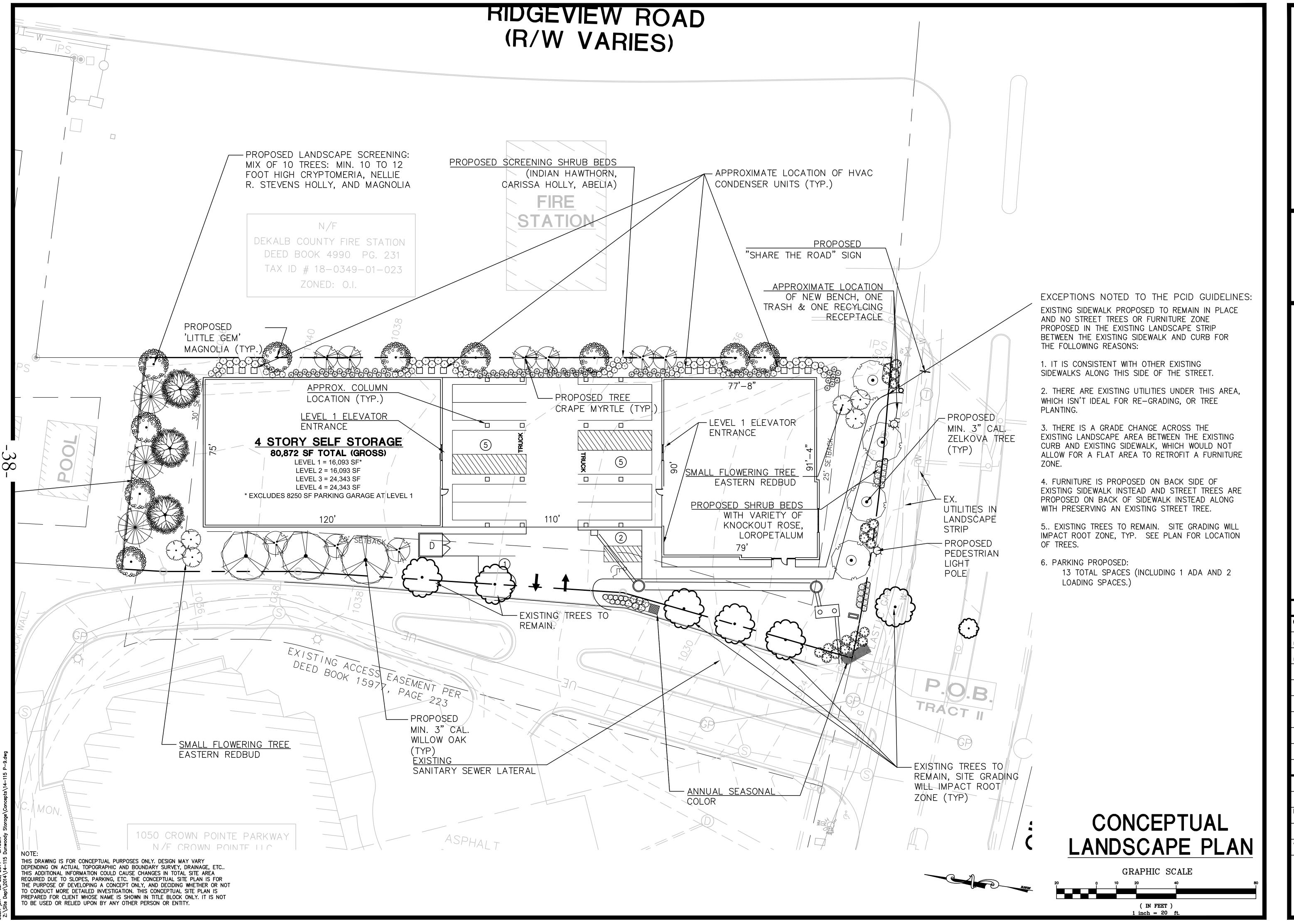
Attest:

Sharon Lowery, City Clerk

SEAL

#L.2.





SER jeff - Jul 23, 2014 - 8:10am 2:\Site Dept\2014\14-115 Dunwoody St

Wolverton Magendates Wolverton Secarates Consulting Engineers + Land Surveyors Bluth, (* 770) 447-8999 • Fax: (770) 447-800 Fax: (770) 447-8999 • Fax: (770) 447-800 Control Www.wolverton-assoc.com Control
Project Title Project Title Project Title DUNWOODY STORAGE BY: NITNEIL DATLANTA, GA 30309 06/57/5014 DEVELT 06/57/5014 DEVELT
DRAWN BY DRAWN BY CHECKED BY AMH DATE: 03/17/2014
SCALE: 1"= 20' JOB No. 14-115 SHEET NUMBER LOO1 OF SHEETS



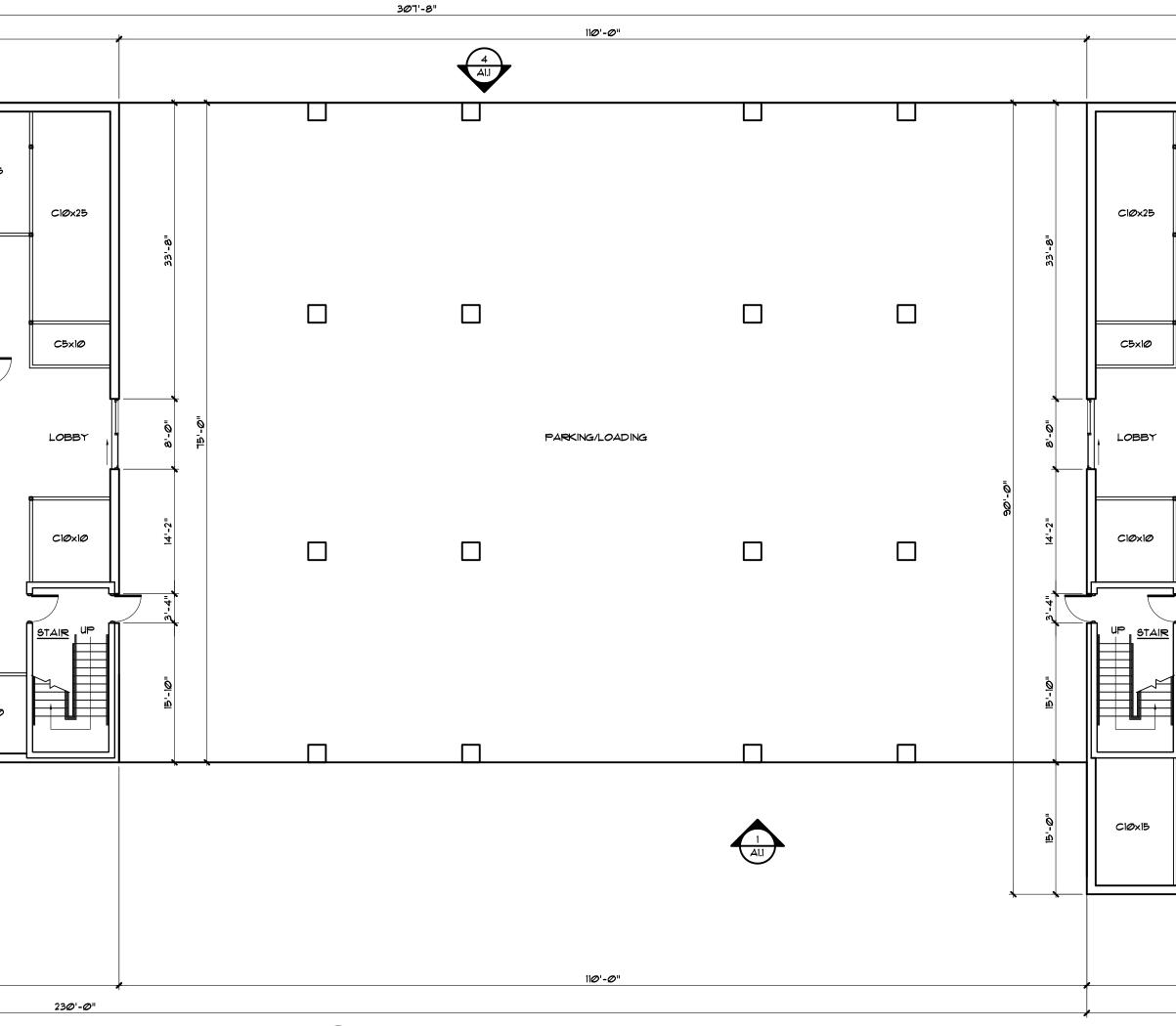
Г								
		المتحالية		اجتر أوجر أرجد				
	-							
	1							
	40-							



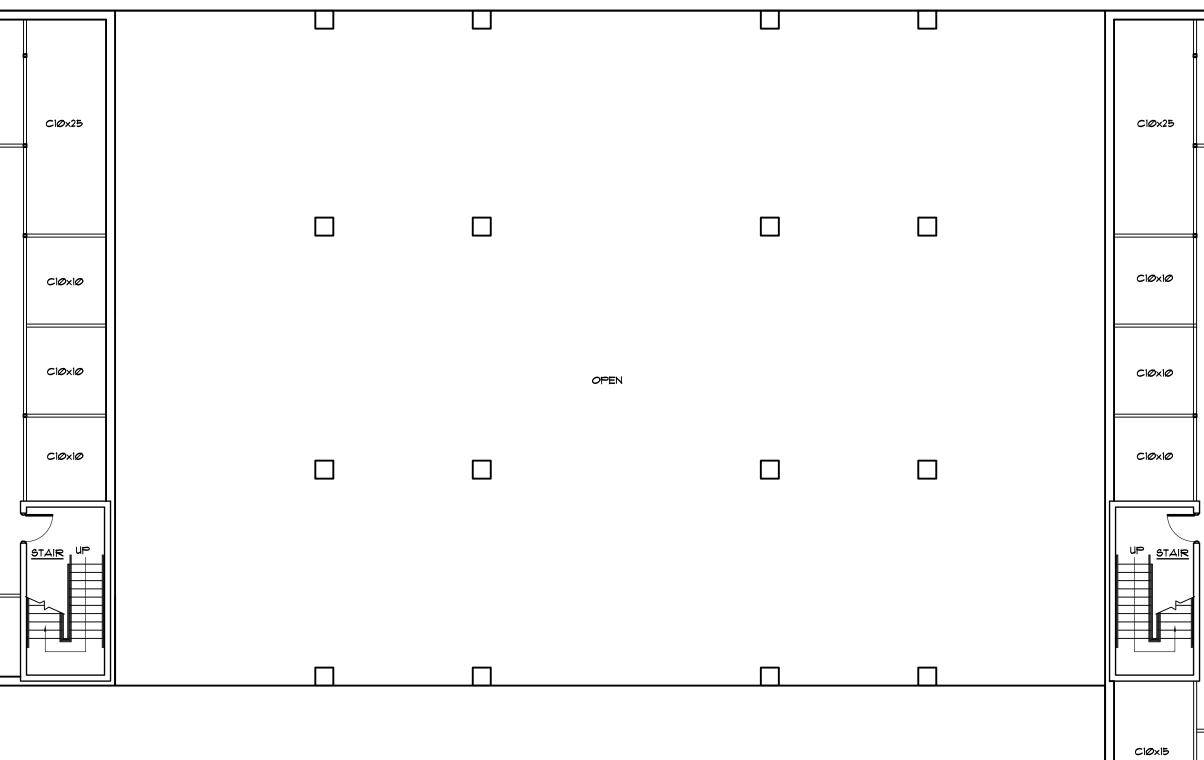


	7	·					120	"-Ø"				
		C1Øx2Ø	CIØXI5	ClØxI5	ClØxI5	CIØXI5						
		CIØXIØ	• C5×1Ø	Ciøxiø	Cløxlø	Ciøxiø	Ciøxiø	CIØXIØ	CIØXIØ	Ciøxiø	C5×1Ø	MECH
- 10 - 10 - 10 - 10 - 10 - 10 - 10 - 10		ClØx2Ø	с5×10 с5×10	C10x20	C10x20	C1Øx2Ø	ClØx2Ø	C10x20	C10x20	ClØx2Ø		
					u		u				1	1
		C1Ø×25	с юх20	C10×20	C10×20	C10×20	C10x20	C10×20	C10×20	CiØx2Ø	CiØx2Ø	C5x1Ø
												ClØxlØ
	▶											
	,	e					12Ø	'-Ø"				

C10×20	Ch	ØxI5	CIØxIB	CIØxIB	CIØXI5	CIØXIB	CIØxIB	CIØXIB	CIØXIB	ClØxI5	CIØXI5
											•
CIØXIØ	8	C5x1Ø	CIØXIØ	CIØXIØ	CIØXIØ	Cløxlø	Cløxlø	ClØxlØ	ClØxlØ	CIØXI5	МЕСН
ClØx2Ø		C5×1Ø C5×1Ø	ClØx2Ø	ClØx2Ø	ClØx2Ø	C1Øx2Ø	C1Øx2Ø	C1Øx2Ø	ClØx2Ø	C5×1Ø	С5х5 / 2 С5х5
CIØx25	CIE	⊅×2 <i>0</i>	ClØx2Ø	ClØx2Ø	C5×1Ø						
											ClØxlØ



I FIRST FLOOR PLAN SCALE: 1/8"=1'-0" APPROX 81,084 9F

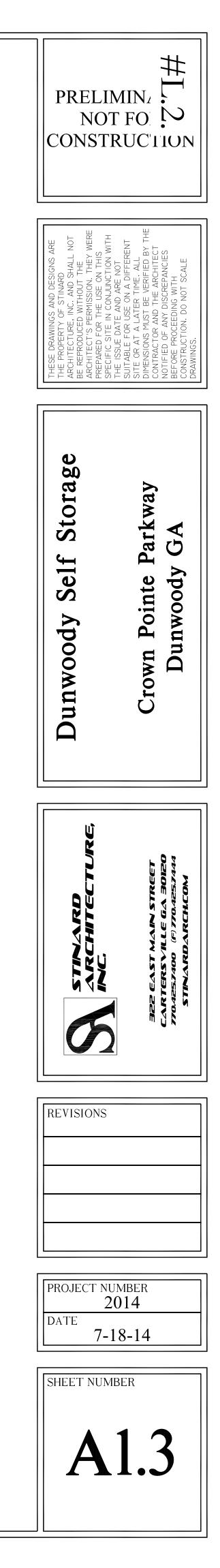


		-ידד	3"				¥¥	PRELIM	FOR
CIØXI5	CIØXI5	CIØXI5	CiØxi5	CIØXI5	CIØx15	С10х20			UCTION
		CIØ×1Ø		CiØxiØ	C5×10	с СТ.5хіФ с СТ.5хіФ	51'-4"	THESE DRAWINGS AND DESIGNS ARE THE PROPERTY OF STINARD ARCHITECTURE, INC. AND SHALL NOT BE REPRODUCED WITHOUT THE ARCHITECT'S PERMISSION. THEY WERE PREPARED FOR THE USE ON THIS SPECIFIC SITE IN CONJUNCTION WITH THE ISSUE DATE AND ARE NOT	
	C5xlØ	ClØx2Ø	ClØx2Ø	С Øx2Ø	C5xiØ	• C7.5x10			
	с іøх2ø	■ C1Ø×2Ø	СБхІФ	Ci@xi@		C1@×1@	12'-@" 40'-@"	Self Storage	Crown Pointe Parkway Dunwoody GA
CIØXIØ	CIØXIØ	CIØXIØ	CIØXIØ		B	8		Junwoody 2	own Pointe Dunwoody
39	°-∅"	() 7 7 7 7 7 7 7 7 9	.⊘"	40	12'-0"	2' <i>-∅</i> "		Dun	Cr
CIØXI5 MECH	ClØxI5	СІØхІБ	ClØx15	ClØxIB	CIØXI5	C10×20		STINARD ARCHITECTURG, INC.	322 EAST MAIN STREET CARTERSVILLE GA 30120 770.425.7400 (F) 770.425.7444 STINARDARCH.COM
C5x5	СіØхіБ _Е∨ 2 _С5хіØ	ClØx1Ø	C10×10	C10×10 C10×20		СТ.5×10 СТ.5×10		REVISIONS	
C5×1Ø C5×1Ø	C1Øx2Ø	ClØx2Ø	ClØx2Ø	ClØx2Ø	C5×10 C5×10	Ciexie			14 3-14
ClØxlØ	ClØxlØ	ClØxlØ	CIØXIØ	CIØxIØ	Ci@xi@	C1Ø×2Ø		SHEET NUMB	

CIØXI5	CIØXIØ	CIØXIØ	ClØxlØ	ClØxlØ	CiØxiØ	ClØxlØ	ClØxlØ	CIØxIØ	CIØXIØ	CiØxiØ	ClØxlØ	ClØxlØ	ClØxlØ	ClØxlØ	ClØxlØ	CIØxIØ	CIØXIØ	ClØxlØ	ClØxlØ	CIØxIØ	CIØXIØ	ClØxlØ	CIØXIØ	CIØXIØ	ClØxlØ	ClØxlØ	CIØxIØ	ClØxlØ	ClØxlØ	CIØx2Ø
CIØXIB	МЕСН С5х1Ø	CIØx15	CIØXIB	ClØx15	ClØx15	ClØxI5	CIØxIB	ClØxI5	ClØxlB	C5×1Ø	C7.5x1Ø C7.5x1Ø	С7.5×10 С7.5×10	СП.5х10 СП.5х10	CT.5xIØ CT.5xIØ	C7.5x1Ø C7.5x1Ø	C1.5x1Ø C1.5x1Ø	C7.5x10 C7.5x10	C7.5×10 C7.5×10	C7.5x1Ø C7.5x1Ø	C7.5×1Ø C7.5×1Ø	C7.5×10 C7.5×10	С7.5×10 С7.5×10	С7.5×10 С7.5×10	С5х1Ø С5х5	ClØxlØ	CIØxI5	ClØxI5	CIØx15	C5x1Ø	C1.5x1Ø
CIØXI5	C5x1Ø	ClØxlØ	CIØxIØ	CIØXIØ	ClØxlØ	ClØxlØ	ClØxlØ	ClØxlØ	C5×IØ	C5x5	CIØXI5	C1Ø×15	CIØXI5	CIØXI5	CIØx15	CIØXI5	CIØx15	CIØxI5	CIØxI5	CIØxI5	CIØxI5	CIØXI5	CIØXI5			CIØXI5	CIØXI5	CIØxI5	С5х10 С5х10	C7.5×1Ø
CIØXI5	C5x5 C5x1Ø	CT.5x1Ø	C7.5x10 C7.5x10	C7.5x10 C7.5x10	CT.5×10 CT.5×10	C7.5×10 C7.5×10	C7.5x1Ø C7.5x1Ø	C7.5×10 C7.5×10	СПБхЮ	C5x5 C5x1Ø														 с5×іø	CIØxIØ	CIØXIØ	CIØXIØ	CIØxIØ	С5х10	C7.5x1Ø
ClØxlB	CIØXIØ	CIØXIØ	CIØXIØ	CIØXIØ	CIØXIØ	CIØXIØ	CIØXIØ	CIØXIØ		C5x1Ø C5x1Ø		C1Øx2Ø	ClØx2Ø	C10x20	C1Ø×2Ø	С10/х20	C1Øx2Ø	C10x20	C1Øx2Ø	C10x20	C1Ø×2Ø	C\Øx2Ø		C5×1Ø	ClØxI5	CIØXI5	CIØx15	CIØxI5	C5x1Ø	CIØXIØ
																							CIØXI5	C5x5	CIØXIØ	CIØXIØ	CIØXIØ	CIØXIØ	C5x5 ClØxlØ	C1Øx2Ø

1 THIRD AND FOURTH FLOOR PLAN SCALE: 1/8"=1'-0"

5

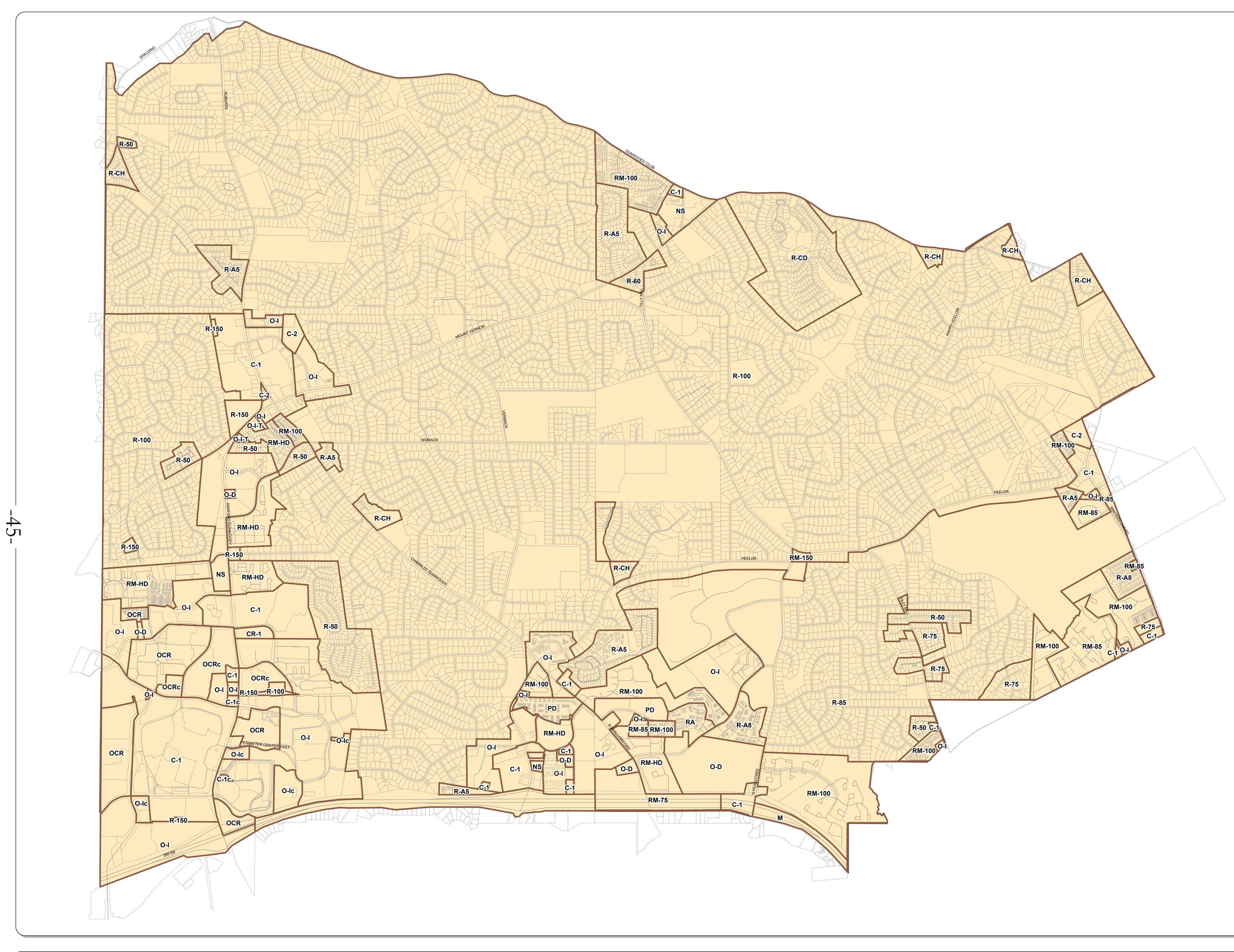


Dunwoody Self S	Storage								St	tinard Architecture, Inc. 7/23/2014
SF per Unit		25	50	75	100	150	200	250	300	1/23/2014
Conditioned Stor	rage:									
1st Floor	Gross SF	5x5	5x10	7.5x10	10x10	10x15	10x20	10x25	10x30	Total
Units		2	17	3	21	17	24	3	0	87 Total Units
Total SF	16,093	50	850	225	2,100	2,550	4,800	750	0	11,325 Net Rentable
2nd Floor	Gross SF	5x5	5x10	7.5x10	10x10	10x15	10x20	10x25	10x30	Total
Units		4	13	3	26	19	27	3		95 Total Units
Total SF	16,093	100	650	225	2,600	2,850	5,400	750	0	12,575 Net Rentable
3rd Floor	Gross SF	5x5	5x10	7.5x10	10x10	10x15	10x20	10x25	10x30	Total
Units		6	17	45	59	37	13	0	0	177 Total Units
Total SF	24,343	150	850	3,375	5,900	5,550	2,600	0	0	18,425 Net Rentable
4th Floor	Gross SF	5x5	5x10	7.5x10	10x10	10x15	10x20	10x25	10x30	Total
Units		6	17	45	59	37	13	0	0	177 Total Units
Total SF	24,343	150	850	3,375	5,900	5,550	2,600	0	0	18,425 Net Rentable
Total	Gross SF	5x5	5x10	7.5x10	10x10	10x15	10x20	10x25	10x30	Total
		18	64	96	165	110	77	6	0	536 Total Units
Total SF	80,872	450	3,200	7,200	16,500	16,500	15,400	1,500	0	60,750 Net Rentable
% Units		3%	12%	18%	31%	21%	14%	1%	0%	100%
										113 Ave SF/Unit

75% Efficiency

Office SF 777 SF

Parking area on 1st and 2nd floors are not included in the SF Note: Unit sizes indicated are nominal, and are subject to variation.



Legal Notifications: 1. This map is the property of the City of Dunwoody, Georgia. The use of this map is granted solely upon the condition that the map will not be sold, copied, or printed for resale without the express written permission of the City. This map is a proprietary product of the City of Dunwoody. In no event will the City and/or it's GIS/Mapping Consultants be liable for damages arising from the use of or inability to use this map. 2. This map is a graphical representation of the data obtained from a variety of sources such as aerial photography, recorded deeds, plats, engineering drawings and other publc records or data. The City of Dunwoody does not warrant the accuracy or currency of the map provided and does not guarantee the suitability of the map for any purpose, expressed or implied. 3. ALL DATA IS PROVIDED AS IS, WITH ALL FAULTS, WITHOUT WARRANTY OF ANY KIND, EITHER EXPRESSED OR IMPLIED, INCLUDING, BUT NOT LIMITED TO, THE IMPLIED WARRANTIES OR MERCHANTABILITY OR FITNESS FOR A PARTICULAR

PURPOSE.

4. This map is not intended to depict boundary line discrepancies, lines of possession, or any other matters that a true and accurate land survey of the premises would disclose. 5. County, municipal, land lot and easement boundaries are approximate. It is the responsibility of the map user to verify boundaries with the appropriate governmental office. Production Notes: 1. This map was compiled from records that have been filed with DeKalb County and/or the


City by various parties. Neither the City nor it's GIS/Mapping consultants prepared said records or make any representations or assume any responsibilities for the accuracy of the information contained in this map. 2. The compilation methods employed during the production of this map include, but are not limited to, the following cadastral mapping processes: plat and/or deed research, coordinate geometry, traditional and GPS field surveys and orthophoto rectification.

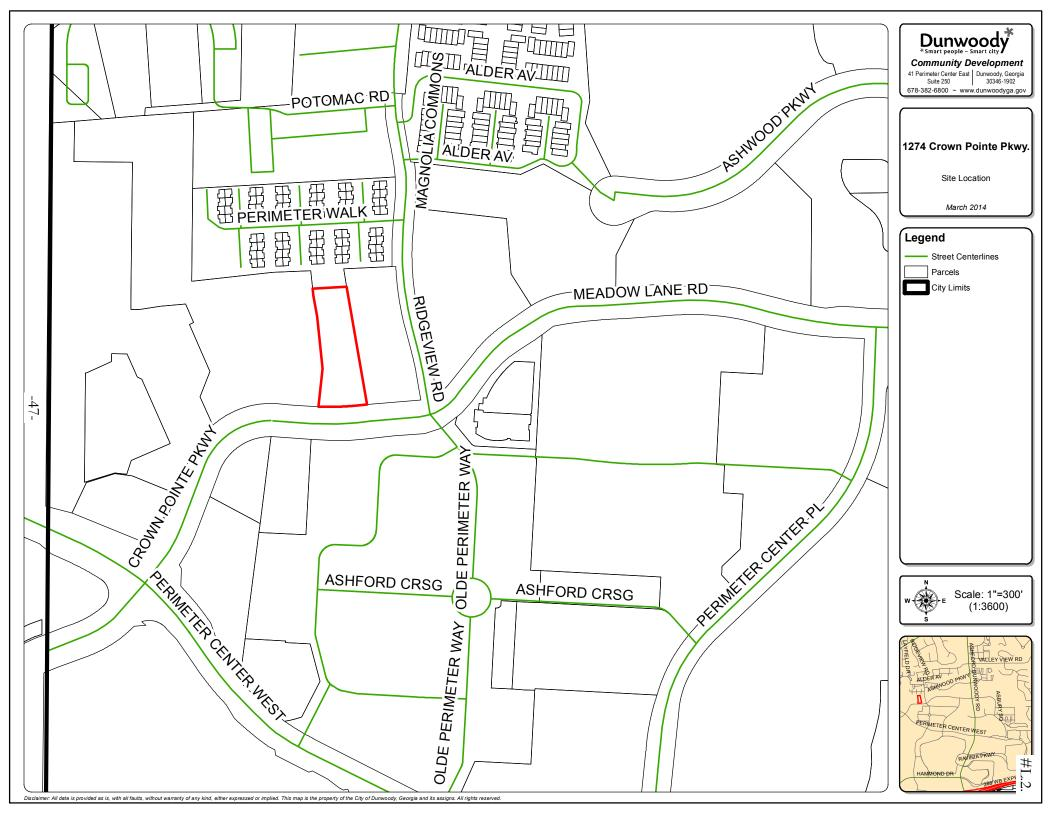
unprocessed imagery contains in the measured brightness of restoration algorithms are app degradations that result from t potential distortions and/or deg exact interpretation of the map Map Reference System Notes: 1. Horizontal coordinates are r System relative to the North Am 2. Vertical coodinates are refer (NAVD88).

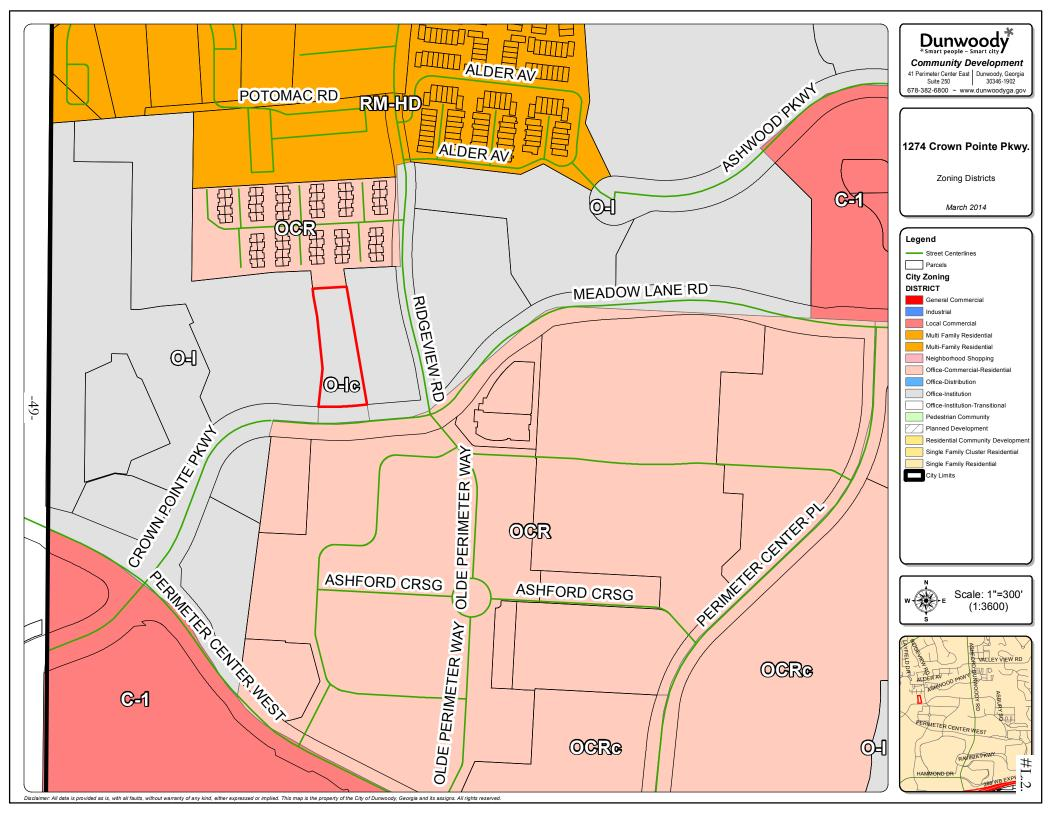
Aerial Imagery Notes:

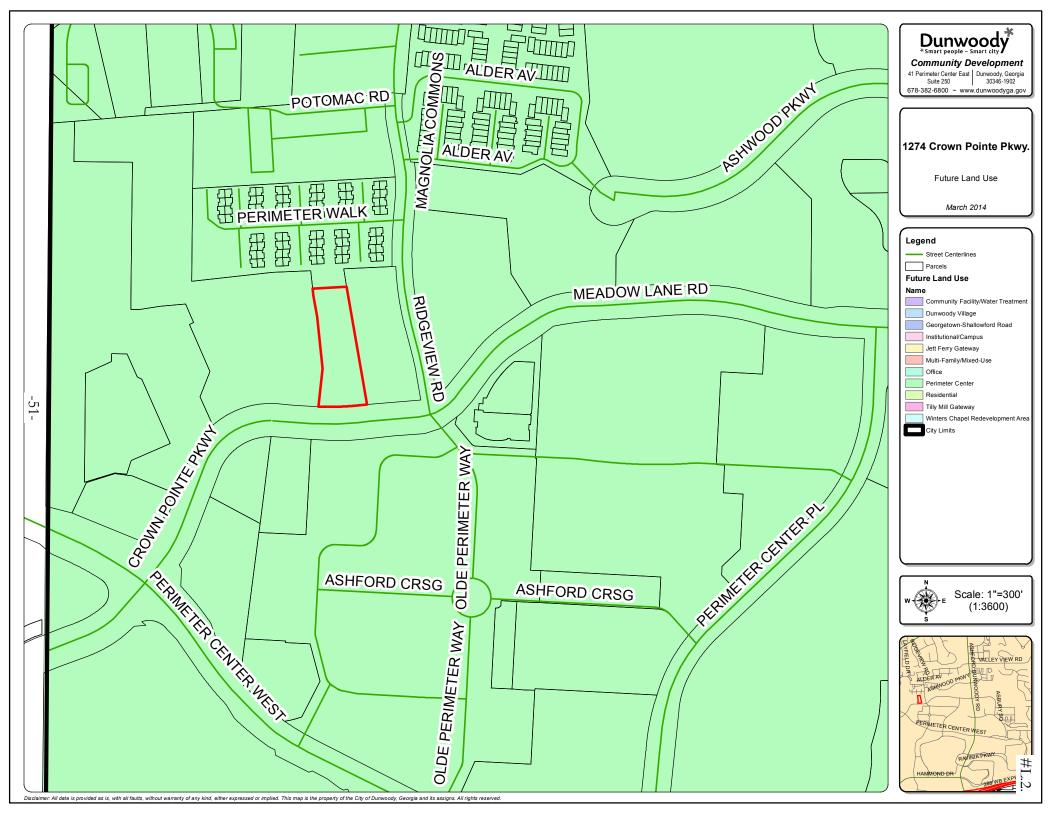
Aerial Imagery Notes:	Revisions:
1. Orthophoto imagery was created using aerial photography taken February 2010. The unprocessed imagery contains some degree of error in geometry (geometric distortion) and in the measured brightness of the pixels (radiometric distortion). Image rectification and restoration algorithms are applied during image processing to reduce the distortions and degradations that result from the original image acquisition. However, not all of the potential distortions and/or degradations will be corrected during this process. Therefore, exact interpretation of the map image features will require field verification by the map user.	 This map will be revised periodically by the City of Dunwoody. Should the user find conditions other than as shown, the City would appreciate your input. Simply copy the area in question, add your proposed revision and/or correction, and send the information to the City. Updated sheet border with new City logo/tagline. (December 2010)
Map Reference System Notes:	
 Horizontal coordinates are referenced to the Georgia West Zone State Plane Coordinate System relative to the North American Datum of 1983 (NAD83). 	
 Vertical coodinates are referenced to the North American Vertical Datum of 1988 (NAVD88). 	

Copyright: No part of this publication may be reproduced, stored in a retrival system, or transmitted, in any form or by any means, electronic, mechanical, photocopying, recording, or otherwise, without the prior written permission of the City of Dunwoody. The unauthorized reproduction or distribution of this copyrighted work is illegal. Criminal copyright infringement, including infringement without any monetary gain, is investigated by the FBI and is punishable by up to five (5) years in federal prision and a fine of \$250,000. Copyright (C) 2011 by the City of Dunwoody All Rights Reserved

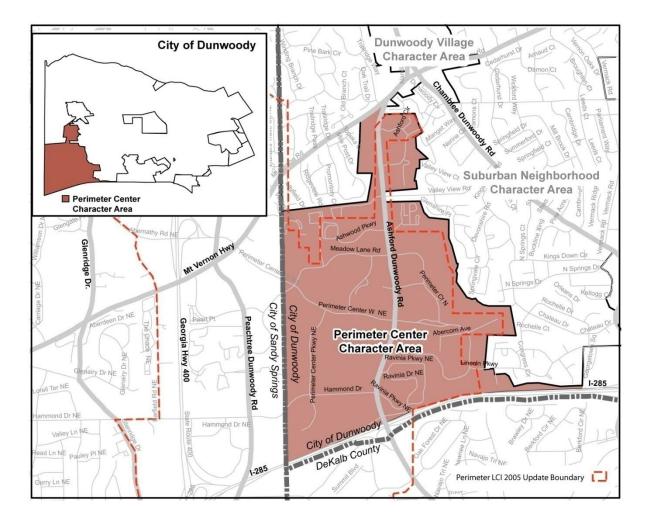








Perimeter Center



Vision/Intent

To create a "livable" regional center with first-class office, retail and high-end restaurants in a pedestrian and bicycle-oriented environment that serves as a regional example of high quality design standards. The City of Dunwoody works in partnership with the Perimeter Community Improvement Districts (PCIDs) to implement and compliment the framework plan and projects identified in the Perimeter Center Livable Centers Initiative study (LCI) and its current and future updates.

By 2030, the area successfully adds public gathering space and pocket parks, continues to create transportation alternatives, mitigates congestion, and reduces remaining excessive surface parking. The area creates the conditions of possible true "live-work" environment. All future development continues to emphasize high quality design standards and building

In Association With:

Ross + Associates

ARCADIS

City of Dunwoody 🔲 Comprehensive Plan



materials and incorporates the current national best practices on energy efficiency, where possible.

The City of Dunwoody recognizes the value of creating mixed-use, transit-oriented development within walking distance of public transit stations. However, the City has concerns about the impact of such development on the City's infrastructure and schools. To ensure proper controls on residential growth in the PCID, the City recommends zoning changes to require Special Land Use Permits (SLUP) for future high-density housing projects.

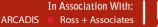
Future Development

The boundary of the Character Area designation extends slightly beyond the boundary of the PCIDs/LCI study area to include either existing commercial or to provide a transition where the Character Area abuts adjacent Suburban Character. The locator map also shows where the PCIDs/LCI boundary extends both west into Sandy Springs and into unincorporated DeKalb County, south of I-285.

The first section identifies the City's intent for the area outside the PCIDs; the subsequent section incorporates components which lie within the City of Dunwoody boundaries.

Outside the Perimeter CIDs/LCI:

Development within the Perimeter Center Character Area that abuts the Suburban Character area should demonstrate conformance with the principles of a transitional area. Unless accompanied by an exceptional buffering and usable open space provisions, density should be no greater than 4-8 units to the acre and commercial should be very low intensity (under 20,000 square feet).











1999 parking lot conditions in the Perimeter Center area





2009 conditions above (outparcel development); the City envisions continuing the trend of converting existing surface parking to better uses, ideally including pocket park and green space

City of Dunwoody

Within the Perimeter CIDs/LCI study area: In 2000, the Perimeter CIDs engaged in a Livable Cities Initiative study to craft a vision and strategy for the Fulton and DeKalb Perimeter Community Improvement Districts. This process resulted in a future land use plan that divided the CIDs into defined, development sub-areas -- **Transitional, High-Density, and Transit Village** -- indicated below. Where located within the Dunwoody City limits, new development should conform to the intent of these areas, as described below. In 2005, the Perimeter CIDs went through a process to update a LCI and document potential growth strategies for each area. The City will partner with the PCIDs for a future update and amend this Comprehensive Plan, if appropriate.



City of Dunwoody Comprehensive Plan



400 LEGEND Transit Village High Density Mixed-use ransitional Zone AARTA Train Station 1/4 Mile from MARTA 1/2 Mile from MARTA

FIGURE 4: Perimeter Center LCI Framework Plan: development types

A Community Improvement District (CID) is an authorized self-taxing district dedicated to infrastructure improvements within its boundaries. The PCIDs are governed by two boards one each for Fulton and DeKalb. The PCIDs spent or leveraged public funds to invest \$55 million in Dunwoody alone; over \$7 million from ARC's LCI program was directed to the PCIDs. This makes it one of the most, if not the most, successful CIDs in the region. The PCIDs' mission focuses exclusively on transportation improvements:

To work continuously to develop efficient transportation services, with an emphasis on access, mobility, diversification and modernization.

In Association With: ARCADIS Ross + Associates





Zoned when the area was under unincorporated DeKalb County jurisdiction, several of the parcels located within the City's character area remain undeveloped. As actual market values adjust in the post-recession climate, the City anticipates opportunities to establish development regulations to provide appropriate recreation and open space amenities for the public, especially where open space potential is identified within the Perimeter LCI "Transit Village" and "Transitional" section described further below.



City of Dunwoody Comprehensive Plan FORGI LEGEND Proposed Developments Short Term Development Opportunities 2 Long Term Development Opportunities 1/2 Mile MARTA Station Proximity Open Space Opportunities MARTA Rail Route -Subarea Boundary Proposed Perimeter Place Retail Powers content PERIMETER CENTER WEST ŵ Perimeter Square 4 9 \$ Les . 211 Perimeter Cen, West Proposed Mixed-use PERIMETER CENTER PARKWAY OODY RON Perimeter Town-Center Mixed-use Perimeter Mail 万 第日 a n Dunwoody MARTA STREET. HAMMOND DRIVE Perimeter Expo Corporate Campu: Hammond Center LCON EXALE 285 400 t 1 ÷ Ĭ FULTON DEKALB

FIGURE 5: Development Opportunities

In Association With: ARCADIS Ross + Associates



DU

.-58-.



Perimeter Center - Transit Village:

Transit Village Sub-Area:

Defined by a half-mile radius around the existing MARTA Stations, the Transit Village area will develop as an urban district promoting a mix of residential, commercial and institutional uses. This decision is based on the location of major transit infrastructure which provides opportunities for alternative transportation.

The desire is to generate a "Town Center" near Perimeter Mall to reinforce business development and a sense of identity for the area emerged. The plan argues the vision for the Perimeter Mall "Transit Village" can serve as the "prototype spearheading development at other MARTA Stations."

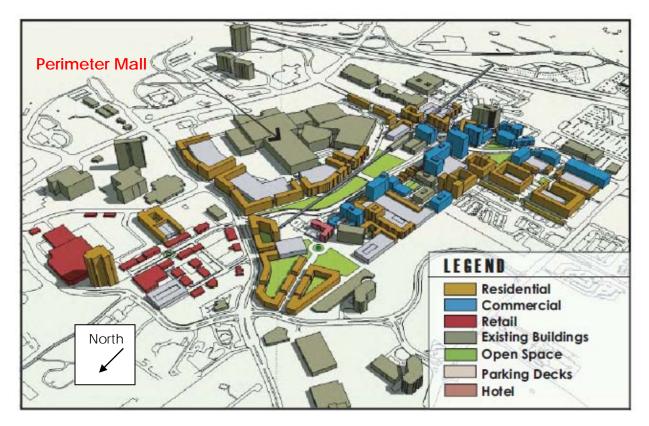


FIGURE 6: Plan-view Perimeter Center Parkway Build-Out with Linear Park and Green Space





City of Dunwoody 🔳 Comprehensive Plan



High-Density Mixed-Use sub-area:

This development sub-area currently has a concentration of commercial uses, mostly due to accessibility from I-285. The Ravinia complex on the north side of I-285 includes an upscale hotel (Crown Plaza) and two high-rise office towers. The parcels north of Ravinia are a part of the Perimeter Center East commercial properties, owned by Equity Office Properties. These buildings vary from low-density offices built in the 1970s (such as 77 Perimeter Center West) to high-rise buildings (including the former Philips regional headquarters) fronting I-285. The City envisions continuing commercial development along with encouraging compatible uses to balance office expansion.

Notable, the interchange at Ashford Dunwoody Road is one of the major transportation bottleneck locations in the Perimeter area. Current road patterns require all of the traffic on Ravinia Drive and Perimeter Center East to converge on to Ashford Dunwoody Road. Given the commercial nature of the developments on both these roads, morning and afternoon rush hour

> In Association With: ARCADIS Ross + Associates



City of Dunwoody 🔲 Comprehensive Plan

times create huge congestion issues south of Perimeter Center West. Similar issues are created south of I-285 at Ashford Dunwoody Road, where vehicular traffic from offices at Perimeter Summit and Lake Hearn backs up during peak hours. The recent interchange improvements at

Ashford Dunwoody Road are aimed at reducing congestion on Ashford Dunwoody Road, on both sides of I-285.

Additionally, the PCIDs completed the Perimeter Center Parkway Bridge (flyover) in 2007. This bridge provides much needed vehicular, pedestrian and bicycle accessibility connecting the Dunwoody MARTA Station to Perimeter Summit. The parkway improvements were achieved through a collaborative partnership between the Atlanta Regional Commission's Livable Centers Initiative, Georgia's Fast Forward bond program and DeKalb County.

The City also envisions realizing the goal of **expanding the open space** from the trails behind the Ravinia Towers to additional areas in the future. A public plaza would also be appropriate at Perimeter Summit, to serve the large number of residents and employees that will be using the complex. Public art such as sculptures or fountains could enhance these open spaces. This would anticipate a conversion of excess parking into usable pocket parks. A pocket park is defined as a small area – 2,500 sq. ft. to 1 acre – of open space for active or passive recreation within a development.

In 2009, the PCIDs broke ground on the nearly \$18 million half-diamond interchange at Hammond Drive and GA 400.

Construction will include building entrance and exit ramps from Hammond Drive to GA 400 and replace the four-lane Hammond overpass with a nine-lane, higher bridge to meet current and future traffic volumes. This will provide alternative access to the area. The project had been planned for more than 15 years.

Perimeter Center Transitional Sub-Area:

Geared specifically towards protecting the single-family communities that become vulnerable to density pressures given high land prices, this sub-area actively discourages incompatible infill and loss of neighborhood character. The City of Dunwoody intends to establish a "buffer zone" where transitional regulations can be put in place to offer contextual sensitivity. The plan envisions low and medium density office and some residential. The City of Dunwoody considers up to 8 units maximum to the acre "low density" and up to 12 units to the acre "medium density."

Two areas of potential open space, as indicated on the development opportunities map below, are identified. They include surface parking that could be converted into more appropriate uses, including usable open space amenities.

In Association With:

Ross + Associates

ARCADIS



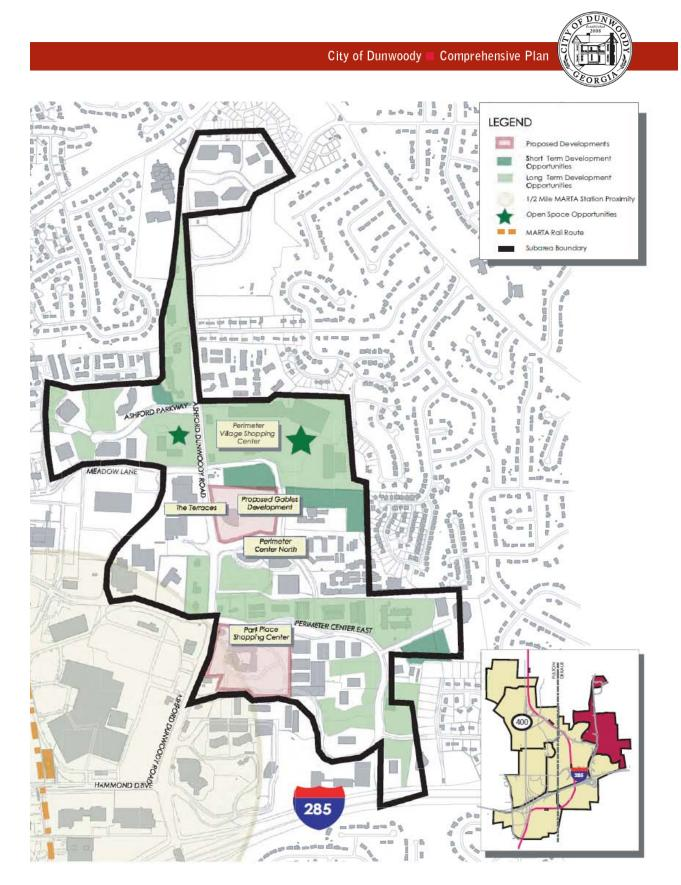


FIGURE 8: Development Opportunities, Transitional Zone (p 49, LCI Update 2005)

ARCADIS 🔳 Ross + Associates

.-62-.

Perimeter Center Character Area Goals

- Land Use
 - New residential development will include amenities and provide public functional green space
 - New residential development will address school capacity issues and applicants will work with Board of Education and City for better resolution of school issues
 - Reduce surface parking and promote livable centers in the immediate areas surrounding MARTA station
 - Encourage hotel and convention development near MARTA in order to foster commerce along the mass transportation route
 - Achieve a lifelong-community for residents who can age in place with safe access to medical, recreational and other necessary services
- Transportation and Circulation
 - Create bicycle, pedestrian and potential golf cart options to connect with the rest of the City of Dunwoody
 - Work with the Perimeter Transportation Management Association (TMA) to actively reduce automobile dependency and emerge as a leader in alternative transportation for the region
 - Promote/establish new connectivity
- Intergovernmental Coordination
 - Work to strengthen Board of Education relationship for creative solutions to school capacity
 - Work with the PCIDs' boards to implement vision
 - Coordinate with the City of Sandy Springs for LCI Updates and implementation
 - Coordinate with the Atlanta Regional Commission (ARC) for implementation of future LCI study updates
 - Coordinate with MARTA regarding Bus Rapid Transit (BRT) (or other regional service) and urban design surrounding all transit stations



AMENDMENT APPLICATION

4.4

..

...

Community Development Dunboody Smart people – Smart city 41 Perimeter Center East | Dunwoody, GA 30346

41 Perimeter Center East | Dunwoody, GA 30346 Phone: (678) 382-6800 | Fax: (770) 396-4828

Applicant information:
Company Name: Nit Neil Partners, LLC
Contact Name: Marian C. Adviny, altorney for Applicant
Address: 1960 Satellite Blvd., Surte 4000, Philith, 619 30097
Phone: (678)518-6855 Fax: (170)286-9702 Email: Madeimy Catclaw firm. Com
Pre-application conference date (required): 3/6/14
* Owner Information: Check here if same as applicant
Owner's Name: Crown Pointe, Land Partners, LLC Jo attantic Realty Partners, Inc.
Owner's Address: 3438 Peachtree Road, NE, Phipps Tower, Ste. 1425, atlanta, GA 30326
Phone: (404)591-2.900 Fax: (404)591-2901 Email: bcurran c goarp. com
* Property Information:
Property Address: 1274 Crown Pointe Parkway, PUNWOOMArcel ID: 1834901003
Current Zoning Classification: DT-C
Requested Zoning Classification: O+D (for climate controlled, indoor self-storage)
* Applicant Affidavit:
I hereby certify that to the best of my knowledge, this amendment application form is correct and complete. If additional materials are determined to be necessary, I understand that I am responsible for filing additional materials as specified by the City of Dunwoody Zoning Ordinance. I certify that I, the applicant (if different), am authorized to act on the owner's behalf, pursuant to this application and associated actions.
Applicant's Name: NITNEI Partners, LLC, by Marian C. Adeimy, Attorney for Applica
Applicant's Signature: Apar C. Jp Date: 3-18-14
* Notary:
Sworn to and subscribed before me this 18th Day of March , 2014
Notary Public: Bunger Convoy
Signature: RUNAN (DMM)
My Commission Expires: 8-25-15 Expires
AUG 25 2015
1 PU IC C
TT COUNTIN
and a straight for the state of the straight for the stra

Additional Property Owner(s) Notarized Certification

Development Smart people – Smart city

41 Perimeter Center East | Dunwoody, GA 30346 Phone: (678) 382-6800 | Fax: (770) 396-4828

I hereby certify that to the best of my knowledge, this amendment form is correct and complete. If additional materials are determined to be necessary, I understand that I am responsible for filing additional materials as specified by the City of Dunwoody Zoning Ordinance. I certify that the applicant(s) (if different) are authorized to act on my behalf, pursuant to this application and associated actions.

Property Owner (If Applicable):

nd Agent Date: 3-12-14
25, Atlanta 6A 30326
Email: 6 Curran @ agard- 600
Day of <u>March</u> , 20 <u>14</u>
Date:
Email:
Day of, 20
Date:
Email:
Day of, 20

Campaign Disclosure Statement

Development Dunwoody * Smart people – Smart city

41 Perimeter Center East | Dunwoody, GA 30346 Phone: (678) 382-6800 | Fax: (770) 396-4828

Have you, within the two years immediately preceding the filing of this application, made campaign contributions aggregating \$250.00 or more to a member of the City of Dunwoody City Council or a member of the City of Dunwoody Planning Commission?

* Applicant / C	Owner: Crown Pour	te Land Partners	,LLC	
Signature:	Dh Antho	rized Agent	Date: 3-12-14	
Address: 3438	Peachtrice Road	Sinte 1425, Atland	Hz, 6A 30326	

If the answer above is yes, please complete the following section:

Date	Government Official	Official Position	Description	Amount
-				

Campaign Disclosure Statement



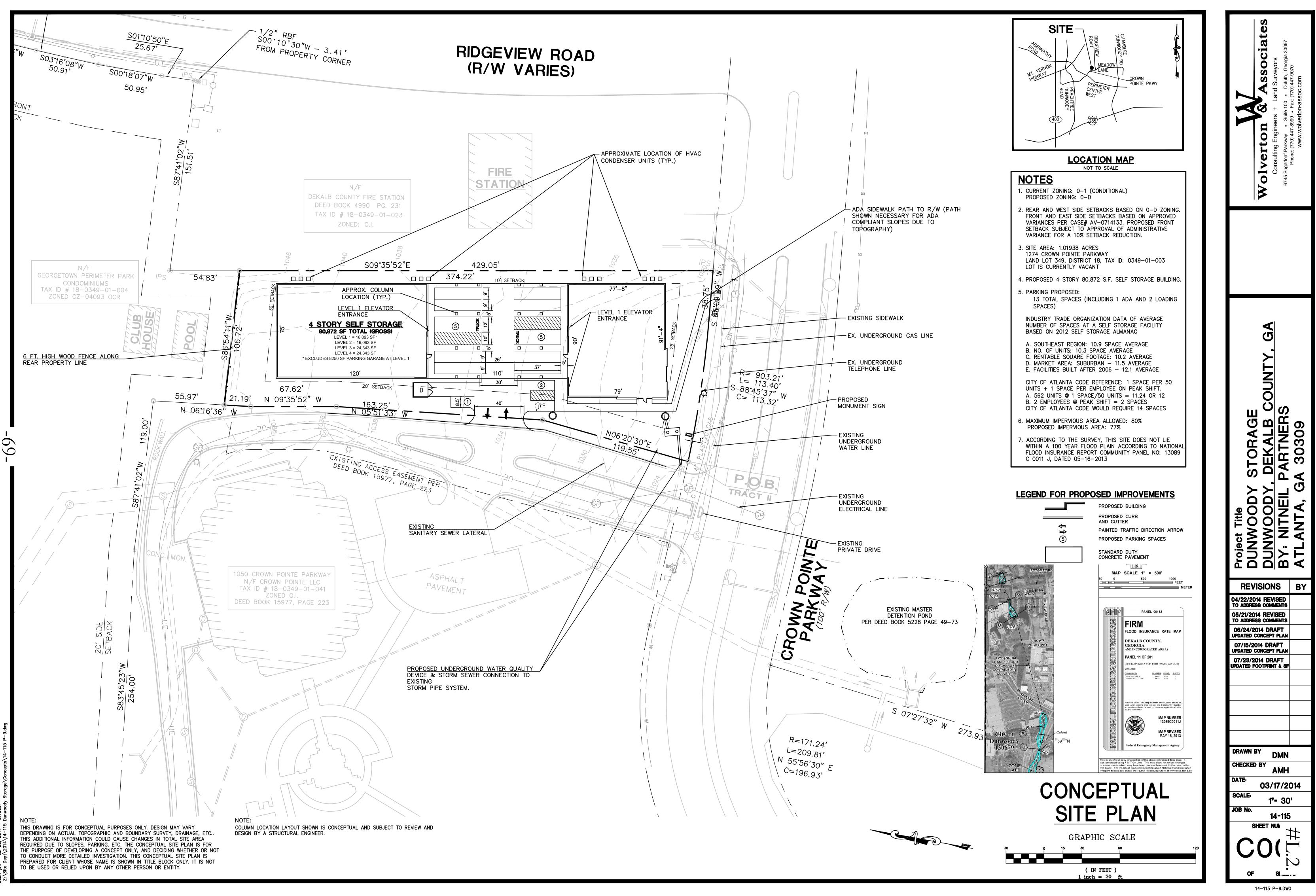
41 Perimeter Center East | Dunwoody, GA 30346 Phone: (678) 382-6800 | Fax: (770) 396-4828

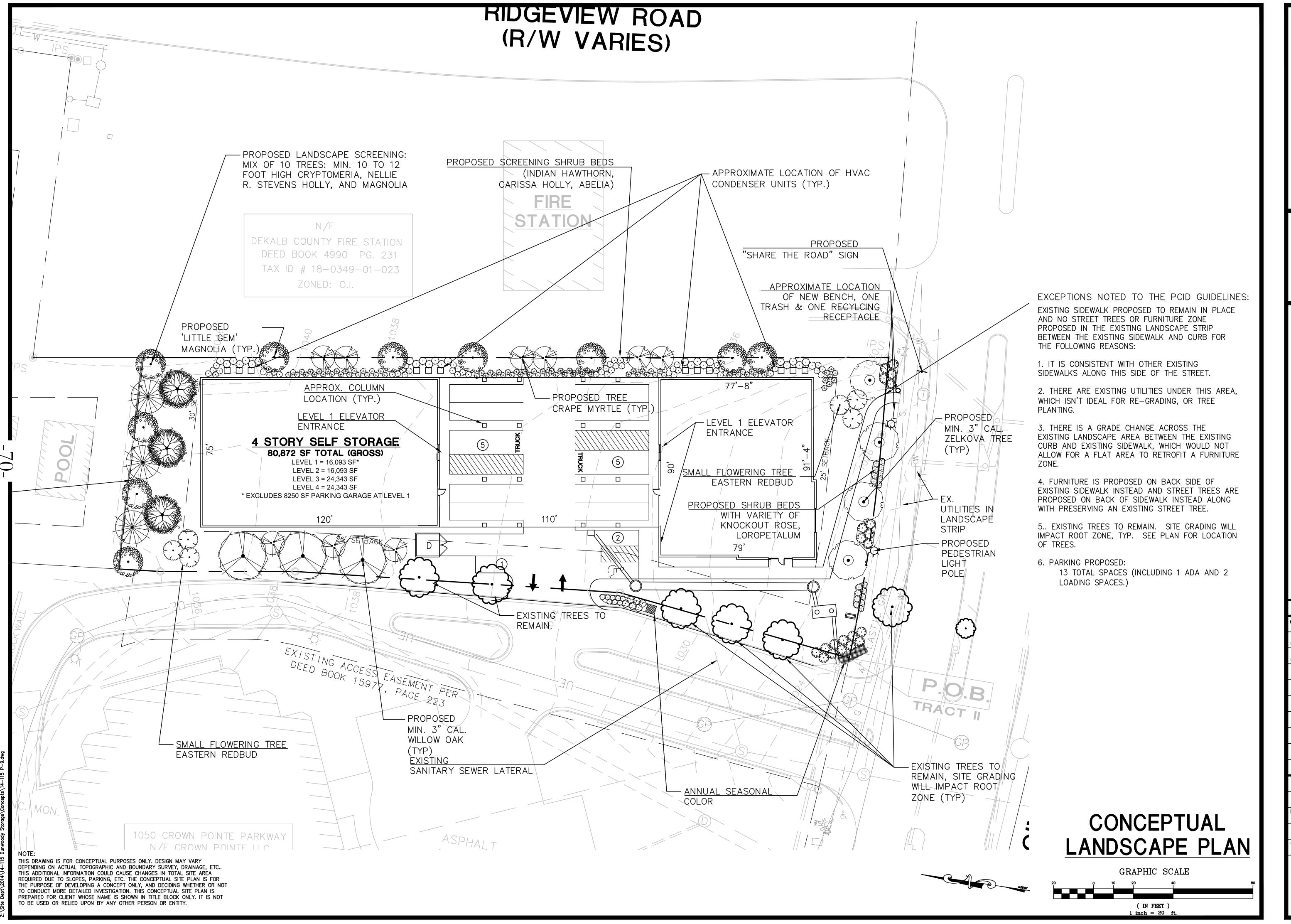
Have you, within the two years immediately preceding the filing of this application, made campaign contributions aggregating \$250.00 or more to a member of the City of Dunwoody City Council or a member of the City of Dunwoody Planning Commission?

* Applicant / Owner:	NITNEIL Partners	, LLC		
Signature: Man C	& attorney for	applicant	Date: 3-18-14	
Address: 1960 Sate		, Puluth GA	30097	

If the answer above is yes, please complete the following section:

Date	Government Official	Official Position	Description	Amount





Wolverton Associates Wolverton Sociates Volverton Sociates Consulting Engineers Land Surveyors 6745 Sugarloaf Parkway Suite 100 Duluth, (Phone: (770) 447-8999 Fax: (770) 447-90 ° Www.wolverton-assoc.com ° ° °
Project Title Project Title Project Title DUNWOODY STORAGE BY: NITNEIL DATLANTA, GA 30309 06/57/5014 DEVELL 06/57/5014 DEVELL
DRAWN BY DRAWN BY CHECKED BY AMH DATE: 03/17/2014
SCALE: 1"= 20' JOB No. 14-115 SHEET NUMBER LOO1 OF SHEETS

Tree Sample Board for NitNeil Partners



Magnolia



Cyrptomeria



Nellie Stevens Holly




-73-			



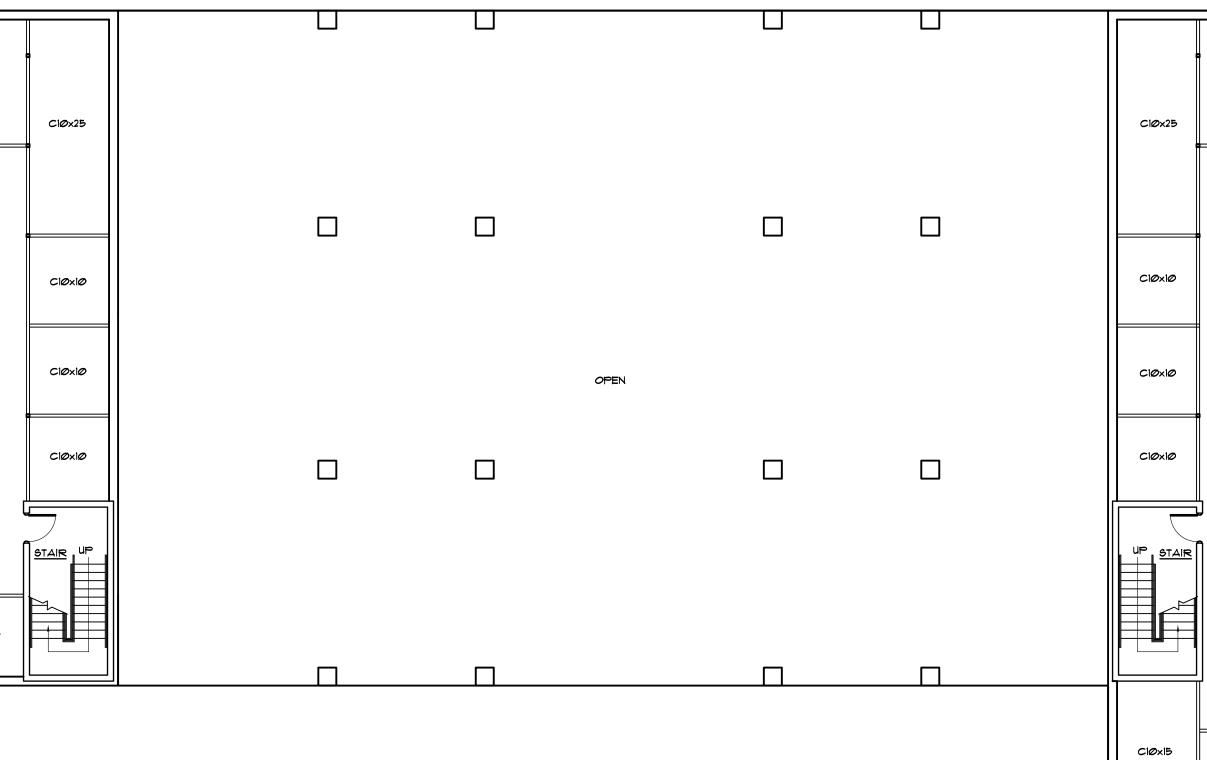


		þ										
	7	•					120	"-Ø"				
د	\											
		C10x20	CIØXI5	CIØXI5	CIØXI5	CIØx15	CIØXI5	CIØXI5	C10×15	CIØXI5	CIØxI5	CIØXI5
												•
		ClØxlØ	C5xi@	• Cløxlø	■ Cløxlø	■ Cløxlø	■ Cløxlø	■ Cløxlø	■ Cløxlø	■ Cløxlø	C5x1Ø	
년 @ -		ClØx2Ø	C5×10	ClØx2Ø	C1Ø×2Ø	ClØx2Ø	ClØx2Ø	C1Ø×2Ø	C1Ø×2Ø	ClØx2Ø		
											C5xlØ	С5х5
		C1Øx25	ClØx2Ø	C1Øx2Ø	CIØ×2Ø	CIØ×2Ø	CiØx2Ø	сю×20	С10×20	CiØx2Ø	С10х20	C5×1Ø
												CIØXIØ
2												
							120	"- <i>0</i> "				

C10x20	CIØXI5		ClØxl5	ClØxl5	ClØx15	CIØXIB	CIØxI5	ClØxl5	CIØXIB	CIØX15	CIØXI5
CIØXIØ		C5x1Ø	Ciøxiø	Ciøxiø	Cløxlø	Cløxlø	Cløxlø	Ciøxiø	Cløxlø	CIØX15	MECH
ClØx2Ø	6	С5х10 С5х10	C1Øx2Ø	C1Øx2Ø	ClØx2Ø	C10×20	C1Øx2Ø	ClØx2Ø	C1Øx2Ø	C5x1Ø	С5х5 / 2 С5х5
ClØx25	Cie	×2Ø	C1Øx2Ø	C10×20	ClØx2Ø	C1Øx2Ø	C1Øx2Ø	ClØx2Ø	C1Øx2Ø	ClØx2Ø	C5×1Ø
											CIØXIØ



I FIRST FLOOR PLAN A12 SCALE: 1/8"=1'-0" APPROX 81,084 SF

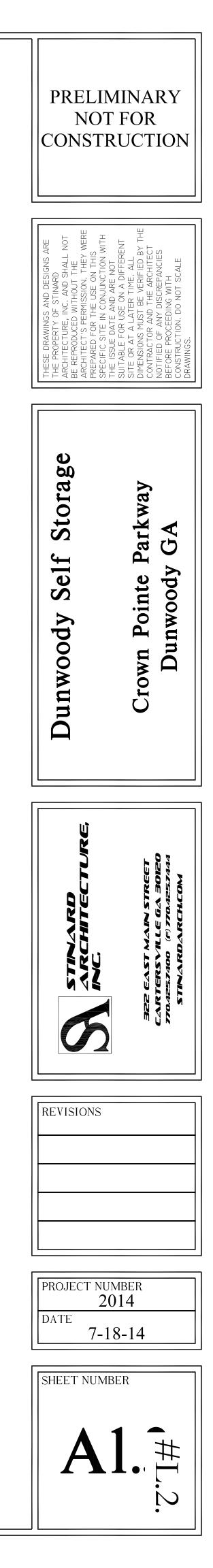


			-ירד	3"				2			1#
			•	•	•	•		`		ELIM NOT NSTRI	INZ S FOL N UCTION
	CIØXI5	CIØXI5	CIØXI5	CIØXI5	ClØxI5	CIØXI5	C10x20			ш	Щ
	MECH	C5x1Ø	ClØx1Ø	Clexle	CIØXIØ	C5×10	C1.5x1Ø	51'-4"	DRAWINGS AND DESIGNS ARE OPERTY OF STINARD ECTURE, INC. AND SHALL NOT	ED WITHOUT THE PERMISSION. THEY WERE R THE USE ON THIS IN CONJUNCTION WITH TE AND ARE NOT	A USE ON A DIFFERENT A LATER TIME. ALL AND THE ARCHITECT ANY DISCREPANCIES EEDING WITH N. DO NOT SCALE
			ClØx2Ø	ClØx2Ø	С\Øx2Ø	C5×10	C1.5×1Ø	3 Al.I	THESE DRAWING THE PROPERTY (ARCHITECTURE,	DUCED T'S PE FOR SITE I	SUITABLE FOR USE ON A DIFFET SITE OR AT A LATER TIME. ALL DIMENSIONS MUST BE VERIFIED CONTRACTOR AND THE ARCHITE NOTIFIED OF ANY DISCREPANCIE BEFORE PROCEEDING WITH CONSTRUCTION. DO NOT SCALE DRAWINGS.
	С5х5	C5x1Ø	 		f) D	
	C5×1Ø	■ CIØ×2Ø	∎ C1Ø×2Ø	СБхЮ	Cløxlø	ClØxlØ	ClØxlØ		Storage		Parkway GA
	C5×IØ			C5xIØ		■ Office	•	12'-0" 40'-0"	v Self		Crown Pointe Parkway Dunwoody GA
	CIØXIØ	CIØXIØ	CIØXIØ	ClØxlØ		•	0	13. -8	vboownC		own Pc Dunw
	39'	-Ø"	₹ - - * *	.0"	40'	-0"	12'-Ø"		Dun		C
								7		Ľ	
										ECTUR	STREET A 30120 A2557444 LCOM
0	ClØx15	CIØxI5	CIØxI5	CIØxIB	CIØXI5	CIØx15	С10х20			ARCHIT ARCHIT	E EAST MAIN S RTERSVILLE GA AZEJ400 (F) 770- STINARDARCH.
	месн	ClØxI5	CIØXIØ	CIØXIØ	ClØxlØ	€5×10	C1.5×1Ø			5	322 (770/17 770,422 571 571
Ŧ	C5x5					с5×10	C7.5x10		REVI	SIONS	
	C5x5	EV 2 	C10×20	C10×20	С\@x2@	С5х10	CT.5x1Ø				
	C5×10					C5x1Ø	CIØXIØ				
	C5×1Ø	C10×20	ClØx2Ø	C1Øx2Ø	C1Øx2Ø	С5хIØ	CIØXIØ		PROJ Date	ECT NUM 20 5 7-18	14
	CIØXIØ	CIØXIØ		CIØXIØ	CIØXIØ		C10x20		SHEE	T NUMBE	CR
	C.101		Cløxlø 📗	LIM2102		Cløxlø	п Г	I		A]	

CIØ×I5	Ciøxiø	CIØxIØ	CIØxIØ	CIØXIØ	ClØxlØ	ClØxlØ	CIØXIØ	ClØxlØ	Cløxlø	CiØxiØ	ClØxlØ	ClØxlØ	ClØxlØ	CIØXIØ	CIØxIØ	ClØxlØ	ClØxlØ	ClØxlØ	ClØxlØ	ClØxlØ	ClØxlØ	CIØXIØ	CIØXIØ	ClØxlØ	ClØxlØ	ClØxlØ	CIØxIØ	CIØXIØ	ClØxlØ	
CIØXI5	МЕСН СБхіФ	ClØx15	ClØxl5	CIØx15	ClØxI5	CIØx15	CIØxI5	CIØxI5	CIØXI5	C5xIØ	CT.5x1Ø CT.5x1Ø	C7.5×10 C7.5×10	CT.5x1Ø CT.5x1Ø	CT.5x10 CT.5x10	CT.5x1Ø CT.5x1Ø	СТ.5×10 СТ.5×10	С7.5×10 С7.5×10	C1.5×1Ø C1.5×1Ø	CT.5×1Ø CT.5×1Ø	CT.5×1Ø CT.5×1Ø	C7.5×10 C7.5×10	C7.5×10 C7.5×10	C7.5×10 C7.5×10	C5×1Ø C5×5	CIØXIØ	CIØxIB	ClØx15	CIØxI5	C5×IØ	С10×20
CIØXI5	С5х1Ø	Ciøxiø	CIØXIØ	ClØxlØ	ClØxlØ	ClØxlØ	CIØXIØ	CIØXIØ	C5xlØ	EV 2	CiØxi5	CIØxI5	CIØxI5	CIØxI5	CIØxIB	ClØxI5	CIØxI5	CIØxI5	CIØXI5	CIØXI5	CIØxI5	CIØx15	CIØXI5			CIØx15	CIØxI5	CIØxI5	C5×1Ø C5×1Ø	C7.5x1Ø
CIØx15	С5х5 С5хю	C7.5x1Ø	С15х10 С15х10	C7.5×1Ø C7.5×1Ø	C7.5×1Ø C7.5×1Ø	C7.5×10 C7.5×10	C7.5×10 C7.5×10	C7.5×10 C7.5×10	C7.5×1Ø C7.5×1Ø		STAIR												STAIR	 	CIØXIØ	CIØXIØ	CIØ×IØ	CIØxIØ	C5x1Ø	CT.5x10
CIØx15	Ciøxiø	ClØxlØ	CiØxiØ	CIØXIØ	CIØXIØ	ClØxlØ	CIØ×IØ	CIØXIØ	CIØXIØ	C5x1Ø C5x1Ø		C10×20	C1Øx2Ø	C1Øx2Ø	C1Øx2Ø	C1Øx2Ø	C1Øx2Ø	C10×20	C10×20	C10×20	C10×20	C1Øx2Ø		C5×1Ø C5×5	CIØx15	CIØxI5	CIØxI5	CIØxI5	C5x1Ø C5x5	CIØXIØ
																							ClØxI5	CIØXIØ	CIØXIØ	CIØXIØ	CIØXIØ	ClØxlØ	CIØXIØ	C1Øx2Ø

1 THIRD AND FOURTH FLOOR PLAN SCALE: 1/8"=1'-0"

75-



Dunwoody Self S	Storage								St	inard Architecture, Inc.
SF per Unit		25	50	75	100	150	200	250	300	7/23/2014
Conditioned Stor	rage:									
1st Floor	Gross SF	5x5	5x10	7.5x10	10x10	10x15	10x20	10x25	10x30	Total
Units		2	17	3	21	17	24	3	0	87 Total Units
Total SF	16,093	50	850	225	2,100	2,550	4,800	750	0	11,325 Net Rentable
2nd Floor	Gross SF	5x5	5x10	7.5x10	10x10	10x15	10x20	10x25	10x30	Total
Units		4	13	3	26	19	27	3		95 Total Units
Total SF	16,093	100	650	225	2,600	2,850	5,400	750	0	12,575 Net Rentable
3rd Floor	Gross SF	5x5	5x10	7.5x10	10x10	10x15	10x20	10x25	10x30	Total
Units		6	17	45	59	37	13	0	0	177 Total Units
Total SF	24,343	150	850	3,375	5,900	5,550	2,600	0	0	18,425 Net Rentable
4th Floor	Gross SF	5x5	5x10	7.5x10	10x10	10x15	10x20	10x25	10x30	Total
Units		6	17	45	59	37	13	0	0	177 Total Units
Total SF	24,343	150	850	3,375	5,900	5,550	2,600	0	0	18,425 Net Rentable
Total	Gross SF	5x5	5x10	7.5x10	10x10	10x15	10x20	10x25	10x30	Total
		18	64	96	165	110	77	6	0	536 Total Units
Total SF	80,872	450	3,200	7,200	16,500	16,500	15,400	1,500	0	60,750 Net Rentable
% Units		3%	12%	18%	31%	21%	14%	1%	0%	100%
										113 Ave SF/Unit

75% Efficiency

Office SF 777 SF Parking area on 1st and 2nd floors are not included in the SF Note: Unit sizes indicated are nominal, and are subject to variation.

-76-

ANDERSEN | TATE | CARR

ANDERSEN, TATE & CARR, P.C. ONE SUGARLOAF CENTRE 1960 SATELLITE BOULEVARD, SUITE 4000 DULUTH, GEORGIA 30097 (770) 822-0900 FACSIMILE (770) 822-9680 www.atclawfirm.com

Marian C. Adeimy Direct Phone: (678) 518-6855 Direct Fax: (770) 236-9702

Email: madeimy@atclawfirm.com

Applicant NitNeil Partners, LLC's Letter of Intent in Support of a Rezoning and Request for an Amendment to the Zoning Map, Request for Special Land Use Permit, and related Variance Requests

The Applicant, NitNeil Partners, LLC (hereafter, collectively the "Applicant"), submits this Application for rezoning and Amendment to the Zoning Map and Ordinance for the City of Dunwoody, Georgia, Special Land Use Permit, and requested variances for the vacant property, being 1.019 acres, Land Lot 349 of the 18th District of Dekalb County, Georgia, located at 1274 Crown Pointe Parkway, Dunwoody, Georgia (hereinafter, the "Property").

Request for Rezoning

The Property is currently zoned OI-C, Office-Institutional, with conditions, as rezoned on August 26, 2008 for a six-story hotel use. The Applicant seeks to rezone the Property to O-D, Office-Distribution, to develop the Property as a quality retail, climate-controlled self-storage use. The Applicant is experienced in developing similar storage uses throughout the country, including recent and current projects in Chattanooga, TN, Cary, NC, and in Inman Park (Atlanta). As recently presented by the Atlanta Regional Commission, the future growth of the Perimeter Center area includes a number of mixed-use projects, new corporations, and transitional, retirement, and multi-family housing options, all of which will require and benefit from a convenient self-storage option, with little to no impact on the surrounding uses.

The Property is located across the street from the Perimeter Center mixed-use development, zoned OCR. The property, office, and retail uses located across Perimeter Center West are zoned O-I and C-1, with a similar mix of office and commercial uses. The adjacent property includes a fire station and the Crown Pointe office building, both zoned O-I. In addition to the proposed driveway, it is understood that the Property also shares a private driveway easement with the Crown Pointe office building. The Applicant proposes a buffer and landscaping adjacent to the rear condominium property, zoned OCR, and access to the property can only be reached from Crown Pointe Parkway. The Applicant is in the process of contacting the neighboring condominium association, Crown Pointe property owner(s), and fire station contact to address and discuss the rezoning, special land use permit, and variance requests. The Applicant is flexible as to design and other details and looks forward to any input received.

The 2010 Comprehensive Plan specifically identifies the subject property for Office/Retail/Commercial uses, making the requested special use entirely consistent with the Land Use Plan. As reflected in the Comprehensive Plan, the Perimeter Center area is intended to support a true mixed-use area. As historically supported by infrastructure and services, including climate-controlled self-storage uses, "[t]he area creates the conditions of possible true "live-work" environment." Like the concept renderings and proposed materials and design, "[a]ll future development continues to emphasize high quality design standards and building materials and incorporates the current national best practices on energy efficiency, where possible."

In further support of the proposed self-storage use, the Comprehensive Plan states that the City of Dunwoody "recognizes the value of creating mixed-use, transitoriented development within walking distance of public transit stations." The proposed storage use further supports the identified Transition, High-Density mixed-use, and Transit Village sub-areas within the Perimeter Center CID. The proposed, quality storage use will support the influx of businesses and residents, and promotes flexible growth consistent with the high-density nature of Perimeter Center.

The Applicant specializes in similar quality, self-storage uses. Two samples of prior storage developments are enclosed with this application. While they are flexible as to the design and materials, the Applicant proposes a similar quality development for this Property. The proposed use would also be designed to meet the Perimeter Center CID and City of Dunwoody's development standards and would be entirely consistent with the existing commercial, retail, and office corridor in which it is located. The Applicant proposes a site plan that is also in compliance with many of the existing conditions.

While creating additional tax revenue, self-storage facilities are a quiet, lowimpact use. The proposed use will generate far less traffic than office, retail, or the previously approved hotel use. The Property is located on a secondary road with easy access to multiple routes and major roads, including I-285 and Georgia 400, with little to no impact on traffic. The property's close proximity to offices, multi-family, and future mixed-use plans makes the proposed use ideal in that it will serve those customers with minimal impact on traffic, existing congestion, and neighboring uses.

The concept site plan provides efficient circulation for ingress/egress, and allows for interparcel access. The Applicant's engineer, Wolverton & Associates, has reviewed access, the turning radius and parking to ensure that there is adequate industry standard parking, ingress, egress and space to accommodate the proposed use during peak hours. Circulation is shown on the proposed site plan, with one entrance and two options for existing the site. Additionally, because customer access takes place primarily after work hours or on weekends, the proposed storage use will have little to no impact on existing traffic.

Special Land Use Permit Request

In conjunction with and in addition to the requested climate-controlled storage use permitted in the O-D zoning district, the Applicant also requests a Special Land Use Permit to provide for a four-story building. The Applicant believes this height request is consistent with the high rise buildings in the area, as well as the previously approved six-story hotel use. As reflected on the concept site plan, the Applicant plans on a 4story, 84,600 square foot building, with a rental office and restrooms located at the front of the building. The remainder of the building will house private storage units, hallways, stairwells, and two large-scale elevators located at the front entrance, on level one, and the rear entrance, on level two. The existing topography provides for two ground-level entrances, promoting internal circulation and providing an added benefit to customers.

In further support of this request is the existing precedent and zoning conditions previously placed on this property in 2005 (allowing for a 4-story building) and in 2008 (SLUP 07-14033 and AV 07-14133) and allowing for a six-story hotel, a reduced front setback to 25 feet, and a reduced side setback from 20 to 10 feet, and reducing parking from 150 to 108 spaces.

The Applicant is also planning on filing a Variance Application, contingent on the approval of this rezoning and SLUP requests. The requested variances under the O-D zoning requirements include a variance request from the side setback requirements adjacent to the fire station, from 20 to 10 feet; a variance reducing the front setback to 20 feet from 75 feet required under O-D (compare to the 50 foot front setback required under O-I and OCR); and a variance to reduce parking space requirements due to the proposed use and limited, intermittent customer activity. The Applicant will submit trade organization parking data to support that requested variance and the minimal parking required.

The proposed use is consistent with the Comprehensive Plan for the City of Dunwoody, which identifies the Property as commercial, office, and mixed-use, and is consistent with the intent of the Zoning Ordinance for O&D uses. The property also has access to a public water supply, public sanitary sewer, and convenient access to collector streets, major thoroughfares and a major state highway. The Property has remained undeveloped due to its size, shape and location, and the current zoning district and conditions make the Property unmarketable with no reasonable, economic use.

The Applicant respectfully requests that the Mayor, City Council, Planning Commission, staff, and Zoning Board of Appeals recommend and approve the Applicant's requests for Amendment to rezone, Special Land Use Permit, and the stated Variances, to allow the property owner and Applicant to use the Property, and to minimize any impact on the surrounding area. The requested variances and proposed use effectively down-zone the subject property to a less intense use than the previouslyapproved hotel use, while providing the Applicant and property owner with a viable, economic use.

Constitutional and Statutory Justifications

The portions of the Zoning Ordinance for the City of Dunwoody which classify or condition the Property into any more or less intensive zoning classification and/or zoning conditions other than as requested by the Applicant and property owner are and would be unconstitutional in that they would destroy the Applicant's and property owner's property rights without first paying fair, adequate and just compensation for such rights, in violation of Article I, Section I, Paragraph II of the Constitution of the State of Georgia of 1983, the Due Process Clause of the Fourteenth Amendment to the Constitution of the United States.

The application of the City of Dunwoody Zoning Ordinance, as applied to the Property, which restricts its use to the present zoning classification, uses, regulations, requirements, and conditions is unconstitutional, illegal, null and void, constituting a taking of the Applicant's and the property owner's property in violation of the Just Compensation Clause of the Fifth Amendment and the Due Process Clause of the Fourteenth Amendment to the Constitution of the United States, Article I, Section I, Paragraphs I and II of the Constitution of the State of Georgia of 1983, and the Equal Protection Clause of the Fourteenth Amendment to the Constitution of the Constitution of the United States denying the Applicant and property owner any economically viable use of the Property while not substantially advancing legitimate state interests.

The Property is presently suitable for development subject only to the approval of the requested rezoning amendment, special land use permit, and variances hereby requested by the Applicant, and is not economically suitable for development under its present zoning and development classification, conditions, regulations, and restrictions due to its location, shape, size, surrounding development, and other factors. A denial of any of the requested variances would constitute an arbitrary and capricious act by the Mayor, Council, and/or Zoning Board of Appeals without any rational basis therefore, constituting an abuse of discretion in violation of Article I, Section I, Paragraphs I and II of the Constitution of the State of Georgia of 1983 and the Due Process Clause of the Fourteenth Amendment to the Constitution of the United States.

A refusal by the Mayor, Council, and/or Zoning Board of Appeals to approve the Applicant's and property owner's requested rezoning amendment, special land use permit, and variances, with only such additional conditions as agreed to by the Applicant, so as to permit the only feasible economic use of the Property, would be unconstitutional and discriminate in an arbitrary, capricious and unreasonable manner between the Applicant and owners of similarly situated property in violation of Article I, Section I, Paragraph II of the Constitution of the State of Georgia of 1983 and the Equal Protection Clause of the Fourteenth Amendment to the Constitution.

Any rezoning, special land use permit, or variance related to the Property subject to conditions which are different from the requested variances and conditions by which the Applicant may amend its application, to the extent such different conditions would have the effect of further restricting the Applicant's and the Owner's utilization of the subject Property, would also constitute an arbitrary, capricious and discriminatory act in zoning the Property to an unconstitutional classification and would likewise violate each of the provisions of the State and Federal Constitutions as set forth hereinabove.

Conclusion

Thank you for your time and consideration of the Applicant's requests. Approval of these requests will result in a high-quality storage option for Dunwoody and Perimeter Center businesses and residents. The Applicant and its representatives welcome the opportunity to meet with the Mayor, Council, Planning Commissioners, ZBA, Director and Community Development staff to answer any questions. The Applicant respectfully requests your approval of these Applications.

Respectfully submitted this 18 day of March, 2014.

Marian C. Adeimy

One Sugarloaf Centre 1960 Satellite Boulevard, Suite 4000 Duluth, Georgía 30097

00 Attorney for Applicant

2033450_1

APPLICANT NITNEIL'S RESPONSE IN SUPPORT OF APPLICANT'S REQUEST FOR REZONING (AMENDMENT TO ZONING MAP)

(A) WHETHER THE ZONING PROPOSAL IS IN CONFORMITY WITH THE POLICY AND INTENT OF THE COMPREHENSIVE PLAN:

Yes. The 2010 Comprehensive Plan identifies the subject property for Office/Retail/Commercial uses, making the requested special use entirely consistent with the Land Use Plan.

As reflected in the Comprehensive Plan, the Perimeter Center area is intended to support a true mixed-use area. As historically supported by infrastructure and services, including climate-controlled self-storage uses, "[t]he area creates the conditions of possible true "live-work" environment." Like the concept renderings and proposed materials and design, "[a]ll future development continues to emphasize high quality design standards and building materials and incorporates the current national best practices on energy efficiency, where possible."

Storage uses historically support high-density, mixed-use areas, as evidenced by the Applicant's recent development of similar, quality storage uses in the high-occupancy areas of Chattanooga, TN and Inman Park (Atlanta). In further support of the proposed storage use, the Comprehensive Plan states that the City of Dunwoody "recognizes the value of creating mixed-use, transit-oriented development within walking distance of public transit stations." The proposed storage use further supports the identified Transition, High-Density mixed-use, and Transit Village sub-areas within the Perimeter Center CID. The proposed, quality storage use will support the influx of businesses and residents, and promotes flexible growth consistent with the transient, high-density nature of Perimeter Center, as set forth in the Comprehensive Plan.

(B) WHETHER THE ZONING PROPOSAL WILL PERMIT A USE THAT IS SUITABLE IN VIEW OF THE USE AND DEVELOPMENT OF ADJACENT AND NEARBY PROPERTIES:

Yes. The subject property is located in the Perimeter Center office, retail and mixed-use area, near Georgia Highway 400 and I-285, both major thoroughfares and commercial corridors. The proposed climate controlled personal storage facility is consistent with the use and development of adjacent and nearby properties, a majority of which includes high-rise office space, high-rise condominium, and retail. The proposed self storage facility would also be a far less intensive use than traditional commercial/retail uses from the standpoint of generating far less traffic, noise, sewer and other impacts.

The proposed development is appropriate for property located in a major commercial corridor, and is entirely consistent with the use and zoning of the

properties located on this portion of Perimeter Center, including the service and fire station and multiple high-rise office buildings. The requested rezoning, to O-D and surrounded by similar office and commercially zoned property, proposes a use that is ideally suited to and consistent with adjacent and nearby property. The previous zonings as OCR and O&I, for commercial and hotel uses, further support this request.

This request will be an attractive, high-quality and unobtrusive self-storage facility with far fewer adverse impacts than the currently approved office and institutional uses for this property (including the previously approved hotel). In additional to supported mixed-use areas like Perimeter Center, storage facilities are naturally quiet, minimally-utilized uses.

C) WHETHER THE PROPERTY TO BE AFFECTED BY THE ZONING PROPOSAL HAS A REASONABLE ECONOMIC USE AS CURRENTLY ZONED:

No. The existing narrow configuration and other factors make development of the entire property under the current zoning extremely difficult, if not impossible. Prior projects have fallen through as a result. In light of these factors, the subject property has very little economic value as currently zoned and almost no reasonable economic use.

(D) WHETHER THE ZONING PROPOSAL WILL ADVERSELY AFFECT THE EXISTING USE OR USABILITY OF ADJACENT OR NEARBY PROPERTY:

No. The proposed use will have no impact on the adjacent office and fire station uses, used primarily during the day. Self-storage uses are used on a minimal basis, typically after work hours and on weekends. Due to the sporadic customer use, the Applicant is requesting a large parking reduction to accommodate the limited number of vehicles expected, which, in turn, will minimize the impact, if any, on the adjoining properties.

The proposed self-storage facility would also be a far less intensive use than traditional office/commercial/retail uses from the standpoint of generating far less traffic, noise, sewer and other impacts. As the proposed development is appropriate for property, located in a secondary commercial corridor, and is entirely consistent with the use and zoning of the properties located in Perimeter Center. This request will be an attractive, high-quality and unobtrusive self-storage facility with far fewer adverse impacts than the currently approved office and institutional uses for this property (including the previously approved hotel).

(E) WHETHER THERE ARE OTHER EXISTING OR CHANGING CONDITIONS AFFECTING THE USE AND DEVELOPMENT OF THE PROPERTY WHICH GIVE SUPPORTING GROUNDS FOR EITHER THE APPROVAL OR DISAPPROVAL OF THE ZONING PROPOSAL:

Yes. (1) the location of the subject property near major roads and a high-density, mixed-use area; (2) the location adjacent to high-rise office uses and fire station; and (3) the size and configuration of the subject property make use and development for anything other than the requested self-storage facility difficult if not commercially impossible.

(F) WHETHER THE ZONING PROPOSAL WILL ADVERSELY AFFECT HISTORIC BUILDINGS, SITES, DISTRICTS, OR ARCHAEOLOGICAL RESOURCES:

No. The Perimeter Center area is made-up almost entirely of new, high-rise and commercial construction, and the proposed design is intended to be compatible and consistent with the design and aesthetics of the area. In further support of this request is the existing precedent and zoning conditions previously placed on this property in 2005 (allowing for a 4-story building) and in 2008 (SLUP 07-14033 and AV 07-14133) and allowing for a six-story hotel, a reduced front setback to 25 feet, and a reduced side setback from 20 to 10 feet, and reducing parking.

(G) WHETHER THE ZONING PROPOSAL WILL RESULT IN A USE WHICH WILL OR COULD CAUSE AN EXCESSIVE OR BURDENSOME USE OF EXISTING STREETS, TRANSPORTATION FACILITIES, UTILITIES, OR SCHOOLS:

No. The proposed self-storage facility would also be a far less intensive use than traditional office/commercial/retail uses from the standpoint of generating far less traffic, noise, and impact on utilities and sewer. Public water and sewer is readily available as needed and little to no utility infrastructure is required.

The subject property is located in the Perimeter Center office, retail and mixeduse area; on a secondary commercial corridor with ample access and multiple routes to Georgia Highway 400 and I-285, both major thoroughfares and commercial corridors. The requested rezoning will actually have far less impact on existing streets, transportation facilities and utilities than the currently approved office/institutional uses (including the previously proposed hotel and nearby dense, office uses) and will have absolutely no impact on the schools and minimal impact on utilities.

2041439_1

ANDERSEN | TATE | CARR

ANDERSEN, TATE & CARR, P.C. ONE SUGARLOAF CENTRE 1960 SATELLITE BOULEVARD, SUITE 4000 DULUTH, GEORGIA 30097 (770) 822-0900 FACSIMILE (770) 822-9680 www.atclawfirm.com

Marian C. Adeimy Direct Phone: (770) 822-0900 Direct Fax: (770) 236-9702

Email: madeimy@atclawfirm.com

April 30, 2014

VIA HAND-DELIVERY AND VIA E-MAIL

City of Dunwoody Mayor Mike Davis and City Council Attn: Steve Foote, Director of Community Development 41 Perimeter Center East Dunwoody, GA 30346 E-mail: steve.foote@dunwoodyga.gov

Applicant NitNeil Partners, LLC's Amendment, Supplemental Documents and Exhibits in Support of Application for Rezoning, RZN 2014-284

As requested, please find enclosed and attached the supplemental documents in support of the pending Application for Rezoning and Zoning Amendment, RZN 2014-284, filed by Nitneil Partners, LLC.

The Applicant respectfully requests approval of the pending rezoning and related variance requests, to allow for a quality indoor storage development. The Applicant and its representatives welcome the opportunity to meet and answer any questions.

Respectfully submitted this 30th day of April, 2014.

One Sugarloaf Centre 1960 Satellite Boulevard, Suite 4000 Duluth, Georgia 30097

Marian C. Adeimy Attorney for Applicant

2067310_1

1

#L.2. Split Face Concrete Masonry Units | Trenwyth Industries | an O... Page 1 of 1





Home About Trenwyth Products Specs Design & Construction Details NCMA Tek Manual Continuing Education Contact Us LEED Info

Split-Face masonry units

			all a second
Photo Gallery			Contraction of the
Product Colors	SPLIT FACE masonry units are integrally co blocks with a beautiful, rough-hewn texture of	on one or more faces of the unit. Trenwyth	CANE LAND
Product Shapes	uses the same eye-catching color pigment a FACE units that are used for Trendstone® g		- All
R-Values	SPLIT FACE units also feature the same co other lines of pre-finished units. SPLIT FAC		
ASTM Reports	and in a wide variety of shapes and sizes.		
Fire Ratings	One-Step Installation: SPLIT FACE mason -load-bearing walls in a single trade, one-ste		n
Specifications	Low Life-Cycle Costs: SPLIT FACE will las	A CATEGORY OF A CALL AND A CALL AND A	
Installation	Mold and Moisture Resistant: Manufacture		
Cleaning	repellent admixture, SPLIT FACE ground fac mold and efflorescence.	ce masonry units repel moisture and prever	nt
Design Details	Durability: Structural integrity and durability your institutional, commercial or industrial pr		
renwyth Products	Design Flexibility: SPLIT FACE masonry u	nits offer you freedom of expression in	
stra-Glaze-SW+®	design through a wide variety of colors, shap produces rounded corners and edges for AD	And have been and the state of the second	
erastone®	Fire Protection: Depending on the thicknes		
erastone® Plus	SPLIT FACE offers up to a 4-hour fire rating		
rendstone®	Applications: Interior and exterior		
rendstone Plus®			
lesastone®			
cousta-Wal®			
lonumental			
plit Face			
ojavestone			
RG® Insulated Block			
Home			
Manufacturing Plant: Anchor Concrete Product Church Street Emigsville, PA 17318	Manufacturing Plant: s Anchor Concrete Products 975 Burnt Tavern Rd Brick, NJ 08724	Manufacturing Plant: Northfield Block Company 3400 E. Bungalow Road Morris, IL 60450	Manufacturing Plant Superlite Block 4826 N. 42nd Avenue Phoenix, AZ 85019
(800) 233-1924	(732) 292-2674	(800) 358-3003	(800) 331-9823
FAX (717) 767-4023	FAX (732) 292-9685	FAX (815) 416-0382	FAX (623) 435-2088

©2014 Trenwyth

http://www.trenwyth.com/splitface.asp⁸⁶⁻

4/30/2014

L'Crown Pointe OPAce #1.2. Letter in Support

Marian Adeimy

From: Sent: To: Subject: Neil Sapra <neil@nitneilpartners.com> Friday, July 04, 2014 8:18 AM Marian Adeimy; Nitesh Sapra Fwd: RE: Crown Pointe Development - Revised Site Plan

Marian

See below. Email confirmation of the office neighbor's support for our project.

Regards,

Neil Sapra

------ Original message ------From: "Panos, Stephen" Date:06/27/2014 1:46 PM (GMT-07:00) To: Nitesh Sapra ,neil@nitneilpartners.com Cc: Emily Sircy ,Russell Lipscomb ,"Whitney, Bob" Subject: RE: Crown Pointe Development - Revised Site Plan

Thank you Nitesh.

We have reviewed the new design and appreciate your consideration in addressing our concerns. We approve the revised site plan you provided (attached) with your assurance that you'll use your best efforts to minimize disruptions to the existing trees' root line during construction. We will also support modifying the easement agreement to accommodate the new project.

Thank you again for your time and understanding. Let us know if you need anything else.

Thanks,

Steve

Stephen Panos

Assistant Vice President

Central Region

Cornerstone Real Estate Advisers

150 South Wacker Drive, Suite 350

Chicago, Illinois 60606

D: 312.465.1496 | P: 312.465.1500 | F: 312.465.1480

spanos@cornerstoneadvisers.com

As part of Cornerstone's commitment to our environment, we ask that you print this email only if necessary.

Cornerstone Real Estate Advisers is a trading name of Cornerstone Real Estate Advisers LLC, registered with the U.S. Securities and Exchange Commission as an investment adviser. Cornerstone is a member of the MassMutual Financial Group.

From: Nitesh Sapra [mailto:nitesh@nitneilpartners.com]
Sent: Tuesday, June 24, 2014 4:00 PM
To: Panos, Stephen; Russell Lipscomb; Whitney, Bob
Cc: neil@nitneilpartners.com; Emily Sircy
Subject: Crown Pointe Development - Revised Site Plan

Gentlemen -

Hope you are all having a great week. Per our conversation last Thursday, please find attached an updated site plan, landscape plan, and sketch which illustrate a revised design scheme for our proposed self storage development. We believe that this new design addresses all of your concerns and is generally more aesthetically pleasing. In reviewing the attached drawings, please take note of the following:

1. This design contemplates 1 curb cut. We have eliminated the rear curb cut and loading area and have replaced it with additional landscaping.

2. Per the landscaping plan, this design maintains the 'parkway' feel by keeping a majority of the existing trees. To further enhance the 'parkway', we are proposing to add 3 large Willow Oak trees along the street

frontage towards the rear of the site. We have maximized the amount of landscaping across the entire site in an effort to further beautify this project.

3. Most of the parking spaces and all of the loading area will be covered. By screening the parking and loading area in this manner, we feel that this design will be much more attractive from Crown Pointe Parkway as well as from the shared drive. Please reference the attached sketch for further detail.

We hope that this revised design completely satisfies all of your concerns. If so, we would greatly appreciate your approval of the site plan and your support modifying the easement agreement. If you have any questions or concerns, we would be more than happy to jump on a call with you this week. Once again, thank you for your responsiveness and we look forward to your feedback.

Kind Regards,

Nitesh Sapra

Principal | NitNeil Partners

678.701.9305 (O) | 404.759.3339 (C) | 404.601.6777 (F)

www.nitneil.com

On Thu, Jun 19, 2014 at 2:30 PM, Panos, Stephen <<u>spanos@cornerstoneadvisers.com</u>> wrote:

4pm EST works fine. It will probably just be Bob Whitney and I, so you can call us direct or we can call you.

Stephen Panos

Assistant Vice President

Central Region

Cornerstone Real Estate Advisers

150 South Wacker Drive, Suite 350

Chicago, Illinois 60606

D: <u>312.465.1496</u> | P: <u>312.465.1500</u> | F: <u>312.465.1480</u>

spanos@cornerstoneadvisers.com

As part of Cornerstone's commitment to our environment, we ask that you print this email only if necessary.

Cornerstone Real Estate Advisers is a trading name of Cornerstone Real Estate Advisers LLC, registered with the U.S. Securities and Exchange Commission as an investment adviser. Cornerstone is a member of the MassMutual Financial Group.

From: Nitesh Sapra [mailto:<u>nitesh@nitneilpartners.com]</u>
Sent: Thursday, June 19, 2014 12:41 PM
To: Panos, Stephen
Cc: neil@nitneilpartners.com; Emily Sircy; Russell Lipscomb

Subject: Re: Crown Pointe Development

Steve -

Thank you very much for your feedback. Are you available for a 4pm EST call today?

Look forward to speaking.

Nitesh Sapra

404.759.3339

Sent from my iPhone

On Jun 19, 2014, at 1:19 PM, "Panos, Stephen" <<u>spanos@cornerstoneadvisers.com</u>> wrote:

Nitesh,

We are available for a call today or tomorrow morning (We're out of the office at 12pm EST tomorrow). I've attached your revised landscape plan with our comments for discussion purposes.

Let us know what time works best for you.

Thanks,

Steve

Stephen Panos

Assistant Vice President

Central Region

Cornerstone Real Estate Advisers

150 South Wacker Drive, Suite 350

Chicago, Illinois 60606

D: <u>312.465.1496</u> | P: <u>312.465.1500</u> | F: <u>312.465.1480</u>

spanos@cornerstoneadvisers.com

As part of Cornerstone's commitment to our environment, we ask that you print this email only if necessary.

Cornerstone Real Estate Advisers is a trading name of Cornerstone Real Estate Advisers LLC, registered with the U.S. Securities and Exchange Commission as an investment adviser. Cornerstone is a member of the MassMutual Financial Group.

#L.2.

DEKALB COUNTY

BOARD OF COMMISSIONERS

HEARING TYPE PUBLIC HEARING

MEETING DATE: August 26, 2008

ZONING AGENDA / MINUTES

ACTION TYPE

ITEM NO.

ORDINANCE

SUBJECT: Rezone - Crown Pointe Land Partners, LLC c/o Dennis Webb, Jr. - Smith, Gambrell & Russell, LLC

COMMISSION DISTRICTS: 1 & 6	
DEPARTMENT: Planning	PUBLIC HEARING: YES ✓ NO
ATTACHMENT: ✓ YES □ No	INFORMATION Patrick Ejike/Kevin Hunter CONTACT:
PAGES: 23	PHONE NUMBER: (404) 371-2155

Deferred from 7/22/08 for decision only.

PURPOSE: Z-08-14805

Application of Crown Pointe Partners, LLC c/o Dennis Webb, Jr. - Smith, Gambrell & Russell, LLC to rezone property from OCR (Office-Commercial-Retail) District to O-I (Office-Institutional) District to allow development of a six-story, 120-room hotel. The property is located on Crown Pointe Parkway and contains 5.2 acres.

Subject Property: 18-349-01-003

RECOMMENDATION(S):

PLANNING DEPARTMENT:

DENIAL. The applicant has not provided the required property owner authorization from the condominium owners who have purchased property in the multifamily development on Tract I of the subject property, as requested by Staff. Instead, the applicant provided authorization by Crown Pointe Realty Partners, which is the developer of the property and interim controller of the condominium association. Therefore, Staff recommends that the application be "Denied".

PLANNING COMMISSION:

Deferral to the BOC, by a vote of 7-0-0. Issues with owner authorization relating to residential units currently sold on the property.

COMMUNITY COUNCIL:

Deferral, contingent on presentation to the Dunwoody Homeowners Association, by a vote of 8-0-0.

ACTION: H11

Item H-11 was heard before Item H7, but for organizational purposes will remain in sequence.

MOTION was made by Commissioner Gannon, seconded by Commissioner Ellis, and passed 5-0-0-2, to approve based on Commissioner Boyer's recommendation, the rezoning application of Crown Pointe Land Partners, LLC c/o Dennis Webb, Jr. – Smith Gambrell & Russell, LLC. Commissioners Boyer and May were absent and not voting.

ADOPTED: AUG 2 6 2008 (DATE)	CERTIFIED: AUG 2 6 2008
PRESIDING OFFICER	CLERK,
DEKALB COUNTY BOARD OF COMM	ISSIONERS DEKALB COUNTY BOARD OF COMMISSIONERS
FOR USE BY	CHIEF EXECUTIVE OFFICER ONLY
SEP - 8 2008	
APPROVED:	VETOED:
(DATE)	(DATE)
Vernor Jones	
CHIEF EXECUTIVE OFFICER	CHIEF EXECUTIVE OFFICER
DEKALB COUNTY	DEKALB COUNTY
VETO STATEMENT ATTACHED:	

MINUTES:

Dennis Webb, 1230 Peachtree Street, Atlanta, Ga. 30309, spoke in support at the request of Commissioner Gannon. The item was decision only.

Commissioner Gannon submitted a list of conditions entitled "Exhibit B" to be kept on file in the Clerk's Office..

No one spoke in opposition of the application.

	FOR	AGAINST	ABSTAIN	ABSENT
DISTRICT 1 - ELAINE BOYER DISTRICT 2 - JEFF RADER				X
DISTRICT 3 – LARRY JOHNSON	X			
DISTRICT 4 – BURRELL ELLIS	<u>X</u>			
DISTRICT 5 – LEE MAY				X
DISTRICT 6 – KATHIE GANNON DISTRICT 7 – CONNIE STOKES	X			
District / Convie Stokes	X			

+4043717004

T-107 P.02/04 F-426

EXHIBIT "B" ZONING CONDITIONS FOR Z-08-14825) per agendal item case # Shoald READ Z-08-HEM Syclop the + 1 010 -----

- Developer shall develop the \pm 1.019 acre undeveloped portion of the Subject Property ۱. substantially as depicted on the Site Plan, dated July 7, 2008, a copy of which is attached hereto. Developer shall landscape the \pm 1.019 acre undeveloped portion of the Subject Property substantially as depicted on the Landscape Plan, dated July 16, 2008, a copy of which is attached hereto. The Landscape Plan shall comply with the Perimeter Community Improvement District standards for front curb, sidewalks and lighting.
- The total density of the development for the \pm 1.019 acre undeveloped portion of the 2. Subject Property shall not exceed a 120-room hotel with accessory uses, including but not limited to a restaurant, all as further described in the Rezoning Application. Further, the height of the development on the \pm 1.019 acre undeveloped portion of the Subject Property shall be limited to four hotel floors on top of two levels of parking and common areas.
- During construction of the \pm 1.019 acre undeveloped portion of the Subject Property, 3. portions of the ± 1.019 acre undeveloped area on the Subject Property that are not being developed or used for staging areas will be landscaped and maintained in an aesthetically pleasing manner.
- Neon, gas, flashing, animated, sound emitting or rotating signs are prohibited. 4.
- It is understood that the architectural style of the building proposed for the ± 1.019 acre 5. undeveloped portion of the Subject Property has not been finalized at this stage, however, the quality of construction, pedestrian orientation and general feel of the development shall be substantially similar to that depicted in the artist rendering attached hereto. The facades of the building may include natural stone, cast stone, precast, limestone stucco, EIFS, pre-fabricated metal or cementitious panels, or brick with aluminum framing. Further, the facade treatment for the parking deck shall be stucco and/or EIFS.
- Developer will plant ten 10 12 foot high screening evergreen trees at the northern 6. boundary of the undeveloped portion of the Subject Property using some combination of the following: Cryptomeria, Nellie R. Stevens (Holly), and Magnolia.
- The trash facility on the undeveloped portion of the Subject Property will be located in an 7. enclosed structure.
- The exterior color palette of the structure(s) on the undeveloped portion of the Subject 8. Property will be limited to earth tones.
- Exhaust fans for the parking garage on the undeveloped portion of the Subject Property 9. will not face north towards the existing townhomes.



LIT\1042551.3



The Honorable Vernon Jones Chief Executive Officer **DeKalb County Planning & Development**

<u>Department</u> 330 Ponce De Leon Avenue, Suite 500 Decatur, GA 30030 (404)371-2155 or (404)371-2813 (Fax)



Patrick Ejike Director

ZONING ANALYSIS

Case No:	Z-08-14805	Agenda #:N-9		
Location / Address: Parcel - ID:	The north side of Crown Poin Parkway approximately 169 for the northwest corner of Crow Parkway and Ridgeview Road 18-349-01-003	eet from n Pointe	District: 1 Super District: 6	
) (Office Commercial De		
Request:	To rezone property from OCF Institutional) to allow develop	•		
Property Owner:	Crown Pointe Land; Partners Llc			
Applicant / Agent:	Crown Pointe Land Partners, Llc, C/O Smith, Gambrell & Russell Llp			
Acreage:	5.2			
Existing Land Use:	The subject property is currently undeveloped and vacant.			
Surrounding Properties:	To the north, northeast, and northwest, multifamily residential; to the east, a DeKalb County fire station; to the southeast, south, and southwest, retail; to the west, offices.			
Adjacent Zoning:	North: OCR South: OCR	East: O-I West: O-I		
North-East: O-I North-West: O-I South-East: OCR South-West: O-I				
Comprehensive Plan:	Regional Center	Consistent Incor	nsistent	
Proposed Density Acre:	/ 100,685sf (Tract II)	Existing Density / Acre:	0 (Tract II)	
Proposed Units / Square ft:	88 (Tract I)	Existing Units / Square ft:	88 (Tract I)	
Proposed Lot Coverage:	29	Existing Lot Coveraç	25	

Zoning History

The subject property is a 5.2-acre portion of a 23.6-acre tract that was rezoned to O-I (Office-Institutional) in 1983 for development of a mixed office, hotel, bank, and retail development (CZ-83149). The subject property was rezoned to OCR in 2004 (CZ-04093). In 2006, a multifamily development was constructed on a 4.19-acre portion of the subject property (Tract I). In 2007, the applicant proposed to construct a hotel on the remaining 1.01-acre portion (Tract II), and requested a special land use permit to exceed the maximum allowed building height (SLUP-07-14033). However, the property did not meet the 10-acre minimum for a hotel in an OCR district. The Board of Commissioners held the SLUP, allowing the applicant time to apply for the rezoning that is under consideration in this staff analysis.

Planning and Development Department Recommendation:

DENIAL: The applicant has not provided the required property owner authorization from the condominium owners who have purchased property in the multifamily development on Tract I of the subject property, as requested by Staff. Instead, the applicant provided authorization by Crown Pointe Realty Partners, which is the developer of the property and interim controller of the condominimum association. Therefore, Staff recommends that the application be "Denied".

SITE ANALYSIS

The subject property is a 5.2-acre parcel comprised of two abutting tracts. Tract I, the northern portion of the property, has 4.19 acres. Access to Tract I is from Ridgeview Road, located 169 feet to the east. An 88-unit, 4-story multi-family development with swimming pool, "Georgetown at Perimeter Walk", is under construction on this tract and nearly complete. Tract II has 1.019 acres, fronts on Crown Pointe Parkway, and is undeveloped. The topography of the both tracts is level. One mature tree is growing on Tract II, next to the sidewalk that extends along the front of the site.

The Crown Pointe Office Park is located on the adjoining property to the west, and includes an office building that exceeds 30 stories. A DeKalb County fire station is located on the adjoining property to the east. Multifamily residential development is located to the north.

PROJECT ANALYSIS

The applicant requests to rezone property from OCR (Office Commercial Residential) to O-I (Office-Institutional) to allow construction of a six (6)-story, 120-room hotel on Tract II. The footprint of the hotel structure would be 20,137 square feet so that, at six stories, the total square footage of the hotel is calculated to be approximately 120,822 square feet.

The submitted site plan indicates that the hotel faces Crown Pointe Parkway and has a pedestrian entrance from a new, 6-foot wide sidewalk that is proposed to be constructed along the Parkway. It also has a circular vehicular drop-off on its west side that extends from the existing driveway that serves the Crown Pointe Office Park. The hotel would contain underground parking, which would be accessed from a separate curb cut, also from the existing office park driveway. The conceptual landscape plan shows a 6-foot wide landscape strip with street trees between the Crown Pointe Parkway curb and the proposed new sidewalk. The applicant indicates that the landscape strip could be dedicated as a bicycle lane easement when the Perimeter CID plan for bike lanes on streets such as Crown Pointe Parkway is implemented.

The hotel footprint encroaches into the front, rear, and side yard setbacks. The applicant has filed an application for variances from the setback requirements.

CONDITIONS REQUESTED BY APPLICANT

The applicant has not requested any conditions.

ZONING ANALYSIS

The purpose and intent of the OCR district is:

(a) To provide for economic development with in county through redevelopment of parcels of land which have been used in the past for commercial and light industrial uses but which have become obsolete and now offer an opportunity for establishing new mixed use developments of medium intensity which consist of a combination of office, commercial, and residential uses;

(b) To promote redevelopment and new development in an environment which is pedestrian-oriented and which provides job opportunities and shopping facilities within the same complex in which multifamily housing is located and thereby reduces dependence on the automobiles; and

(c) To encourage the conversion of vacant commercial and industrial buildings into residential dwelling units.

The purpose and intent of the O-I district is:

(a) To provide convenient areas within the county for the location of office and institutional uses which are necessary for the residents and business and professional practitioners with the County;

(b) To provide locations for the development of cultural, recreational, educational, and health service facilities for the County.

The zoning proposal is suitable at the subject location, given the use of adjoining and surrounding property. The proposed hotel would complement the office and residential uses on the other portions of the Crown Pointe property. Although the 1983 mixed-use development envisioned retail uses for the hotel site,

subsequent development in the Perimeter Regional Center has resulted in a concentration of retail land uses to the south of the subject property, within walking distance of the residences that are nearing completion on Tract I. Construction of a streetscaped sidewalk in front of the hotel and extending along Ridgeview Road will make it convenient for residents to walk to retail uses at and around Perimeter Mall. By replacing the originally-proposed retail uses with a hotel, the applicant has presented a proposal that reflects the current real estate market and, at the same time, results in a combination of land uses that is consistent with the original concept of the project as a mixed-use development.

LAND USE PLAN CONSISTENCY

The property is located within the Perimeter Community Improvement District (CID) and the Perimeter Livable Communities Initiative (LCI) study area, and is designated as a Regional Center in the DeKalb County 2025 Comprehensive Plan. The subject property and all the surrounding properties are designated as part of the Perimeter Regional Center (RC). The Perimeter RC has a high-intensity concentration of offices and commercial (primarily retail) land uses. Several major hospitals are located nearby. The market area for commercial and service land uses is the wider region. As a major employment center in the County, Perimeter has high volumes of vehicular traffic, particularly during peak hours. The nearest mass transit station is located 2 blocks southwest of Perimeter Mall, and the line does not extend as far north as the subject property.

The proposed use is consistent with the policies of the Comprehensive Plan, which encourage a mixture of land uses within regional activity centers. In Chapter 5 Section 4-13, the Plan states the following policies in support of the proposal: "Create compact mixed use districts and reduce automobile dependency and travel to obtain basic services." (LUP2) and "Reinforce and promote existing and the new development of mixed use activity centers that serve a regional market." (LUP3)

ACCESS AND CIRCULATION

The subject property has 113 feet of frontage on the north side of Crown Pointe Parkway. The site plan indicates that vehicular access to the hotel is provided in the form of a circular drop-off driveway that extends from the existing Crown Pointe Office Park driveway, which runs along the shared property line of the two properties on the west side of the project site. Access to underground parking is shown via a separate curb cut, also from this driveway. Pedestrian access is provided by a sidewalk entrance from Crown Pointe Parkway.

NOISE IMPACT

The proposed hotel is not expected to generate objectionable levels of noise.

DEVELOPMENT ANALYSIS

-- ENVIRONMENTAL CONSERVATION: If the proposed rezoning is approved, civil engineering plans will be reviewed for compliance with County regulations and best practices regarding grading, vegetation, erosion control, and sedimentation control.

-- FLOODPLAINS AND WETLANDS: The site is not located in a floodplain or wetland.

-- TREE PROTECTION: Removal of the tree that is growing at the front of the site must comply with the DeKalb County regulations regarding tree preservation and replacement contained in Section 14-39, Tree Protection.

-- STORMWATER MANAGEMENT: Where appropriate, permanent easements must be dedicated to the County for operation and maintenance of the public storm drainage facilities. All issues of non-compliance with State and County storm drainage design standards must be mitigated.

-- FIRE SAFETY: Location of all new and existing fire hydrants should be shown on construction drawings submitted for permitting. Fire line connections should be placed away from the building.

-- TRANSPORTATION: Emergency access to the property appears to be satisfactory.

-- PARKING: At a ratio of 1.25 spaces for each unit, 150 spaces are required. For permitting, a plan of the underground parking level must be provided to show circulation pattern and handicap spaces.

DEKALB COUNTY PUBLIC WORKS DEPARTMENT

TRAFFIC: Crown Pointe Parkway appears to have sufficient capacity to accommodate the traffic expected to be generated by the proposed hotel.

Category:		, , , ,		
Street Name:	Crown Pointe Par	kway	Ridgeview Road	
Existing Numb Lanes:	per of	4	2	0
Trips Generated:	Existing Zoning:		TPD Proposed Zoning:	TP D
WATER: Size of main s property:	erving Standard.			
SEWER:				
Outfall Serving Project:	g Nancy Creek			
Is Sewer adjac	cent to this property?	Y		
Treatment Plant:	R.M. Clayton WWTP			
WASTE GEN	ERATION IF RESIDEN	TIAL:		

DRAINAGE:

Percentage of this property covered None.

by IRF:

COUNTY DEPARTMENT DIVISION COMMENTS OR RECOMMENDATIONS DIVISION OF ENVIRONMENTAL HEALTH:

Prior to construction start, the Division of Environmental Health must approve any food service operation in the hotel.

The proposed sidewalk is consistent with the standard recommendation by the Division of Environmental Health to continue any pre-existing sidewalk network.

Radon resistant construction is recommended because DeKalb County is classified as a Zone 1 Radon County.

DEKALB COUNTY BOARD OF EDUCATION SCHOOL:

	High School	Middle School	Elementary School
Name of School:	Dunwoody	Peachtree	Chestnut
Recommended	1386	1224	476
Capacity:			
Latest	1278	1061	525
Enrollments:			
Student Generated by Existing	19	14	29
Zoning:			

Section 27-832 of the Zoning Ordinance, "Standards and factors governing review of proposed amendments to official zoning map" states that the following standards and factors are found to be relevant to the exercise of

the county's zoning powers and shall govern the review of all proposed amendments to the zoning maps:

A. Whether the zoning proposal is in conformity with the policy and intent of the comprehensive plan:

The proposed use is consistent with the policies of the Comprehensive Plan, which encourages a mixture of land uses within regional activity centers. In Chapter 5 Section 4-13, the Plan states the following policies in support of the proposal: "Create compact mixed use districts and reduce automobile dependency and travel to obtain basic services." (LUP2) and "Reinforce and promote existing and the new development of mixed use activity centers that serve a regional market." (LUP3)

B. Whether the zoning proposal will permit a use that is suitable in view of the use and development of adjacent and nearby properties:

The zoning proposal is suitable. The proposed hotel would complement the office and residential uses on the other, adjoining portions of the Crown Pointe property. Although the 1983 mixed-use development envisioned retail uses for the hotel site, subsequent development in the Perimeter Regional Center has resulted in a concentration of retail land uses to the south of the subject property, within walking distance of the residences that are nearing completion on Tract I. Construction of a streetscaped sidewalk in front of the hotel and extending along Ridgeview Road will make it convenient for residents to walk to retail uses at and around Perimeter Mall. By replacing the originally-proposed retail uses with a hotel, the applicant has presented a proposal that reflects the current real estate market and, at the same time, results in a combination of land uses that is consistent with the original concept of the project as a mixed-use development.

C. Whether the property to be affected by zoning proposal has a reasonable economic use as currently zoned:

The property has economic use for a variety of uses that are permitted under its current OCR classification.

D. Whether the zoning proposal will adversely affect the existing use or usability of adjacent or nearby property:

The proposed hotel might cast shadows on the Georgetown at Perimeter Walk residential development that is nearing completion on Tract I, to the north. However, it is expected that purchasers of units in the Georgetown development are and would continue to be fully aware of this issue, since a sign depicting a high-rise development has been posted on the hotel site for some time, and a savvy buyer is not likely to fail to notice that the site is vacant and ripe for development. No adverse impacts are expected on adjoining properties to the east and west.

E. Whether the property to be affected by the zoning proposal has a reasonable economic use as currently zoned:

See item c., above.

F. Whether there are other existing or changing conditions affecting the use and development of the property, which give supporting grounds for either approval or disapproval of the zoning proposal:

In view of the concentration of retail uses that have been developed since 1983 on properties to the south, in and around Perimenter Mall, it appears that the site is more suitable for a hotel than retail land uses.

G. Whether the zoning proposal will adversely affect historic building, sites, districts, or archaeological resources:

Because there are no historic buildings, sites, districts, or archaeological resources on the subject property, this standard is not applicable.

H. Whether the zoning proposal will result in a use which will or could cause an excessive or burdensome use of existing streets, transportation facilities, utilities, or schools:

The proposed hotel is not expected to have an impact on the public school system. A shuttle between the nearby Dunwoody MARTA station and the hotel could mitigate vehicular traffic by guests who are traveling between the hotel and the Atlanta airport, as recommended in the zoning conditions. The impact on the water and sewer system and other utilities will be evaluated at a later stage of the permitting process.

PLANNING AND DEVELOPMENT DEPARTMENT RECOMMENDATION:

DENIAL: The applicant has not provided the required property owner authorization from the condominium owners who have purchased property in the multifamily development on Tract I of the subject property, as requested by Staff. Instead, the applicant provided authorization by Crown Pointe Realty Partners, which is the developer of the property and interim controller of the condominimum association. Therefore, Staff recommends that the application be "Denied".

ATTACHMENTS:

Zoning Analysis Letter of Intent Site Plan Zoning Map Land Use Map Pictometry DeKalb County Planning & Development Department



Vernon Jones **Chief Executive Officer**

Patrick	Ejike
Directo	r



APPLICATION TO AMEND OFFICIAL ZONING MAP Z-08-14805 OF DEKALB COUNTY, GEORGIA

		MAY 0 8 2008		Z/CZ No Filing Fee:	
Date R	eceived:		_ Application No.:	<i></i>	
Applica	int: <u>Crown P</u>	ointe Land Partners	LLC E-Mail:	djwebb@sgrlaw.com	
Applica	c/o Smith, Gambrell & Russell, LLP Applicant Mailing Address: 1230 Peachtree St., N.E., Atlanta, Georgia 30309				
Applica		815-3620		404-685-6920	
******** Owner	Owner(s): Crown Pointe Land Partners LLC E-Mail: (If more than one owner, attach as Exhibit "A")				
	s Mailing Address 5 Peachtree Rd		ta, Georgia 3032	6	
Owner	s) Phone: <u>404</u>	-591-2900	Fax:	404-591-2901	
Addres	s/Location of Sub	ject Property: 1274 Cr	own Pointe Pkwy.	<u>/ Ridgeview_Ray</u>	
District	(s): <u>18</u> I	and Lot(s):349	Block:01	Parcel(s:003	
Acreag	e: <u>5.2</u>	Con	nmission District(s):	1/6	
Presen	t Zoning Category	/:OCR	Proposed Zonii	ng Category: <u>0-1</u>	
Presen	t Land Use Categ	ory: <u>Towncenter</u>	*****	*****	*****
		PLEASE READ THE	FOLLOWING BEFO	RE SIGNING	
attachr	nents and filing for		achments. An applic	artment accepts it. It must inc ation, which lacks any of the apted.	
<u>must</u> b Have y	<u>Disclosure of Campaign Contributions</u> In accordance with the Conflict of Interest in Zoning Act, O.C.G.A., Chapter 36-67A, the following question <u>must</u> be answered: Have you the applicant made \$250 or more in campaign contributions to a local government official withi two years immediately preceding the filling of this application? YesX_No				
If the answer is yes, you must file a disclosure report with the governing authority of Dekalb County showing; 1. The name and official position of the local government official to whom the campaign contribution was made. 2. The dollar amount and description of each campaign contribution made during the two years					
	immediatel	y preceding the filing of t	his application and the	he date of each such contributi	ion.
CEORGIA MARCH 16, 200 WETT CUIN	and the Board of	iled within 10 days after Commissioners, Dekalb	the application is firs County, 1300 Comm	t filed and muse be submitted t serce Drive, Decatur Ga, 3003	to the 30.
GEORGIA	xy= 16/12		SIGNATURE C	FAPPLICANT / DATE	/
PUBLIC CUI	ATION DATE / SI	330 West Ponce de Leon A Voice (404) 32	ve, Suite 500, Decatur, C 71-2155 Fax (404) 371.28 dekalb.ga.us/planning		
adminimum.			-103-		

July 1, 2008

#L.2.

Mr. Kevin Hunter Zoning Administrator Dekalb County Planning and Development Department 330 West Ponce de Leon Avenue Decatur, Georgia 300303

RE: Rezoning Application for Crown Pointe Land Partners at Crown Pointe Parkway and Ridgeview Road, Dekalb County, Georgia

Dear Mr. Hunter:

I am writing this letter to accompany Crown Pointe Land Partners' (a subsidiary of Atlantic Realty Partners) ("CPLP") application for rezoning from OCR to O&I for ± 5.2 acres of land located in Land Lot 349, 18th District, Dekalb County, Crown Pointe Parkway at Ridgeview Road. In 2005, Atlantic Realty Partners and Crown Pointe Realty Partners, LLC (another subsidiary of Atlantic Realty Partners) had the same property rezoned from O&I to OCR. From that rezoning, Crown Pointe Realty Partners built 88 residential condominium units known as the Georgetown at Perimeter Walk Condominium on one half of the parcel of property. CPLP desires to rezone the entire property in order to build a hotel on the adjacent parcel to the residential condominium. Because the property was initially zoned as one parcel, the property is being rezoned as one parcel.

Crown Pointe Realty Partners is the Declarant of the residential condominium, and as such is in control of the Condominium Association (the "Association"). I am writing this letter as the drafter of the condominium documents which were prepared for the residential condominium, and at the request of the Declarant. The Bylaws of the Association provide that "the affairs of the Association shall be governed by a Board of Directors. During the Declarant Control Period, (which is still ongoing), the Board of Directors shall be composed of one or more persons to be appointed by the Declarant. After the Declarant Control Period, the Board of Directors shall be composed of three (3) persons who shall be elected by Majority vote of all Owners." On behalf of the Declarant, the Declaration of Condominium for Georgetown at Perimeter Walk Condominium was recorded in Deed Book 19568, Page 446, Dekalb County, Georgia records. The Declaration provides that "the Declarant [while] in control of the Board of Directors, without the necessity of a vote from the owners, may amend this Declaration to comply with any applicable state, city or federal law...."

The Declaration and Bylaws give the Declarant the right to control the Board of Directors and comply with requests from governmental authorities. Since the Declarant is in

Atlanta 404.255.6900 5775-C Peachtree-Dunwoody Rd Suite 150 Atlanta, Georgia 30342 Fax: 404.843.2317 With offices in

Atlanta, Georgia Washington, D.C. Charlotte, North Carolina July 1, 2008 Page 2

control of this Board of Directors and has the ability to make amendments and respond to requests from county authorities on behalf of the Association, the Declarant has the authority to respond to the Dekalb County Planning and Development Department on behalf of the Condominium homeowners.

If you need any further information from me, please do not hesitate to contact me.

Very truly yours,

MORRIS, MANNING & MARTIN, LLP

RebuPhiller

Robin Phillips, Esquire

cc: Dennis Webb Ben Curran

RECEIVED

JUN 17 2008

DEKALB COUNTY PLANNING DEPARTMENT

AMENDED STATEMENT OF INTENT

and

Other Material Required by DeKalb County Zoning Ordinance

for the

Rezoning Application

of

CROWN POINTE LAND PARTNERS, LLC

For

± 5.2 Acres of Land located in Land Lot 349, 18th District, DeKalb County Crown Pointe Parkway/Ridgeview Road

Submitted for Applicant by:

Kathryn M. Zickert Dennis J. Webb, Jr. Smith, Gambrell & Russell, LLP Promenade II Suite 3100 1230 Peachtree Street, NE Atlanta, Georgia 30309 404-815-3500

I. INTRODUCTION

This Application seeks to rezone \pm 5.2 acres located on Crown Pointe Parkway in Land Lot 349 in the 18th District of DeKalb County (the "Subject Property") from OCR (Office-Commercial-Retail)(Conditional) to O-I (Office-Institutional)(Conditional). \pm 1.019 acres of the Subject Property currently is vacant. The remainder houses an 88 unit, multi-family dwelling, consisting of 11 buildings of 4-stories each.

The Applicant plans to develop a six-story hotel on the vacant portion of the Subject Property. The hotel will contain approximately 120 rooms and sit atop a 1.5 story parking garage (which is included in the six-story height calculation). The Applicant constructed the multi-family dwelling in or about 2006 and plans to leave it as is. The development is intended to take advantage of the fact that it is within walking distance of significant restaurant, retail and office uses, including Perimeter Mall, Perimeter Place, Perimeter Center (North), Park Place (East/Southeast) and Perimeter Station (West).

The Applicant made a previous attempt to seek approval to construct the referenced hotel. In or about September 2007, the Applicant filed an application for a Special Land Use Permit to permit development of a six-story hotel on the OCR zoned property (SLUP 14033). In support, the Applicant argued that the \pm 1.019 acres on which the hotel was to be constructed was part of a larger planned development of offices, a hotel, a bank and a restaurant totaling \pm 23.6 acres and originally rezoned in 1983 (see CZ 83149). Because the Subject Property was originally was intended to be developed as part of the \pm 23.6 acre planned development and physically was located amidst that development, the Applicant maintained that the County should consider the Subject Property as "located within a mixed-use development encompassing a minimum of ten (10) acres of land area" as required by the OCR ordinance at 27-538(g)(1).

-107-

2

#L.2.

The Applicant met with County Staff (including the Planning Director and Zoning Administrator) to discuss the SLUP application on several occasions. Ultimately, the Applicant agreed with the Staff to defer the SLUP application and file an application to rezone the Subject Property to the O-I category, as requested herein. The SLUP application was left pending to allow the building height requested once the Subject Property is rezoned. It also will be timely amended to allow the high-rise multi-family development currently on the Subject Property.

The Applicant submits this document as a Statement of Intent with regard to this Application, a preservation of the Applicant's constitutional rights, and a Written Justification for the Application as required by the DeKalb County Zoning Ordinance, § 27-832. This document also is intended to address and substantiate the requisite responses to the state "Steinberg Act" O.C.G.A. § 36-67-1 et seq. A Site Plan has been filed contemporaneously with the Application, along with the other required materials.

II. HISTORY

The Subject Property was rezoned to OCR on or about September 29, 2004 (CZ-04093). In or about 2005, a SLUP was granted allowing building heights on the Subject Property up to 4 stories (SLUP-04037) and variances granted to reduce the front and rear yard setbacks and the transitional buffer (A-04186). The Comprehensive Land Use Plan designates the Subject Property as "Regional Center". \pm 1.019 acres of the Subject Property is vacant. The remainder houses an 88 unit, multi-family dwelling, consisting of 11 buildings of 4-stories each.

III. IMPACT ANALYSIS

A. The Zoning Proposal is in Conformity with the Policy and Intent of the Comprehensive Plan.

The Subject Property is located in the Regional Center Comprehensive Land Use Plan category, which allows for the development proposed. The Subject Property also adjoins other

property located in the Regional Center category, with intensely developed hotel, multi-family residential, commercial, and mixed-use centers. This request is entirely consistent with this category, as well as with policies which encourage the development of living/working nodes.

The project at issue represents a consistent use commensurate with other existing uses on adjacent and nearby sites, in an area which is convenient to many different types of residential uses, hotel, shopping and office uses. The proposed use therefore is suitable <u>vis-à-vis</u> the policies of the County's Comprehensive Plan.

In summary, the proposed development serves to implement specific goals, objectives and policies of the County's Land Use Plan.

B. The Proposed Rezoning Permits Use that is Suitable in View of the Use and Development of Adjacent and Nearby Property.

The Subject Property is in the center of the Perimeter Mall commercial district and is located at the intersection of Crown Pointe Parkway and Ridgeview Road. Development patterns in the area are entirely consistent with the proposed use for this tract. The Subject Property is located within walking distance of Perimeter Mall, a large parcel zoned C-1. Further, it is surrounded by a variety of commercial, hotel, office and residential uses. Notably, it is located adjacent to Perimeter Place, a mixed use development with residential and commercial uses. It also is within walking distance of a number of other office, retail and commercial centers, including Perimeter Center (North), Park Place (East/Southeast) and Perimeter Station (West).

The Applicant also notes that in conjunction with this rezoning application it has filed an application seeking variances to the front yard, rear yard and side yard setbacks because the Subject Property is located in the "urban" core of Perimeter Center. The variances will advance the stated goal of the Perimeter Center Community Improvement District (CID) of bringing

4

#L.2.

development closer to the street, creating a pedestrian friendly, less transit oriented area. The variances are in no way inconsistent with the character of adjacent and other area properties. In fact, developments in the area have been encouraged to reduce required setbacks and have routinely been granted variances for this purpose.

C. The Parcel Does Not Have a Reasonable Economic Use as Presently Zoned.

As owner of the property, the Applicant respectfully submits that the current zoning classification of and rules relative to the Subject Property owner's right to use the Property established in the DeKalb County Zoning Ordinance, to the extent they prohibit this use, constitute an arbitrary, irrational abuse of discretion and unreasonable use of the zoning power because they bear no substantial relationship to the public health, safety, morality or general welfare of the public and substantially harm the property's owners in violation of the due process and equal protection rights of the property owner guaranteed by the Fifth Amendment and Fourteenth Amendment of the Constitution of the United States, and Article I, Section I, Paragraph I and Article I, Section III, Paragraph I of the Constitution of the Fifth Amendment and Fourteenth Amendment of the Constitution of the United States, and Article I, Section I, Paragraph I and Article I, Section III, Paragraph I of the Constitution of the Fifth Amendment and Fourteenth Amendment of the Constitution of the United States, and Article I, Section I, Paragraph I and Article I, Section III, Paragraph I of the Constitution of the Fifth Amendment and Fourteenth Amendment of the Constitution of the United States, and Article I, Section I, Paragraph I and Article I, Section III, Paragraph I of the Constitution of the Fifth Amendment and Fourteenth Amendment of the Constitution of the United States, and Article I, Section I, Paragraph I and Article I, Section III, Paragraph I of the Constitution of the State of Georgia.

The Applicant respectfully submits that the Board of Commissioners' failure to approve the requested Special Land Use Permit would be unconstitutional and would discriminate in an arbitrary, capricious and unreasonable manner between the Property owner and owners of similarly situated property in violation of Article I, Section III, Paragraph I of the Constitution of the State of Georgia and the Equal Protection Clause of the Fourteenth Amendment of the Constitution of the United States.

5 -110A refusal to allow the use in question would be unjustified from a fact-based standpoint and instead would result only from constituent opposition, which would be an unlawful delegation of authority in violation of Article IX, Section II, Paragraph IV of the Georgia Constitution.

A refusal to allow the use in question would be invalid inasmuch as it would be denied pursuant to an ordinance which is not in compliance with the Zoning Procedures Law, O.C.G.A. § 36-66-1 et seq., due to the manner in which the Ordinance as a whole and its map(s) have been adopted.

D. The Proposed Rezoning will not Adversely Affect the Existing Use or Usability of Adjacent or Nearby Property.

The Subject Property is located amidst a densely developed area of commercial, office, hotel and residential uses. To ensure compatibility with those uses, the Applicant has reviewed the planning files of DeKalb County and conditions will be imposed which reflect typical requirements for similar area rezonings. Additionally, the Applicant has met several times with the Dunwoody Homeowners Association to review the proposed development and anticipates negotiating a set of conditions with it as well. It bears noting, however, that the Dunwoody Homeowners Association expressed its support for the previous SLUP application (SLUP 14033)--which sought the same hotel this application contemplates—in writing to the County.

The primary goal of land use planning is to eliminate or minimize the potential adverse effect of the dissimilar uses of adjacent tracts of land by establishing a harmonious transition between them. The traditional method of achieving this goal is through both "off-site" and "onsite" transition. Off-site transition consists of avoiding the placement of dissimilar uses next to each other by placing uses of intermediate density between them. On-site transition, which might either supplement or replace off-site transition, consists of measures imposed on or

-111-

adjacent to the more intensive use to protect neighborhoods from adverse effects. Thus, this method of land use planning includes measures such as maintenance of buffers; walls, fences or berms; lighting control; noise control; aesthetic control; limitations on building location and orientation; location of or restrictions upon accessory uses; and prohibition of certain uses or hours of use normally permitted for that district. Several of these devices have been utilized in this application.

E. The Parcel Does Not Have a Reasonable Economic Use as Currently Zoned. See Section C above.

F. Other Existing or Changing Conditions Affecting the Use and Development of the Property.

The Subject Property is in the center of Perimeter Center, an area of expanding office, commercial, retail and residential development. Located off of the important Crown Pointe Parkway, the Subject Property is ideally located to take advantage of the area's urban live/work/play environment. Undoubtedly, it will reduce the need for residents and hotel guests to come to or leave Perimeter Center by automobile. It also will develop a vacant parcel.

The proposed use is completely suitable in light of its adjacent and nearby developments and uses. Moreover, the Comprehensive Land Use Plan expressly supports an appropriate mix of uses within easy commuting distance of expanded employment centers. This mix is especially important in the Perimeter Center area where market factors and location economics encourage co-location of new development near the existing nodes.

The zoning requested here conforms to the ideals and spirit of the revised DeKalb County Zoning Ordinance while developing a practical, useful and marketable development that will redevelop the Subject Property into an asset for the immediate area and the county as a whole.

G. The Zoning Proposal will not Adversely Affect Historic Buildings, Sites, Districts, or Archaeological Resources.

Applicant know of no such historic or archaeological resources on or around the Subject Property.

H. Adequacy of the Public Street on which the Use is Proposed to be Located and Whether or Not There is Sufficient Traffic-Carrying Capacity for the Use Proposed So as Not to Unduly Increase Traffic and Create Congestion in the Area.

As alluded to above, ± 4 acres of the hotel on the Subject Property already has been developed with 88 multi-family units. The current zoning proposal will not increase the traffic generated by this element of the development in any way. Further, the Subject Property already is zoned OCR, so the proposed zoning should have no more or less effect on traffic than the current zoning.

The primary ingress/egress for the Subject Property is provided on Crown Pointe Parkway with ready access to Perimeter Center West. This roadway has been adequately handling traffic since at least 1991. Notably, traffic counts have revealed a fairly stable number of vehicles using the nearest major thoroughfare (Ashford-Dunwoody Road) over the past 10 years, despite the increases in commercial, residential and office development in the Perimeter Center area.

According to the ITE Trip Generation Manual (Seventh Edition), the hotel on the Subject Property, at full capacity, will generate 67 trips in the a.m. peaks and 68 in the p.m. peak hours. The roadways in the area are sufficient to handle this modest load. Additionally, it should be noted that a primary goal of this development is to provide hotel space within walking distance of MARTA and the considerable office space in the area allowing the business traveler to visit the area without the need for a car.

The site is served by an existing water main on Perimeter Center West and the R.M. Clayton W.T.F., both of which have sufficient capacity to handle the additional use. All other services, facilities and utilities are also available to serve the use contemplated.

IV. CONCLUSION

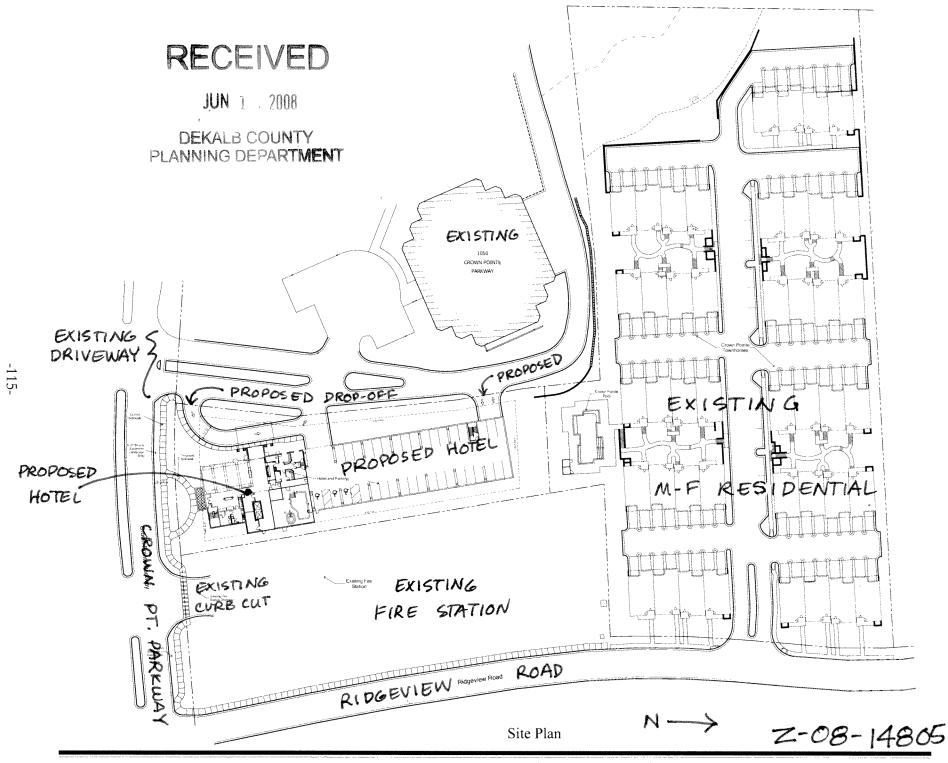
For the foregoing reasons, the Applicant respectfully requests that the Special Land Use Permit at issue be approved. The Applicant also invites and welcomes any comments from Staff or other officials of DeKalb County so that such recommendations or input might be incorporated as conditions of approval of this Application.

This $\frac{1}{2}$ day of June, 2008.

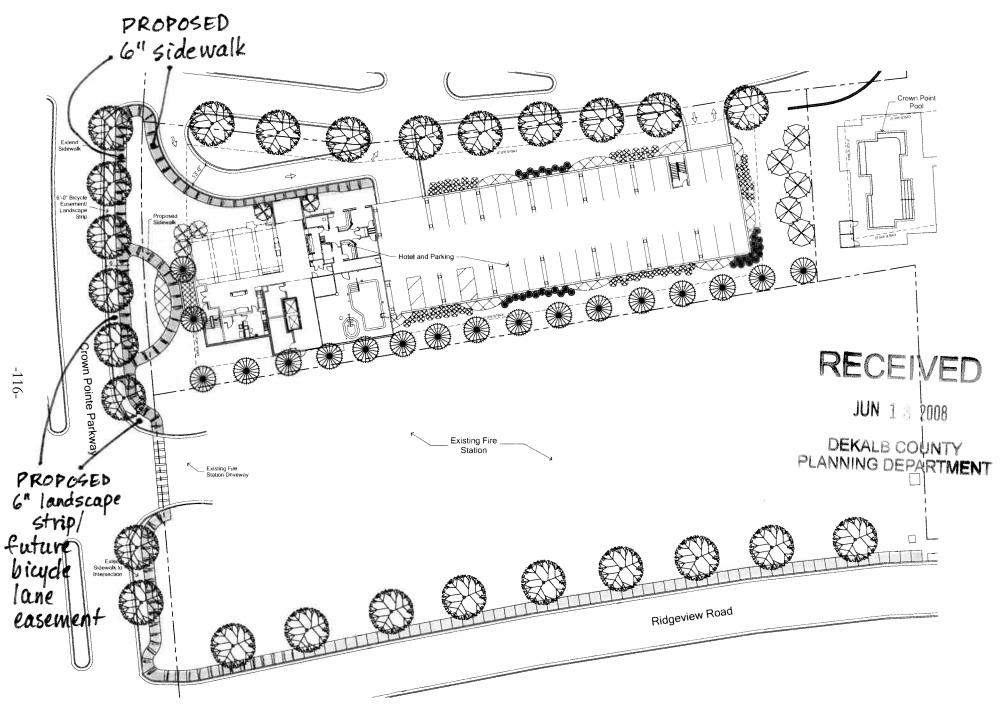
Respectfully subfmitted.

Kathryn M. Zicker Dennis J. Webb, Jr.

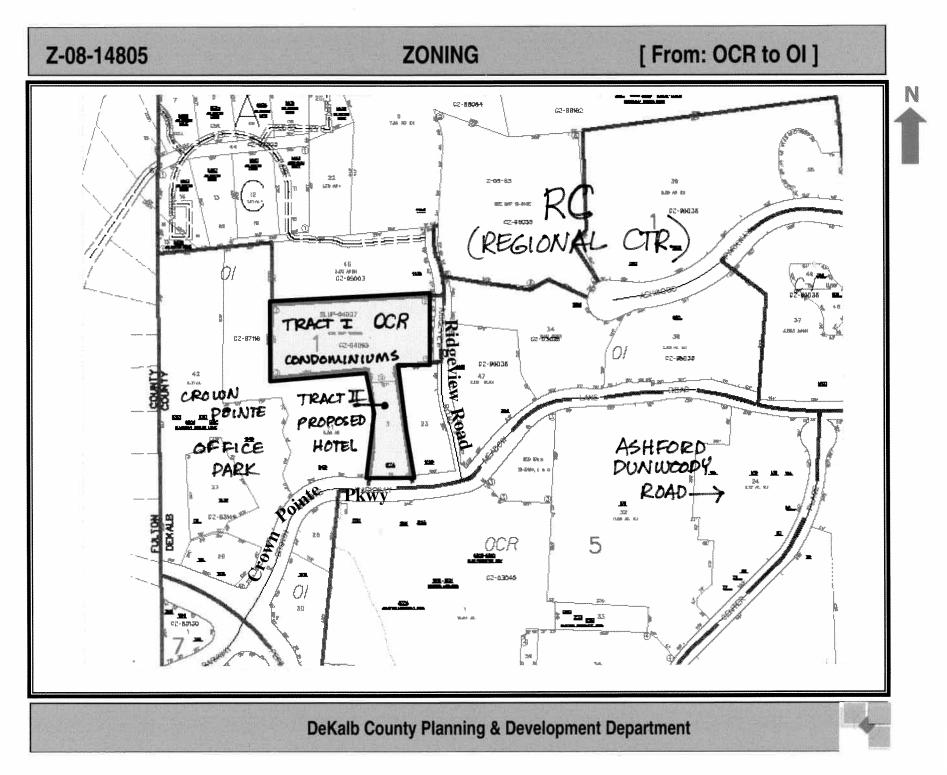
Attorneys For Applicant



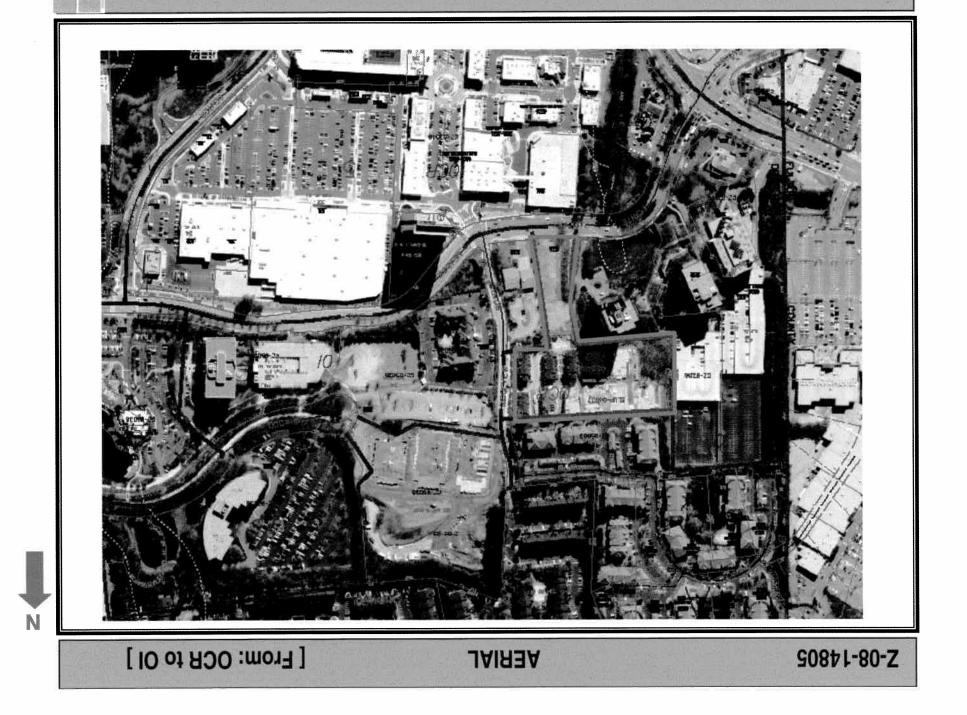
Cuarra Dainta Ilatal



2-08-14805



#L.2.



DeKalb County Planning & Development Department

CITY OF DUNWOODY May 13, 2014 PLANNING COMMISSION MINUTES

The Planning Commission of the City of Dunwoody held a Meeting on May 13, 2014 at 7:00 PM. The meeting was held in the City of Dunwoody City Hall, 41 Perimeter Center East, Dunwoody, Georgia 30346. Present for the meeting were the following:

- Voting Members:Kirk Anders, Commission Member
Bob Dallas, Commission Member
Tom Dwyer, Commission Member
Bill Grossman, Commission Member
Renate Herod, Commission Member
Paul Player, Commission Member
Heyward Wescott, Commission MemberAlso Present:Steve Foote, Community Development Dir
- Also Present: Steve Foote, Community Development Director Rebecca Keefer, City Planner Christie Berkowitz, Planning Coordinator
- A. <u>CALL TO ORDER</u>
- B. <u>ROLL CALL</u>

All members were present.

- C. <u>MINUTES</u>
 - 1. Approval of Meeting Minutes from March 11, 2014 Planning Commission Meeting.

Commission Member Bob Dallas motioned to approve. Commission Member Heyward Wescott seconded.

The motion was voted and passed (7 - 0).

- D. ORGANIZATIONAL AND PROCEDURAL ITEMS
 - 1. Nominations for Planning Commission Chairman and Vice Chairman.

Commission Member Bill Grossman nominated Bob Dallas for Chairman. Commission Member Tom Dwyer seconded.

The motion was voted and passed (7 - 0).

Commission Member Bob Dallas nominated Bill Grossman for Vice Chairman. Commission Member Renate Herod seconded.

The motion was voted and passed (7 - 0).

- E. <u>UNFINISHED BUSINESS</u>
- F. <u>NEW BUSINESS</u>

 RZ 14-061: Pursuant to the City of Dunwoody Zoning Ordinance, applicant, Marian C. Adeimy, on behalf of NitNeil Partners, LLC, seeks permission to rezone property currently zoned Office-Institution Conditional (O-Ic) to Office-Distribution (OD) to allow for a change of previously approved use. The subject property is located at 1274 Crown Pointe Parkway, Dunwoody, GA 30338. The tax parcel is 18 349 01 003.

Rebecca introduced the application and recommended approval with the submitted conditions by the applicant.

Bob Dallas opened the Public Hearing.

Marian Adeimy, attorney for the developer, spoke in favor of the request. She presented notebooks of information to the Commission and highlighted the contents therein.

No one spoke in opposition.

Bob Dallas closed the Public Hearing.

Members of the Commission discussed the following information: the recommendation by staff, possibility of using the building for other uses, variances being requested, limitation of 18-wheelers, signage, building materials, landscaping, 'appropriate' use of the property, and business operations.

City staff, the attorney, and Nitesh Sapra (one of the developers) addressed their questions, comments, and concerns.

Commission Member Tom Dwyer motioned to approve with 15 conditions. Commission Member Heyward Wescott seconded.

The motion was voted and passed (4 - 3). Bob Dallas, Bill Grossman, and Paul Player dissented.

 RZ 14-062: Pursuant to the City of Dunwoody Zoning Ordinance, applicant, HDP Acquisitions, LLC c/o Hotel Development Partners, LLC, seeks permission to rezone property currently zoned Pedestrian Community Conditional (PC-3c) and Local Commercial (C-1) to Commercial-Residential Mixed-Use (CR-1) to allow for a change of previous conditions. The subject property is located at 4681 Ashford Dunwoody Road, Dunwoody, GA 30338. The tax parcel is 18 350 01 015.

Rebecca introduced the rezoning application, noting that it runs concurrently with a SLUP request. Staff recommends approval of the request with the following conditions:

- 1. Development shall substantially comply with the Site Plan dated May 1, 2014, as prepared by McFarland-Dyer & Associates.
- 2. Developer will provide landscaping and other improvements along its property frontage along Ashford Dunwoody Road per 2007 Perimeter CID Public Standards.
- 3. Developer will provide street furniture along its property frontage along

Meadow Lane Road per PCID Standards.

Rebecca presented the Public Works Director's comments from his review of the proposed development's site plan. The following is recommended:

- 1. Provide a traffic impact study in order to evaluate necessary roadway improvements.
- 2. Restrict the westernmost curb-cut to right-in and right-out access only.
- 3. Move the full-access driveway to the eastern curb-cut, and include a traffic signal there.

Staff also recommends approval of the Special Land Use Permit application with the following condition:

1. The four-story building height is approved for the proposed hotel use only, and shall not transfer to other land uses or development plans.

Bob Dallas opened the Public Hearing.

Robert Griest, attorney with Smith, Gambrell, and Russell, spoke in favor of the request.

Bob Kinsey, CEO for Spruill, spoke of support for the rezoning. He noted the various problems associated with the Center's location and believes the new development will be very beneficial all around.

No one spoke in opposition.

Bob Dallas closed the Public Hearing.

Members of the Commission spoke favorably of the request, but noted concerns with pedestrian traffic. The following topics were also discussed: possible restaurant tenant, background on the applicant, street and traffic improvements, and accessibility to the site.

Staff, the attorney, and the applicant addressed the Commission's questions and comments.

Commission Member Heyward Wescott motioned to approve with staff conditions. Commission Member Bill Grossman seconded.

The motion was voted and passed (7 - 0).

 SLUP 14-062: Pursuant to the City of Dunwoody Zoning Ordinance, applicant, HDP Acquisitions, LLC c/o Hotel Development Partners, LLC, seeks a Special Land Use Permit for a change in the maximum allowable building height of three-stories to four-stories. The subject property is located at 4681 Ashford Dunwoody Road, Dunwoody, GA 30338. The tax parcel is 18 350 01 015.

Commission Member Bill Grossman motioned to approve. Commission Member Heyward Wescott seconded.

G. <u>OTHER BUSINESS</u>

Commission Member Heyward Wescott mentioned that because he felt a conflict of interest with his roles on the Planning Commission and Dunwoody Homeowners Association, he has decided to step down from the DHA Board. Other Commission Members support his decision.

Multiple Members commented on how much they enjoyed the APA National Conference, especially the ethics class.

It was noted that a meeting will occur on May 29, 2014 for Dunwoody Park, in which attendance would beneficial for future discussion.

Lastly, Members of the Commission commented on the future use of the property at Crown Pointe Parkway.

- H. PUBLIC COMMENT
- I. <u>COMMISSION COMMENT</u>
- J. <u>ADJOURN</u>

Approved by:

Chairman

Attest:

Secretary

#L.2.

The Community Council of the City of Dunwoody held a Meeting on April 10, 2014 at 7:00 PM. The meeting was held in the City of Dunwoody City Hall, 41 Perimeter Center East, Dunwoody, Georgia 30346. Present for the meeting were the following:

Voting Members:	Norb Leahy, Chairman Rick Callihan, Vice Chairman Tony Delmichi, Community Council Member Debbie Montgomery, Community Council Member Sam Verniero, Community Council Member
Also Present:	Steve Foote, Community Development Director Christie Berkowitz, Planning Coordinator

A. CALL TO ORDER

B. <u>ROLL CALL</u>

All members were present except Claire Botsch and Clayton Coley.

C. <u>MINUTES</u>

1. <u>Approval of Meeting Minutes from March 13, 2014 Community Council Meeting.</u>

Sam Verniero motioned to approve. Rick Callihan seconded.

The motion was voted and passed (4 - 0). Tony Delmichi abstained.

D. ORGANIZATIONAL AND PROCEDURAL ITEMS

1. Nominations for Community Council Chairman and Vice Chairman.

Tony Delmichi expressed concern in regard to Community Council Members' terms expiring and whether or not tonight's meeting would be considered unlawful.

Staff reassured the Board that the members whose terms were expired can still serve until a new member is appointed.

Rick Callihan motioned to table election of Chair and Vice Chair. Norb Leahy seconded.

The motion was voted and passed (4 - 0). Tony Delmichi abstained.

- E. <u>UNFINISHED BUSINESS</u>
- F. <u>NEW BUSINESS</u>
 - 1. <u>RZ 14-061: Pursuant to the City of Dunwoody Zoning Ordinance, applicant, Marian C.</u> <u>Adeimy, on behalf of NitNeil Partners, LLC, seeks permission to rezone property</u>

currently zoned Office-Institution Conditional (O-Ic) to Office-Distribution (OD) to allow for a change of previously approved use. The subject property is located at 1274 Crown Pointe Parkway, Dunwoody, GA 30338. The tax parcel is 18 349 01 003.

Steve Foote, Community Development Director, introduced the application—noting the specifics of the request and highlighting the impending variances.

Norb Leahy opened public comment.

Marian Adeimy, representative for the applicant, spoke in favor of the request—addressing the review and approval criteria associated with rezoning decision-making. Mrs. Adeimy discussed the submitted site plan and renderings in relation to the surrounding area.

Board Members discussed with the representative possible landscaping and buffering that could be implemented, the architectural design of the building, and any intent to add additional retail space on the bottom floor. Nitesh Sapra, developer, ensured that the facility would be used solely for storage use.

The Board also inquired about the hours of operation. Mr. Sapra stated the leasing office would be open normal business hours, from 9:30 a.m. – 6:00 p.m., Monday through Friday, and 9:30 a.m. – 4:00 p.m. on Saturday. Access hours for tenants, however, would be extended to 6:00 a.m. – 10:00 or 11:00 p.m.

Spencer Frisby, President of HOA for Georgetown at Perimeter Walk Condominiums, discussed concerns with the proposal and noted the suggestions already made to the developer's attorney in terms of changing the design plan to be more beneficial for the Condominiums' residents.

Emily Sircy, representative for the ownership of 1040 and 1050 Crown Pointe Parkway, the adjacent office buildings, discussed the proposed curb cuts for the site. Currently, there is an easement that allows the applicant to add a single curb cut; however, they are exploring other options for ingress and egress with the developer because the proposed site plan shows a total of three.

Norb Leahy closed public comment.

Members of the Board asked questions of the applicant and staffinquiring if the adjoining fire station had any concerns.

Rick Callihan motioned to approve the rezoning request. Debbie Montgomery seconded.

The motion was voted and passed (4 - 0). Tony Delmichi abstained.

2. RZ 14-062: Pursuant to the City of Dunwoody Zoning Ordinance, applicant, HDP

Acquisitions, LLC c/o Hotel Development Partners, LLC, seeks permission to rezone property currently zoned Pedestrian Community Conditional (PC-3c) and Local Commercial (C-1) to Commercial-Residential Mixed-Use (CR-1) to allow for a change of previous conditions. The subject property is located at 4681 Ashford Dunwoody Road, Dunwoody, GA 30338. The tax parcel is 18 350 01 015.

Steve Foote introduced the application.

Norb Leahy opened public comment.

Robert Griest, representative for Smith, Gambrell & Russell law group on behalf of the applicant, spoke in favor of the request. Mr. Griest noted the Spruill Center owns the property and is seeking a long-term ground lessor to help bring in revenue and help maintain the existing art facility. The applicant believes they are proposing a less intense use for the site than what is already entitled, and the design is also more compatible with the City's Comprehensive Plan. Additionally, it is understood that hotel development can foster commerce around public transportation uses and the pre-existing pedestrian access near, and eventually through, the site will make it easier for patrons to get around.

Norb Leahy closed public comment.

Board Members asked questions of staff—referencing the multi-family use, public safety concerns, sidewalk access, and Spruill Center's support of the project.

Rick Callihan motioned to approve the rezoning request. Norb Leahy seconded.

The motion was voted and passed (4 - 0). Tony Delmichi abstained.

- G. <u>OTHER BUSINESS</u>
- H. <u>PUBLIC COMMENT</u>
- I. <u>COMMUNITY COUNCIL COMMENT</u>
- J. <u>ADJOURN</u>

Approved by:

Chairman

Attest:

Secretary