

# Public Officials Meeting #1 AGENDA

Project Introduction Site Analysis Public Input Recommendations

# VINTERS CHAPEL CORRIDOR Dunwoody

# **Project Introduction**

Cities' joint effort
Maintenance
Walkability
Future Development
Consultant: landscape
architects, transportation &
land use



# Site Analysis

Mapping & Right-of-Way
Field Visits
Photo-documentation
Utilities
Sidewalk Survey (gaps)
Public Transportation
Traffic Operations (signals)
Land use, signage, zoning
Regulatory framework
Open space opportunities
Document Maps: 5 Segments

# Photo Credit: Councilman John Heneghan


# **Community Input**

170+ attendees
Open ended & directed
General conditions
Desired improvements
Walking routes
Amenity preferences





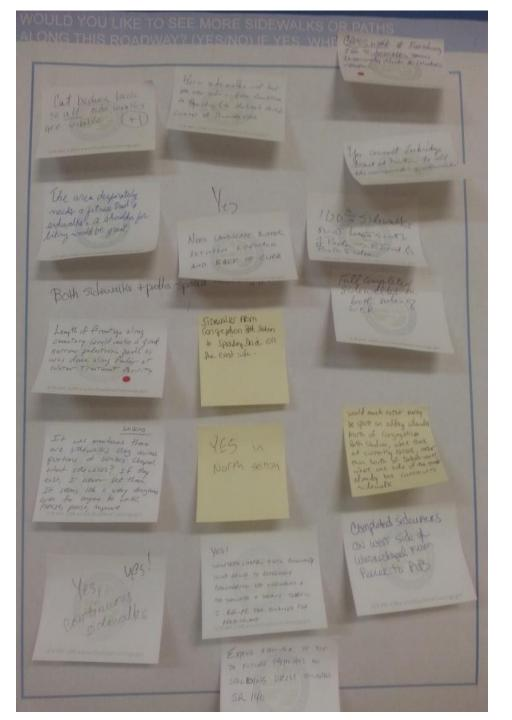
Photo Crediits: Dunwoody Patch



# **Community Input**

Intersection Operations
Improvements: ped & auto

- Pedestrian improvements @
   Peeler, Dunwoody Club & PIB
- Motorist improvements @ Peeler, Dunwoody Club, PIB, & Spalding



# **Community Input**

Intersection Functionality
Improvements
More Sidewalks...both sides
Bicycle facilities (mixed results)
Landscaping
Walking access to retail areas
Safety: Ped crossing corridor
Safety: Ped access Beth Shalom

Safety: curve between

Spalding Glen & Winters Hill Maintenance: utility easement frontage & old cemetery Improve signage & facades Drainage/flooding Lighting Speeding

# PLEASE MARK PREFERENCES WITH A STICKER

# WHICH DO YOU PREFER?

# **POCKET PARKS**



1. Dog Park Under Powerline



2. Open Lawn Park



5. Streetscape Park



3. Intimate Park



4. Tot Lot



6. Fitness Trail

# **GREEN AMENITIES**



1. Bioswale Streetscaping



2. Bioretention Area Between Roadways

# PLEASE MARK PREFERENCES WITH A STICKE

# WHICH DO YOU PREFERP

# **CROSSWALKS**



1. Striped



2. Stamped Asphalt



3. Pavers

# **BUS SHELTERS**



1. Existing-City of Dunwoody



2. Traditional



3. Contemporary



4. Unique / Custom

# **REST AREAS**



1. Current Standard



Seating Separated From
 Walkway and Special Accent Paving



3. Simple Accented Paving

# SEATING





1. Dunwoody Traditional Standard Metal



2. Backless Traditional



3. Contemporary Metal Option



4. Contemporary Wood or Composite Option

# PEDESTRIAN LIGHTING





1. Dunwoody Village Standard



2. Traditional Acorn



3. Contemporary





# TRASH RECEPTACLES



1. Traditional/Current





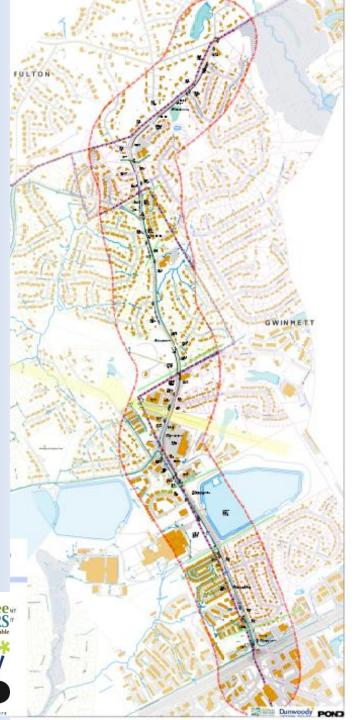


3. Contemporary Metal Option



4. Recycling



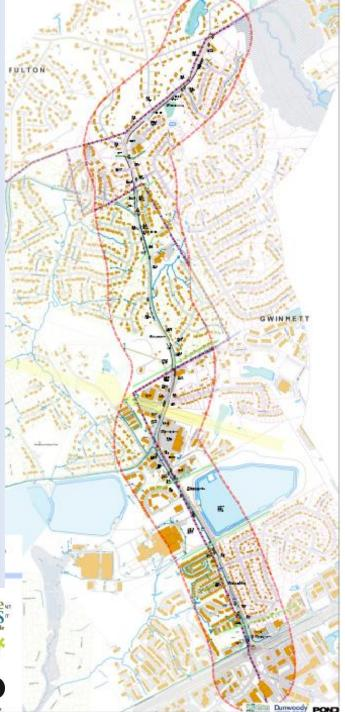


# Minimum ^ Recommendations

# **VINTERS CHAPEL**

# Recommendations

Landscaping
Crosswalks
Bus Shelters
Street Furniture
5 Pocket Park Locations
Lighting in Selected Locations
Drainage
Complete Sidewalk Network



# Recommendations

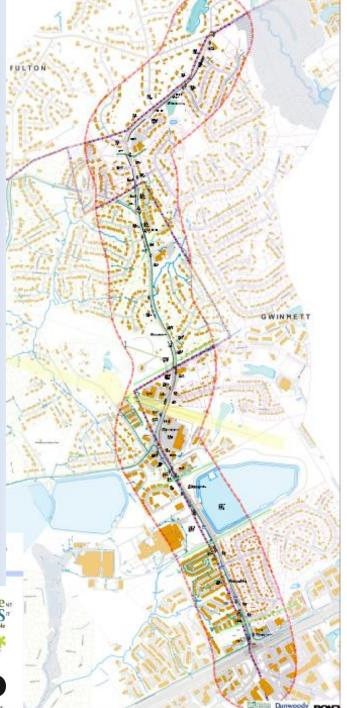
Landscaping Crosswalks:

Stamped @ major



Striped @ all other

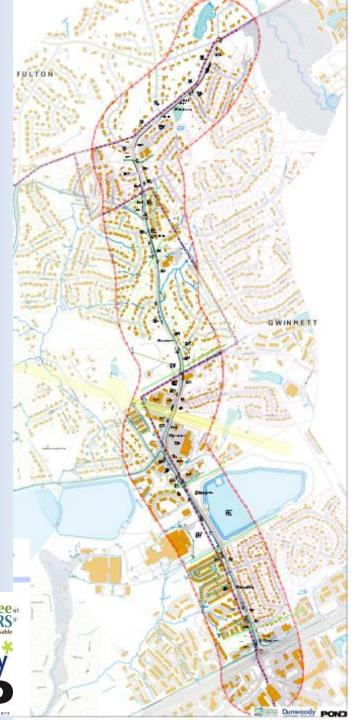




# Recommendations

Landscaping Crosswalks Bus Shelters





# Recommendations

Landscaping
Crosswalks
Bus Shelters
Street Furniture
benches: every 1000' (res)
every 500' (com'l)
with trash & recycle
offset from sidewalk; 5' pad



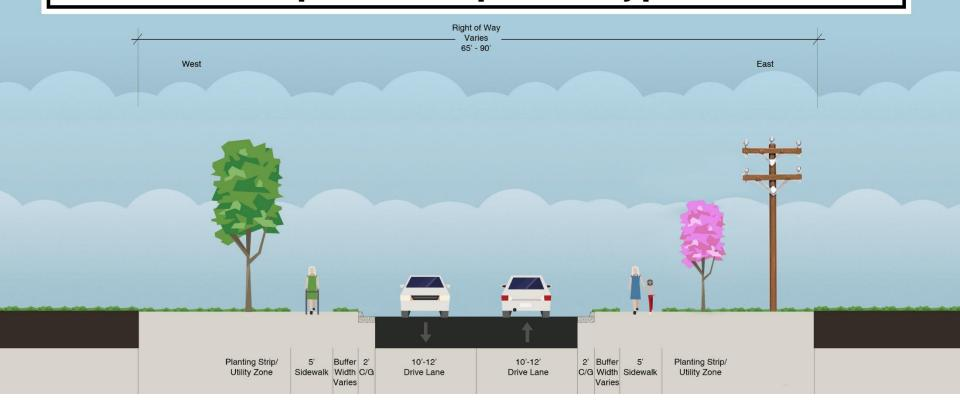


# VINTERS CHAPEL CORRIDOR Dunwoody

# Recommendations

Landscaping
Crosswalks
Bus Shelters
Street Furniture
5 Pocket Park Locations
Drainage
Complete Sidewalk Network

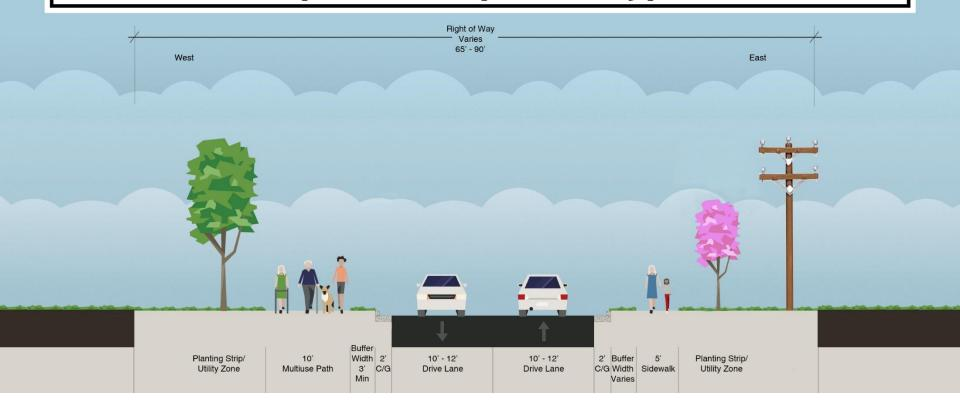
# Winters Chapel Road Option A Typical Section





Base Recommendation: Entire Corridor

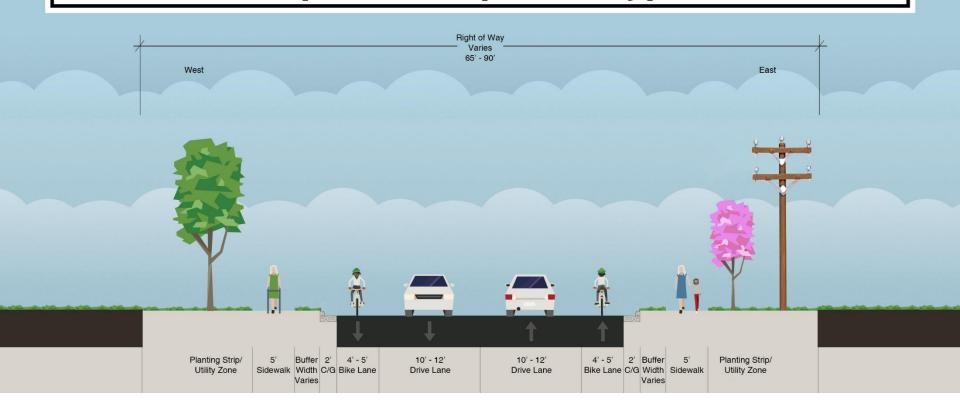
# Winters Chapel Road Option B Typical Section





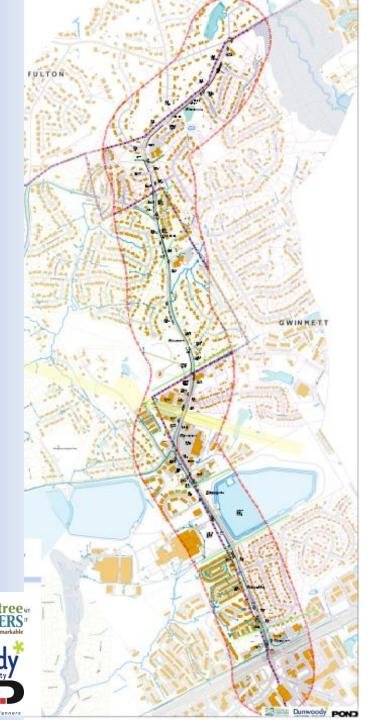
Add Recommendation: <u>In addition to sidewalks throughout</u> <u>corrector:</u> Multi-Use Path Between Transmission Easement N. of Peeler Road and Fontainbleu Way on west side

# Winters Chapel Road Option C Typical Section





Add Recommendation: <u>In addition to sidewalks</u> <u>throughout corridor:</u> Bike Lanes/Widening Between Peeler Road and Spalding Drive, both sides



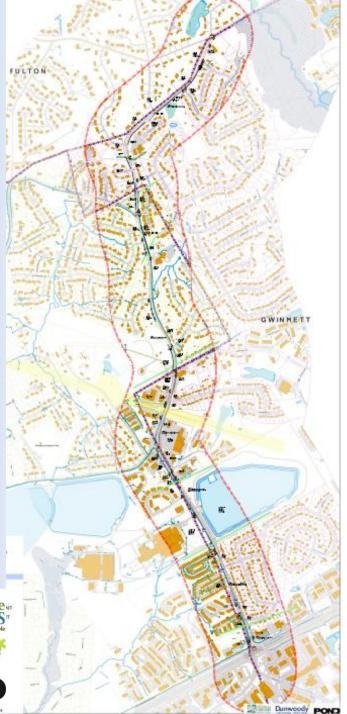
# Planning Commission Input Dunwoody

Explore the possibility of lowering the speed limit along the roadway and making it uniform

Consider narrowing the drive lanes along the roadway

Consider 'complete streets' along the entire corridor

Explore this corridor in terms of broader connectivity to the region

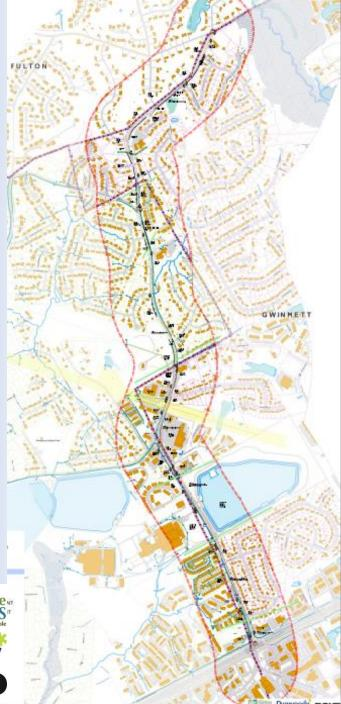


# Planning Commission Input Peachtree Corners

Explore multi-use trails on either side of road from commercial district north to Spalding

Consider entire Peachtree Industrial intersection in study

Consider additional mid block crossings closer to Peachtree Industrial



# Conclusion NEXT STEPS & Q/A

Record Your Recommendations
Prepare Code Recommendations
Finalize for Public Hearings &
Adoption (April)

# Site Area Recommendation Maps

# AREA 1 PRELIMINARY RECOMMENDATIONS

# PEDESTRIAN IMPROVEMENTS

- Sidewalks are being proposed by Gwinnett County SPLOST from Dunwoody Club north to Spalding on the east side of the roadway. ADA curb cut ramps and crosswalks to be included.
- Sidewalks north from Peeler Road to Nesbit Ferry Road on west side of roadway are proposed. Minimum 5' wide with separation from roadway. ADA curb cut ramps and crosswalks to be included.

 Stamped asphalt crosswalk across Winters Chapel at Spalding, with pedestrian signal.











# LIGHTING

 Pedestrian lighting or improved roadway lighting between Spalding Glen and Winters Hill on east side of road.



# PARK SPACE

 Pocket park in right of way at large property south of Chapel Glen and Spalding Glen on east side of road near existing wetland.



# OTHER IMPROVEMENTS

 Drainage improvements south of Winters Hill on east side of roadway.



# WINTERS CHAPEI

SCALE 1" - 100"



The control of a c



# **AREA 2 PRELIMINARY RECOMMENDATIONS**

- · Sidewalks are being proposed by Gwinnett County SPLOST from Dunwoody Club north to Spalding on the east side of the roadway. ADA curb cut ramps and crosswalks to be included.
- · Sidewalks north from Peeler Road to Nesbit Ferry Road on west side of roadway are proposed. Minimum 5' wide with separation from roadway. ADA curb cut ramps and crosswalks to be included.
- · Sidewalk connection to future sidewalks planned on north side of Dunwoody Club Drive.
- · Stamped asphalt crosswalk across Winters Chapel and Dunwoody Club Drive with pedestrian signal.
- Consider mid-block crossing across from Congregation Beth Shalom. Additional study required.





KEY PLAN





- · Pocket park in right of way south of Marston Way on east side of road, possibly under power easement.
- · Potential trail connection along Colonial Gas Easement west into Dunwoody should be explored.





- · Drainage improvements south of Marston Way on east side of road.
- · Drainage improvements at power easement north of Congregation Beth Shalom on east side of road
- · Drainage improvements across from Congregation Beth Shalom on west side.















# **AREA 3 PRELIMINARY**

- · Sidewalks north from Peeler Road to Nesbit Ferry Road on west side of roadway are proposed. Minimum 5' wide with separation from roadway. ADA curb cut ramps and crosswalks to be included.
- Stamped asphalt crosswalk at Jones Mill Road





· Additional pedestrian lighting at Sumac Drive south to Jones Mill Road



· Pocket park in right of way adjacent to North Atlanta

















# **AREA 4 PRELIMINARY** RECOMMENDATIONS

- · Sidewalks north from Peeler Road to Nesbit Ferry Road on west side of roadway are proposed. Minimum 5' wide with separation from roadway. ADA curb cut ramps and crosswalks to be included.
- · Sidewalks are being proposed by Peachtree Corners LMIG along the east side of Winters Chapel road in front of water treatment plant north to Winterbrook Court.





KEY PLAN





· Pedestrian lighting on both sides of road through commercial district south to southern border of water treatment plant



- · Pocket park within water treatment plant frontage (exact location TBD)
- · Possible trail connection along power easement toward Winter Trail Road and apartments.
- · Trail connection to Peeler Road Greenway



- · Bus shelters at bus stops south of Peeler Road on west side of Winters Chapel. Alternately, research and install bus shelters at high-use bus stops only.
- Drainage improvements extending north and south from Winters Chapel Crossing shopping center.
- · Possible road diet and landscaping along water treatment plant frontage on both sides. To be coordinated with Dekalb County due to restricted right of way.





# Legend











# AREA 5 PRELIMINARY

- · Sidewalks are being proposed by Peachtree Corners LMIG along the east side of Winters Chapel road in front of water treatment plant north to Winterbrook Court.
- · Stamped asphalt crosswalk across Winters Chapel at Peachtree Industrial Access Road with pedestrian signals and ADA accommodations. Possible modification of refuge islands.
- Crosswalks across Peachtree Industrial Access Road and underpass with pedestrian signalization (coordinate with GDOT)













· Pedestrian lighting on both sides of road through commercial district south to southern border of water treatment plant



- · Pocket park within water treatment plant frontage (exact location
- · Pocket park at vacant lot north of Chevron station on west side of road, or acquisition of property for park.



- · Bus shelters at bus stops south of Peeler Road on west side of Winters Chapel. Alternately, research and install bus shelters at
- · Possible road diet and landscaping along water treatment plant frontage on both sides. To be coordinate with Dekalb County due to restricted right of way.









