

4800 Ashford Dunwoody Road Dunwoody, GA 30338 Phone: (678) 382-6800 dunwoodyga.gov

#### **MEMORANDUM**

To: Planning Commission

From: Madalyn Smith, Senior Planner

Date: November 8, 2022

Subject: RZ 22-02 & SLUP 22-02 - 41 Perimeter Center E, Parcel ID # 18 347 03 010

47 Perimeter Center E, Parcel ID # 18 347 03 009 53 Perimeter Center E, Parcel ID # 18 347 03 008

#### REQUEST, UPDATED OCTOBER 27, 2022

The applicant, Grubb Properties, seeks to amend the conditions of zoning—associated with case RZ 18-02 and SLUP 18-02—and also requests a Special Land Use Permit to allow a group living facility for 41, 47, and 53 Perimeter Center E, which is currently zoned PC-2c. The applicant has rescinded their initially submitted request for rental multi-unit housing, as well as their requests for relief.

As of October 27, 2022, the applicant is proposing to alter the 2018-approved site plan by removing a proposed 14-story residential tower at the northeast corner of the site and replacing it with a maximum 5-story medical office/nursing home.

APPLICANT		
Property Owner:	Petitioner:	Representative:
PCE Atlanta Office, LLC	Grubb Properties	David C. Kirk, Troutman Pepper
	_	Hamilton Sanders, LLP

#### PLANNING COMMISSION 10.11.2022

Per Sec. 2-88(g), the applicant requested that the subject item, RZ 22-02/SLUP 22-02 be deferred to the November 8, 2022 Planning Commission meeting to allow them to fully consider the options for responding to concerns raised by the members of the Planning Commission and public at the September 13, 2022 meeting. The Planning Commission granted the request.

#### **PLANNING COMMISSION 9.13.2022**

Planning Commission held a public hearing regarding the case on September 13, 2022. There were multiple public comments in opposition of the application, with several residents expressing disappointment at the change from for-sale residential units to for-rent residential units. Following discussions, the Planning Commission voted recommend approval of the rezoning case and to defer the special land use permit case to the October 11, 2022 meeting.

### **PLANNING COMMISSION 8.9.2022**

Planning Commission held a public hearing regarding the case on August 9, 2022. There were no public comments in opposition or support of the application. Following discussions, the Planning Commission voted to defer the case—based on the recommendation of staff and per request of the applicant—to the September 13, 2022 meeting to allow the applicant additional time to prepare elevations and a landscape plan.

## UPDATED APPLICATION MATERIALS, SUBMITTED ON 10.27.2022

## • Conceptual Plan

 The applicant submitted an updated site plan which demonstrates the intention to replace a previously proposed residential building with a proposed group living/nursing home facility.



Figure 1. Updated Conceptual Plan

## **BACKGROUND & PROPOSED DEVELOPMENT**

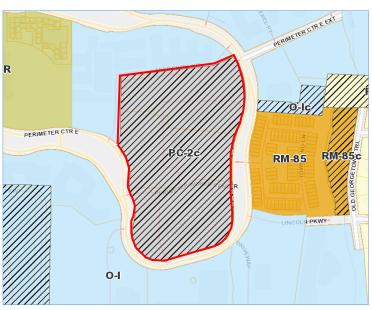


Figure 3. Zoning Map

The subject property is a 19.4-acre site that consists of three tracts, near Ashford Dunwoody Road and I-285. The site is bounded along the north by Abercorn Avenue, a private and gated road used exclusively by residents' of the Savannah at Park Place apartments. The remainder of the site is encircled by Perimeter Center East, a two lane divided parkway. According to DeKalb County records, the northern part of the project site contains two six-story office buildings that were constructed in 1974; further south, there is a five-story office building that was constructed in 1972. The rest of the site consists of extensive surface parking, access drives, and several islands of mature trees. The property slopes from the north to the south by approximately 40 feet, and features some topography throughout. There is a small open stream channel on the eastern edge of the site between two headwalls where the stream is channeled underground on both sides. There are several stormwater pipes on the subject property that empty into various places on and off-site and into the open channel. The open channel is classified as a stream per the city's GIS map and therefore subject to the City's stream buffer regulations.

There is an 87-unit townhome development to the west across Perimeter Center East, recently completed in 2020, and five-story apartment complexes found to the north and west of the project site. To the south there is a 15-story, 381,432 square foot, glass office tower that is the former State Farm offices, the 6-story, 98,000 square foot C2C office, and the 300,000 square foot 1455 Lincoln Parkway offices. The Ravinia Office park, which consists of three high-rise office buildings totaling 1.6 million square feet, is found past the Bell Perimeter Center Apartments, to the southwest of the site. This office park includes a 500-room hotel, conference center, restaurants, a proposed 110,000 square foot retail facility, and parking for 5,000 cars.

According to Perimeter Center District regulations, the development parcel, zoned PC-2c, is intended to support employment uses, residential buildings, and limited shopfront and retail services. According

to the ARC Unified Growth Policy Map ("UGPM"), which is part of The Atlanta Region's Plan, the site is located in a Regional Employment Corridor as well as a Regional Center. Additionally, the subject site is part of the Perimeter's ("LCI") study, "Perimeter @ The Center – Future", which calls for the transformation of the Perimeter from a suburban regional center to a thriving urban and livable mixed use community.

The site in question was rezoned from O-I (Office-Institutional) District to PC-2c ("Perimeter Center, Subarea 2") in December 2018. A Special Land Use Permit was also approved to allow the Development of Regional Impact and to provide relief from the build-to-zone requirements for a general building. The 2018 application proposed to demolish the southern office building and replace it with a building up to 20 stories high. It also included four owner-occupied multi-family buildings (condos) containing 900 units, street-front active retail/restaurant uses, three new parking structures (2,393 spaces), and a two-acre greenspace. Overall, a 1.38 million square feet mixed-use development was proposed and approved.

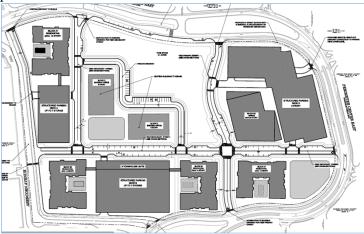


Figure 4. 2018 Site Plan

Pursuant to the City of Dunwoody Zoning Ordinance, the subject application seeks to modify the conditions of zoning of case RZ 18-02 to accommodate a change in the site plan, which includes replacing a previously proposed residential building with a medical office building/group living facility. The application also includes a Special Land Use permit request to allow a group living facility (nursing home). This change will reduce the residential density from 900 units to 675 units.



Figure 5. 2022 Proposed Site Plan

### SITE PLAN ANALYSIS

The previously approved development proposes that the existing 92,686 square foot office building (Building 53) be demolished and replaced with a new 20-story office tower, containing up to 500,000 square feet of class A office space. The other two existing office buildings, 41 and 47, will remain.

Rather than 4 residential buildings, the current proposal eliminates the northernmost 14-story residential building and associated structured parking garage. In its place, the applicant proposes a maximum 5-story, 150 bed nursing home facility/medical office, along with a 90-space surface parking lot.

The new Group Living/Nursing Home, labelled as Block A1 on the submitted site plan, is located at the corner of the new secondary street and Perimeter Center East. In accordance with the guidelines for development in the Perimeter Center, the surface parking is located to the rear of the building, away from Perimeter Center East.

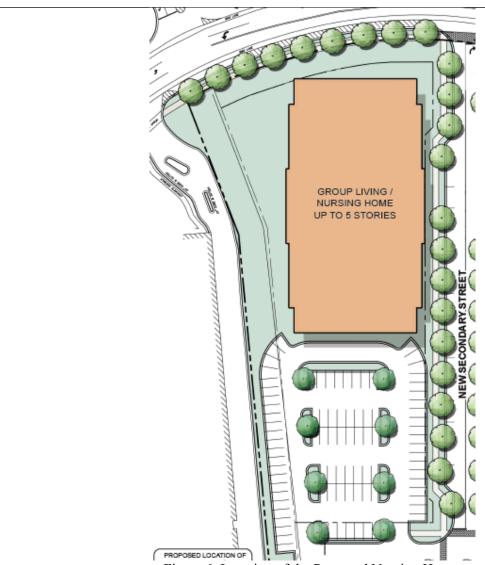


Figure 6. Location of the Proposed Nursing Home

The site is currently served by six car entrances onto Perimeter Center East, with one internal connection between 47 and 53 Perimeter Center East. There is only one, circuitous pedestrian connection into the site at the northeastern driveway entrance. No other sidewalks exist along the remaining ~2,300 feet of street frontage, nor are there any internal pedestrian accommodations. The redevelopment of the site would trigger streetscape improvements along the entire length of the property frontage on Perimeter Center East at full build-out, which accounts for almost a third of the entire frontage on this property's side of Perimeter Center East. This project would also aid in the creation of a better-connected street grid through the addition of a new primary street running east-west and a new secondary street running north-south. During the first phase, for the nursing home, the applicant would only complete improvements to the block surrounding the nursing home.

The streetscape improvements include greatly enhanced pedestrian and bike experiences, with wider sidewalks and new connections. In an increasingly walkable and attractive area, the streetscape improvements for this project would be a benefit to both existing and future residents.

A tree plan was not submitted with this application, however the 2018 proposal included a plan that showed the loss of 35 specimen trees. Tree recompense and replanting would be dictated by the requirements of the Tree Ordinance. The dense tree canopy on Perimeter Center East is important to the character of the area, so the installation and maintenance of trees on the property's open spaces will be important to reinforcing this character, while also providing the practical benefits of shade and wildlife habitat. The site plan demonstrates the proposed use and layout of the park and open spaces. The main park will include a stormwater retention pond, a bandstand and lawn, Well-designed and well-programmed park and open space would be a benefit to the Perimeter Center neighborhood, which is deficient on park space.

The application does not include a stormwater management plan, but notes that the site will meet all requirements of the State and City codes and shows a possible location for a stormwater retention pond. This storm water retention pond should also be designed as a water feature that can be enjoyed as part of the park.

A traffic study was submitted as part of the package for RZ 18-02 and SLUP 18-02. The 2018 proposal was anticipated to create 9,157 new trips to and from the site. Of these trips, there were expected to be 623 new entrances and about 387 exits during peak morning hours. During peak evening hours, the numbers flipped to 384 entrances and close to 627 exits. The current 2022 proposal removes 225 residential units and replaces them with 150 nursing home beds; the difference in trip generation between these proposals is roughly equal. Therefore, and because the applicant continues to propose the same transportation improvements, staff did not require an updated traffic study at this time.

SURROUNDING LAND ANALYSIS				
Direction	Zoning	Use	Current Land Use	
N	O-I	Apartment Complex	Multi-family	
S	O-I	Office Building	Office	
E	RM-85	Multi-family	Townhomes	
W	O-I	Apartment Complex	Multi-family	

## ZONING AMENDMENT REVIEW AND APPROVAL CRITERIA

Chapter 27, Section 27-335 identifies criteria for evaluating applications for zoning amendments. No application for an amendment shall be granted by the City Council unless satisfactory provisions and arrangements have been made concerning each of the following factors, all of which are applicable to each application:

(1) Whether the zoning proposal is in conformity with the policy and intent of the comprehensive plan;

The subject property is zoned PC-2, which aligns with the future land use, as identified by the 2020-2040 Comprehensive Plan ("comprehensive plan"). The intent of the Perimeter Center is to be a "visitor friendly "livable" regional center with first-class office, retail, entertainment, hotels, and high-end restaurants in a pedestrian and bicycle-oriented environment... [and will create] the conditions of possible true "live-work" environment." The proposed site plan demonstrates a mix of complimentary uses, enhanced pedestrian and bike connectivity, a new park, and multiple other greenspaces and is supportive of this intent.

The amendments to the conditions of zoning do not detract from the overall development's support of the vision for the Perimeter Center. The applicant's proposed changes reflect the updated site plan and the accommodation of the newly proposed use: a nursing home facility.

It is also important to note that the proposal supports several action items of the comprehensive plan as well by: including public functional greenspace, reducing surface parking, achieving a lifelong-community for residents who can age in place, and incorporating public art into parks. Overall, this project represents the transformation of over 700 surface parking spaces into productive, walkable, attractive space.

(2) Whether the zoning proposal will permit a use that is suitable in view of the use and development of adjacent and nearby properties;

The proposed mixed-use project is suitable in light of the existing mix of office and multifamily residential uses in the area.

(3) Whether the property to be affected by the zoning proposal has a reasonable economic use as currently zoned;

The site currently has reasonable economic use as a PC-2 district property. The applicant does not propose to change the zoning district.

(4) Whether the zoning proposal will adversely affect the existing use or usability of adjacent or nearby property;

The rezoning proposal aligns with the mix of office, retail and multi-family uses in the area. Due to the similarity of adjoining uses, the zoning proposal is not expected to adversely affect the existing use or usability of adjacent or nearby property.

(5) Whether there are other existing or changing conditions affecting the use and development of the property that provide supporting grounds for either approval or disapproval of the zoning proposal;

The amendments to the conditions of zoning are reflective of the applicant's opportunity to construct a skilled nursing facility. These changes do not detract from the benefits of the project overall and the proposed uses are supported by the future development policies of the Comprehensive Plan and Perimeter Center zoning regulations.

(6) Whether the zoning proposal will adversely affect historic buildings, sites, districts, or archaeological resources; and

The zoning proposal will not affect historic buildings, sites, districts or archaeological facilities.

(7) Whether the zoning proposal will result in a use that will or could cause an excessive or burdensome use of existing streets, transportation facilities, utilities, or schools.

The previously approved plans were not deemed excessive or burdensome and the current proposal is not anticipated to increase the burden on streets, transportation facilities, utilities, or schools.

### SPECIAL LAND USE PERMIT REVIEW AND APPROVAL CRITERIA

Chapter 27, Section 27-359 identifies criteria for evaluating applications for special land use permits. No application for special land use permit shall be granted by the City Council unless satisfactory provisions and arrangements have been made concerning each of the following factors, all of which are applicable to each application:

(1) Whether the proposed use is consistent with the policies of the comprehensive plan;

As part of this application the applicant proposes anew use which requires a Special Land Use Permit. The newly proposed use, a nursing home facility (group living) supports the comprehensive plan's goal to provide options for aging in place and provides another option to aging residents and for recovering patients who wish to remain in the Dunwoody community while seeking medical care.

(2) Whether the proposed use complies with the requirements of this zoning ordinance;

Review of the PC District regulations indicates that the proposed office, residential, and medical buildings substantially comply with the requirements of the ordinance. Note that the nearest residentially zoned lot outside the Perimeter Center is 511 feet away from the subject property; as such, no portion of the site is within the 100-foot perimeter buffer where height is restricted to 3 stories or 42 feet.

(3) Whether the proposed site provides adequate land area for the proposed use, including provision of all required open space, off-street parking and all other applicable requirements of the subject zoning district;

The subject parcels contain approximately 19 acres of land made up of surface parking with mid-rise office buildings. The site has adequate land area for a proposed mixed use, infill, multi-story development. The development provides adequate open space as required by zoning and demonstrates compliance with Perimeter Center Overlay streetscaping and frontage requirements. The project will remove several surface parking lots, thereby reducing impervious surface.

- (4) Whether the proposed use is compatible with adjacent properties and land uses, including consideration of:
  - a. Whether the proposed use will create adverse impacts upon any adjoining land use by reason of noise, smoke, odor, dust or vibration generated by the proposed use;

The proposed uses remain compatible with the adjoining mix of office and multifamily residential buildings, and therefore, will not create adverse impacts upon any adjoining land use by reason of noise, smoke, odor, dust or vibration.

b. Whether the proposed use will create adverse impacts upon any adjoining land use by reason of the hours of operation of the proposed use;

The proposed use will not create any adverse impacts on adjoining land uses as adjacent and nearby properties include a similar mix of office buildings and multi-family residential buildings that have similar hours of operation.

c. Whether the proposed use will create adverse impacts upon any adjoining land use by reason of the manner of operation of the proposed use;

The proposed use will not create any adverse impacts on adjoining land uses as adjacent and nearby properties include a similar manner of operation.

d. Whether the proposed use will create adverse impacts upon any adjoining land use by reason of the character of vehicles or the volume of traffic generated by the proposed use;

The traffic impact study submitted with RZ 18-02 and SLUP 18-02 indicated that driveways and intersections at or near the project are projected to operate at or above their acceptable level of service standard during the AM and PM peak hours at 2028 build conditions. The current proposal does not significantly alter the intensity of uses, and as such, no adverse impacts are anticipated.

e. Whether the size, scale and massing of proposed buildings are appropriate in relation to the size of the subject property and in relation to the size, scale and massing of adjacent and nearby lots and buildings; and

The size, scale and massing of proposed buildings are appropriate in relation to the PC-2 district requirements and nearby lots for building height, scale and massing. As a comparison, the overall development will maintain a lower height than the Ravinia Office complex, which is found south of the site.

f. Whether the proposed plan will adversely affect historic buildings, sites, districts, or archaeological resources.

The area on the site in which the applicant proposes to develop is already built upon with surface parking, mixed in with 1970's suburban era office buildings, all of which have no historic significance to the staff's knowledge. As such, the proposed development will not have an impact on any historic buildings, sites, districts, or archaeological resources.

(5) Whether public services, public facilities and utilities—including motorized and nonmotorized transportation facilities—are adequate to serve the proposed use;

Public services and utilities are expected to adequately serve the proposed uses. It should also be noted, that this project will likely improve public facilities through the construction of new sidewalks, bike lanes, streets, and greenspace.

(6) Whether adequate means of ingress and egress are proposed, with particular reference to nonmotorized and motorized traffic safety and convenience, traffic flow and control and emergency vehicle access;

Per the traffic impact study submitted with RZ 18-02 and SLUP 18-02, the intersections are to be stop controlled and are anticipated to operate at an acceptable level-of-service at build out. Further, enhancements to the area's pedestrian and bicycle network, including the provision for a new multi-use path, a greenway connection, and bike lanes on project drives, will greatly improve non-motorized access to the site.

(7) Whether adequate provision has been made for refuse and service areas; and

The submitted site plan indicates that provisions for refuse and services appear to be adequate. However, staff recommends that the refuse and service areas not be located adjacent to any streets or open space.

(8) Whether the proposed building as a result of its proposed height will create a negative shadow impact on any adjoining lot or building.

There will be no negative shadow impact to any other adjoining building.

#### DEPARTMENT OF COMMUNITY DEVELOPMENT RECOMMENDATION

Staff recommends approval of the requested modification of the zoning conditions associated with RZ 18-02 and SLUP 18-02 and the requested Special Land Use Permit to allow Group Living, subject to the following exhibits and conditions:

Exhibit A: Conceptual Site Plan, prepared by Kimley Horn, submitted October 27th, 2022. Exhibit B: Phasing Plan, as proposed by staff.

- 1. The Subject Property is hereby rezoned from the PC-2 (Perimeter Center District Subarea 2)O-I (Office-Institution) zoning classification to the PC-2 (Perimeter Center District Subarea 2) zoning classification to allow for the development of up to 700,000 square feet of office space in three multi-story buildings, up to 675900 residential units in four-three stand-alone multi-story buildings, and a Medical Facility including Group Living/Nursing Home of up to 150 beds in a stand-alone multi-story building, together with accessory space and an associated parking structures, one of which will be lined with residential units along its frontage (the "Development");
- 2. Maximum building heights in the Development shall be governed by the requirements of the PC-2 District, as set forth in Figure 27-104-3 in Section 27-104(c)(1) of the Perimeter Center Districts, except, to the extent that the additional building height of the 20-story office tower found on the southern portion of the site as depicted in Exhibit "A" is hereby approved as a condition of zoning;
- 3. The Special Land Use Permit to allow Group Living, -as more specifically described in the Application materials submitted in support of Cases SLUP 18-02A and SLUP 18-02B SLUP 22-02, isare hereby approved. SLUP 18-02A and SLUP 18-02B shall remain valid;
- 4. The phasing of the Development's construction shall generally conform to the Phasing Plan attached as Exhibit "B." Except as otherwise provided in these conditions, the Owner shall have the sole right to determine the specific sequence of the buildings and other improvements with each Phase. Improvements on Perimeter Center East as indicated on the Conceptual Site Plan, with the exception of the multi-use trail described in Condition 8, shall be developed concurrently with the adjacent phase of Development; provided, however, the Owner shall have the right, in its sole discretion, to construct any improvements shown on Perimeter Center East in advance of the adjacent phase's construction. The Owner agrees to consult with the City's Community Development Director on any changes to the proposed Phasing Plan;
- 5. At least fifty percent (50%) of the ground level north-south secondary linear street frontage of all three residential buildings B1, B2, and D1 as shown on the Conceptual Site

  PlanExhibit A, together with the frontage of the townhomes lining Deck B, shall contain an active use to a depth of at least 20 feet from the face of such buildings. The parking deck fronting the new north-south secondary street shall be screened with residential uses that have entrances to each individual unit (labeled townhomes in Exhibit A). Such aActive uses may include, but shall not be limited to, retail space, restaurants or other food sales, building leasing areas, resident lounges, lobbies, fitness centers, cycle training and cycle maintenance areas, live-work units, and residential stoops (which shall not be required to meet the 20-foot depth requirement). At least 100 linear feet of such active use space shall be designed so as to be capable of conversion to retail or restaurant space in response to

- market demand in the future. -An additional 100 linear feet of space within the Development shall be designed so as to be capable of conversion to retail or restaurant space in response to market demand in the future. Each of the three 14-story Rresidential buildings B1 and D1, as well as the new office building, shall each be designed so as to contain at least 2,500 square feet of space that may be converted to retail or restaurant uses. At project build-out, the Development shall contain a minimum of 12,500 square feet of retail or restaurant space and the Owner may convert up to an additional 15,000 square feet of office space to retail or restaurant use, depending on demand. The particular mix of active uses and timing of conversion to retail or restaurant space shall be determined by the Owner in its sole discretion, following consultation with the Community Development Director:
- 6. Title to the Subject Property may be held in different ownership through any legal means, even if any of the resulting separately-owned parcels or tax parcels would not meet all of the PC-2 requirements and these conditions (the "Requirements") following legal separation provided that (1) collectively, the separately-owned parcels or tax parcels meet all of the Requirements and function together as a unified development site allowing vehicular and pedestrian circulation as well as the sharing of common area amenities, (2) the Subject Property is not divided in a manner that prevents vehicular access to sufficient parking entrances or exits by occupants of any structure or prevents access to the entire Development by police, fire and emergency service personnel; provided, however, the Owner shall have the right, in its sole discretion, to provide dedicated entry and secure access to all or any portion of the parking spaces within the parking decks; (3) the owner of a resulting separate parcel or tax parcel previously developed pursuant to the Requirements shall be allowed to rebuild equal or lesser floor area of any structure located on such separate parcel or tax parcel; and (4) no additional signage will be allowed beyond that permissible for the entire Subject Property under the City of Dunwoody Sign Ordinance;
- 7. Construction of the proposed Main Park shown on the Conceptual Site Plan (Exhibit "A") shall be completed prior to the issuance of the Certificate of Occupancy for any residential units in excess of the first 300 dwelling units constructed as part of the Development. This number shall not include the nursing home beds;
- 8. The portion of the multi-use path crossing of Perimeter Center East within the City right-of-way, as shown on the Conceptual Site Plan (Exhibit "A"), shall be constructed within six months of the issuance of the Phase I Land Disturbance Permit. The remaining portion of the multi-use path shall be constructed concurrently with the proposed Main Park shown on the Conceptual Site Plan in consultation with the City's Parks Director and Director of Public Works. The portion of the multi-use path that is internal to the site shall have a minimum 12-foot width. Upon completion of the portion of the multi-use path crossing within the City right-of-way, the City shall assume all responsibility for that portion of the path crossing's maintenance, safety, and repair;
- 9. Pursuant to O.C.G.A Section 36-71-1, et seq., the Owner shall enter into a Development Agreement with the City to contribute no more than \$100,000 toward the design and construction of additional transportation infrastructure improvements located in the vicinity of the Development, such improvements to be determined and constructed by the City;
- 10. Prior to the issuance of a building permit, a final plat of the Subject Property combining the existing lots shall be reviewed and approved by the City of Dunwoody and recorded with DeKalb County;
- 11. The Owner shall maintain the existing intersection configuration and laneage at Perimeter Center East and Driveway #2, identified as intersection number 7 in the traffic impact study, as required by the Development of Regional Impact Review GRTA Notice of Decision dated October 5, 2017;

- 12. The Owner shall provide a TY2 transition yard type adjacent to the northern property line of the Subject Property. Within such TY2 transition yard, a pedestrian connection shall be provided between the Subject Property and the adjacent property to the north, at the approximate location indicated on the Conceptual Site Plan (Exhibit "A"); provided, however, the Owner shall not be required to construct such connection if the owner of the adjacent property to the north refuses to provide necessary easements for the construction and use of such pedestrian connection;
- 13. The Owner shall continue to participate financially on a pro rata basis in the existing private shuttle service between the Dunwoody MARTA rail station, the Development, and other developments in the Perimeter Center East area. Should operations of the existing private shuttle terminate, the Owner will work with the Director of Community Development, and staff of the Perimeter Community Improvement District, MARTA, and other parties as appropriate to participate in other private shuttle operations in the area and facilitate MARTA bus service improvements;
- 14. If the proposed Development's vertical construction or equipment exceeds 200 feet above ground level, a completed FAA Form 7460-1 ("Notice of Proposed Construction or Alteration") must be submitted to the Federal Aviation Administration;
- 15. It is understood that the precise layout of the proposed Development has not been finalized to the extent of producing construction drawings; however, the location of all buildings, streets, driveways, and pedestrian amenities such as plazas, parks, sidewalks, pathways, and other green space shall be substantially similar to that depicted in the Conceptual Site Plan attached hereto as Exhibit "A." As the Conceptual Site Plan is finalized for purposes of seeking a Land Disturbance Permit, the Owner agrees to consult with the City's Community Development Director on any minor changes to the proposed Site Plan. To the extent any construction activities or improvements associated with the Development may occur or be located on property owned by the City, the City will cooperate with the Owner and grant all easements necessary to construct the Development and associated improvements. The precise location of such easements shall be identified as construction drawings are finalized;
- 16. All streets internal to the Development shall be of the street type depicted on the Conceptual Site Plan and shall remain private. Once constructed, the general public shall have access to such streets, however; the Owner shall consult with the Community Development Director, the Director of Public Works, and the Police Chief and/or Fire Chief prior to limiting access to the streets for purposes of security, safety, or any other purpose. Pedestrian facilities, on-street parking, and bicycle facilities within the Development and on Perimeter Center East shall be constructed in general accordance with the Conceptual Site Plan, with minor variations subject to approval by the Director of Community Development and the Public Works Director;
- 17. The total number of parking spaces located in parking structures otherwise required by the Zoning Ordinance may be adjusted downward to reflect any changes in the square footage of any of the uses in the Development, to assure adequate parking, to account for access to transit, or to account for shared parking. Shared parking facilities may be approved by the Director of Community Development pursuant to Section 27-204(g) of the Zoning Ordinance. The Owner shall have the right, in its sole discretion, to provide dedicated entry and secure access to all or any portion of the parking spaces within the parking decks. In addition, the Owner shall make deeded/dedicated parking spaces available for a fee to residential property owners, such fee to be determined in the sole discretion of the Owner;
- 18. At Development build-out, no more than ten percent (10%) of the total residential units within the Development shall be 3-bedroom units or larger;

- 19. The parking structures will use compatible materials to the building and street level facades, shall incorporate architectural elements to provide visual screening of vehicles and interior lighting, and may provide sufficient open areas to allow natural ventilation. As building designs are finalized for purposes of seeking a Building Permit, the Owner agrees to consult with the City's Community Development Director on any minor variations from the Building Design Criteria; The Owner will commit at least \$50,000 toward public art to be installed in the Main Park shown on the Conceptual Site Plan (Exhibit "A"). The Owner shall provide these funds in tandem with the construction of the Main Park and shall include a process to engage the local arts community to generate excitement around the art, the Park, and the bike/pedestrian path;
- 20. To the extent permitted by law or regulation, no more than ten percent (10%) of the residential units in the proposed development may be made available for rent by the owner(s) of such units at any one time. This requirement shall be included in any governing documents of any Property Owners' Association or Condominium Association, as applicable, to be formed in connection with this proposed development;
- 21. Pursuant to O.C.G.A Section 36-71-1, et seq., the Owner shall enter into a Development Agreement with the City to contribute up to fifty percent (50%) of the funds needed for the design and construction of a "best practices" multi-use bicycle facility connecting the Subject Property along Perimeter Center East to its southern intersection with Ashford-Dunwoody Road, such improvement to be designed and constructed at the direction of the Owner.- Construction of this improvement shall begin no later than the date on which the Land Disturbance Permit is issued for the new office building designated as "Block D2" on the Site Plan, provided the City contribution has been made and the City has acquired any right-of-way and easements necessary for the construction of such improvement. -In no event shall the total of such contribution by the Owner exceed \$175,000;
- 22. No more than 10% of units may be rented at any one time and sShort-term rentals (i.e. VRBO, AirBnb) shall be prohibited;
- 23. All site, outdoor, and structured parking lighting shall be 3500K or lower color temperature, and 85 Color Rendering Index (CRI) or higher. Subject to the approval of the Community Development Director and prior to the issuance of a land development permit associated with any improvement that is part of Phase 2 (see Exhibit B), the applicant or any subsequent applicant for a land development permit shall provide a landscape plan that utilizes native plantings and pollinator habitats on at least 35% of the Main Park and other open spaces shown on the Conceptual Site Plan ("Exhibit A").
- 24. If an above-ground stormwater retention pond is constructed on the development site, the retention pond shall also serve as an amenity. A walking path, benches, a viewing platform, and appropriate landscaping shall be constructed to allow use and enjoyment of the facility. A fence will not be permitted to surround the edge of the pond. The retention pond's design, as it relates to its function as an amenity, shall be subject to the final approval of the Community Development Director.

### **ATTACHMENTS**

- Exhibit A: Site Plan, prepared by Kimley Horn, submitted October 27, 2022.
- Exhibit B: Phasing Plan, prepared by staff.
- Appendix A, RZ 22-02/SLUP 22-02 Application Materials (Submittals 1-4)
- Appendix B, Updated Application Materials (Submittal 5)
- Appendix C, RZ 18-02 and SLUP 18-02 Applications

- Appendix D, RZ 18-02 and SLUP 18-02 Ordinance Appendix E, RZ 18-02/SLUP 18-02 Traffic Study Appendix F, DRI Approval





- streetscape
  - Phase 2: Park, Residential, and associated streetscape
  - Phase 3: Remaining Residential, and complete interior streetscape
- Phase 4: Office

Packet page:...



# **AMENDMENT APPLICATION**

**Grubb Properties** 

# Community Development

4800 Ashford Dunwoody Road | Dunwoody, GA 30338 Phone: (678) 382-6800 | Fax: (770) 396-4828

## **Applicant Information:**

Company Name:

Contact Name:	c/o David C. Kirk	
Address:	Troutman Pepper Hamilton Sanders LLP, 600	Peachtree Street, NE, Suite 3000, Atlanta, Georgia 30308
Phone: <u>404-885-3415</u>		Email: david.kirk@troutman.com
Pre-application con	ference date (required):	May 23, 2022
Owner Inform	ation: ☐ Check here if same as applic	ant
Owner's Name:	PCE Atlanta Office, LLC - Attn: Mr. Paul O'Sha	ughnessy
Owner's Address:	c/o Grubb Properties, 4601 Park Road, Suite 4	50, Charlotte, North Carolina 28209
Phone: 704-405-1644	Fax: <u>704-372-9882</u>	Email: poshaughnessy@grubbproperties.com
Property Infor	mation:	18 347 03 010
Property Address:	41, 47, and 53 Perimeter Center East	18 347 03 009 Parcel ID: <u>18 347 03 008</u>
Current Zoning Clas	ssification: PC-2 (with conditions)	
Requested Zoning (	Classification: PC-2 (with modified condition	ns)
Applicant Affic		
accelling to be lieves	ssaiv, i unucistanu mai i am responsible toi	pplication form is correct and complete. If additional materials are r filing additional materials as specified by the City of Dunwoody thorized to act on the owner's behalf, pursuant to this application
Applicant's Name:	David C. Kirk, on behalf of Grubb Properties	and PCE Atlanta Office, LLC
Applicant's Signatui	re: Dru C. Kull	Date: 5 20 2022
Notary:		
		Day of May , 2022
Notary Public:	anela Gerayer	
Signature: <u>Yan</u>	rela Glaiger	WILLA GRA
My Commission Exp	oires: <u>8/9/2025</u>	AM KOTARY TO
		EXPIRES  GEORGIA  8/9/2025  PUBLIC  ON COUNTRIBUTE  ON COUNTRI

# Property Owner(s) Notarized Certification

Property Owner (If Applicable):



## **Community Development**

4800 Ashford Dunwoody Road | Dunwoody, GA 30338 Phone: (678) 382-6800 | Fax: (770) 396-4828

I hereby certify that to the best of my knowledge, this amendment form is correct and complete. If additional materials are determined to be necessary, I understand that I am responsible for filing additional materials as specified by the City of Dunwoody Zoning Ordinance. I certify that the applicant(s) (if different) are authorized to act on my behalf, pursuant to this application and associated actions.

Owner Name:	PCE Atlanta Office, LLC - c/o Mr.	Paul O'Shaughnessy	
Signature:	The state of the s	Date	e; May 31, 2022
Address:	c/o Grubb Properties, 401 Park R	Road, Suite 450, Charlotte, North Card	olina 28209
Phone: 704-405-1644	Fax: <u>704-372-9882</u>	Email: poshaughnessy	/@grubbproperties.com
Sworn to and subscri	bed before me this 31st	Day of May	, 20 <mark>22</mark>
Notary Public:	,	BECKY C. ALCIONE	
Bedy C	: Alcione	NOTARY PUBLIC Mecklenburg County North Carolina My Commission Expires 02/12/20	027
Property Owner	(If Applicable):		
Owner Name:			
Signature:	_	Dat	e:
Address:			
Phone:	_ Fax:	Email:	
Sworn to and subscri	bed before me this	Day of	, 20
Notary Public:			
Property Owner	(If Applicable):		
Owner Name:			
Signature:		Dat	e:
Address:			
Phone:	Fax:	Email:	
Sworn to and subscri	ibed before me this	Day of	, 20
Notary Public:			

# Campaign Disclosure Ordinance



**Community Development** 

4800 Ashford Dunwoody Road | Dunwoody, GA 30338 Phone: (678) 382-6800 | Fax: (770) 396-4828

Campaign Disclosure Ordinance

Please read the law and complete the Campaign Disclosure Statement on the following page if you are requesting an amendment.

GA Citation/Title
GA Code 36-67A-3, Disclosure of campaign contributions
\*38069 Code, 36-67A-3

CODE OF GEORGIA TITLE 36. LOCAL GOVERNMENT PROVISIONS APPLICABLE TO COUNTIES AND MUNICIPAL CORPORATIONS CHAPTER 67A. CONFLICT OF INTEREST IN ZONING ACTIONS (Current through 2000 General Assembly)

36-67A-3 Disclosure of campaign contributions.

- a) When any applicant for rezoning action has made, within two years immediately preceding the filing of that applicant's application for the rezoning action, campaign contributions aggregating \$250.00 or more to a local government official who will consider the application, it shall be the duty of the applicant to file a disclosure report with the governing authority of the respective local government showing:
  - 1) The name and official position of the local government official to whom the campaign contribution was made; and
  - 2) The dollar amount and description of each campaign contribution made by the applicant to the local government official during the two years immediately preceding the filing of the application for the rezoning action and the date of each such contribution.
- b) The disclosures required by subsection (a) of this Code section shall be filed within ten days after the application for the rezoning action is first filed.
- c) When any opponent of a rezoning action has made, within two years immediately preceding the filing of the rezoning action being opposed, campaign contributions aggregating \$250.00 or more to a local government official of the local government which will consider the application, it shall be the duty of the opponent to file a disclosure with the governing authority respective local government showing:
  - 1) The name and official position of the local government official to whom the campaign contribution was made; and
  - 2) The dollar amount and description of each campaign contribution made by the opponent to the local government official during the two years immediately preceding the filing of the application for the rezoning action and the date of each such contribution.
- d) The disclosure required by subsection ( c) of this Code section shall be filed at least five calendar days prior to the

first hearing by the local government of any of its agencies on the rezoning application.

(Code 1981, 36-67A-3, enacted by Ga. L. 1986, p. 1269, 1; Ga. L. 1991, p. 1365, 1; Ga. L. 1993, p. 91, 36.)

Official Code of Georgia Annotated Copyright 1982 – 2000 State of Georgia.

# **Campaign Disclosure Statement**

Applicant Owner



# **Community Development**

4800 Ashford Dunwoody Road | Dunwoody, GA 30338 Phone: (678) 382-6800 | Fax: (770) 396-4828

Have you, within the two years immediately preceding the filing of this application, made campaign contributions aggregating \$250.00 or more to a member of the City of Dunwoody City Council or a member of the City of Dunwoody Planning Commission?

☐ YES ☒ NO

	David C. Kirk	1/0				
Signatu	re:	Lile	Date:5   20	12022		
Address	s: Troutman Pepper Hamilton Sanders	LLP, 600 Peachtree Street, Suite 300				
	If the answer above is yes, please complete the following section:					
Date	Government Official	Official Position	Description	Amount		
·						
		7-				

# Campaign Disclosure Statement



## **Community Development**

4800 Ashford Dunwoody Road | Dunwoody, GA 30338 Phone: (678) 382-6800 | Fax: (770) 396-4828

Have you, within the two years immediately preceding the filing of
this application, made campaign contributions aggregating \$250.00
or more to a member of the City of Dunwoody City Council or a
member of the City of Dunwoody Planning Commission?

☐ YES 💆 NO

App	olicant(Owner:)			
,,,,,,,,,,,,,,,,,,,,,,,,,,,,,,,,,,,,,,	Paul O'Shaughn	nessy		
Signatur	e: Faul (Schauge Massy (Masy 31, 2022 (4:17 EDT)		Date: May 31, 2022	
Address	: PCE Atlanta Office, LLC c/o Grubb P	roperties, 4601 Park Road, Suite 450	Charlotte, North Carolina 28	209
	If the answer abov	ve is yes, please complete the	following section:	
Date	Government Official	Official Position	Description	Amount
	100 TOO TOO TOO TOO TOO TOO TOO TOO TOO T			
			**************************************	

# SPECIAL LAND USE PERMIT APPLICATION



**Community Development** 

4800 Ashford Dunwoody Road | Dunwoody, GA 30338 Phone: (678) 382-6800 | Fax: (770) 396-4828

# **Applicant Information:**

Company Name:	Grubb Properties				
Contact Name:	c/o David C. Kirk				
Address:	Troutman Pepper Hamilto	on Sanders LLP, 6	00 Peachtree Street	t, NE, Suite 3000 Atlanta, Geo	orgia 30308
Phone: 404-885-341	5 Fax: <u>404-962-6794</u>	E	mail:	david.kirk@troutman.com	
Pre-application cor	nference date (required	i):		May 23, 2022	
Owner Information	: □ Check here if same	as applicant			
Owner's Name:	PCE Atlanta Office, LLC - A	Attn: Mr. Paul O'S	haughnessy		
Owner's Address:	c/o Grubb Properties, 4601	Park Road, Suite	450, Charlotte, Nort	th Carolina 28209	
Phone: <u>704-405-1644</u>		Email:		grubbproperties.com	
Property Information	on:			18 347 0	3 010
Property Address:	41, 47, and 53 Perimeter Ce	enter East		18 347 03 Parcel ID: 18 347 03	3 009 3 008
Current Zoning Cla	ssification: PC-2, wit	h conditions		"" <del>"</del>	
Requested Zoning	Classification: PC-2, wit	th modified conditi	ions		
Applicant Affidavit:					
	ertify that I, the applicant (i	if different), am a	or filing additional outhorized to act on	correct and complete. If add materials as specified by the the owner's behalf, pursuan	
Applicant's Signatu		or Grabb Frogeria	s and PCE Aliania		
	ie. Chuic	AMS		Date: 5/20/20	022
Notary:		A sulla	-		
1 1	cribed before me this	dom	_Day of Mau	, 202	27
17.	imela Corai	jen		)	
Signature: 4dm	= 1 = 1 =	5	_	.,,,,,,,,,,,,,,,,,,,,,,,,,,,,,,,,,,,,,,	
My Commission Exp	oires: 8/9/2	025	_	MELA GAMIN	
	τ /			EXPIRES GEORGIA 8/9/2025  *UBLIC ON COUNTING ON COUNTI	Page 7 of 11

rage 7 or 1

# Property Owner(s) Notarized Certification

Property Owner (If Applicable):



**Community Development** 

4800 Ashford Dunwoody Road | Dunwoody, GA 30338 Phone: (678) 382-6800 | Fax: (770) 396-4828

I hereby certify that to the best of my knowledge, this amendment form is correct and complete. If additional materials are determined to be necessary, I understand that I am responsible for filing additional materials as specified by the City of Dunwoody Zoning Ordinance. I certify that the applicant(s) (if different) are authorized to act on my behalf, pursuant to this application and associated actions.

Owner Name:	PCE Atlanta Office, LLC - c/	o Mr. Paul O'Shaughnessy	
Signature: Radio Shalles hassyite	w33, 2022 14:13 EDT	Date: May 31,	2022
Address:	c/o Grubb Properties, 4601 F	Park Road, Suite 450, Charlotte, North Carolina 28209	
Phone: 704-405-1644	_Fax:704-372-9882	_Email: poshaughnessy@grubbproperties.com	
Sworn to and subscr	ibed before me this 31st	Day of May .	, 20 <u>22</u>
Notary Public:	C. Alcione	BECKY C. ALCIONE NOTARY PUBLIC Mecklenburg County North Carolina My Commission Expires 02/12/2027	
Property Owner (If A	pplicable):		
Owner Name:			
Signature:		Date:	
Address:			
Phone:	Fax:	Email:	
Sworn to and subscr	ibed before me this	Day of	_, 20
Notary Public:			
Property Owner (If A	pplicable):		
Owner Name:			
Signature:	·····	Date:	
Address:			
Phone:	Fax:	Email:	
Sworn to and subscr	ibed before me this	Day of	_, 20
Notary Public:			

# Campaign Disclosure Ordinance



**Community Development** 

4800 Ashford Dunwoody Road | Dunwoody, GA 30338 Phone: (678) 382-6800 | Fax: (770) 396-4828

Campaign Disclosure Ordinance

Please read the law and complete the Campaign Disclosure Statement on the following page if you are requesting an amendment.

GA Citation/Title
GA Code 36-67A-3, Disclosure of campaign contributions
\*38069 Code, 36-67A-3

CODE OF GEORGIA TITLE 36. LOCAL GOVERNMENT PROVISIONS APPLICABLE TO COUNTIES AND MUNICIPAL CORPORATIONS CHAPTER 67A. CONFLICT OF INTEREST IN ZONING ACTIONS (Current through 2000 General Assembly)

36-67A-3 Disclosure of campaign contributions.

- a) When any applicant for rezoning action has made, within two years immediately preceding the filing of that applicant's application for the rezoning action, campaign contributions aggregating \$250.00 or more to a local government official who will consider the application, it shall be the duty of the applicant to file a disclosure report with the governing authority of the respective local government showing:
  - 1) The name and official position of the local government official to whom the campaign contribution was made; and
  - 2) The dollar amount and description of each campaign contribution made by the applicant to the local government official during the two years immediately preceding the filing of the application for the rezoning action and the date of each such contribution.
- b) The disclosures required by subsection (a) of this Code section shall be filed within ten days after the application for the rezoning action is first filed.
- c) When any opponent of a rezoning action has made, within two years immediately preceding the filing of the rezoning action being opposed, campaign contributions aggregating \$250.00 or more to a local government official of the local government which will consider the application, it shall be the duty of the opponent to file a disclosure with the governing authority respective local government showing:
  - 1) The name and official position of the local government official to whom the campaign contribution was made; and
  - 2) The dollar amount and description of each campaign contribution made by the opponent to the local government official during the two years immediately preceding the filing of the application for the rezoning action and the date of each such contribution.
- d) The disclosure required by subsection (c) of this Code section shall be filed at least five calendar days prior to the

first hearing by the local government of any of its agencies on the rezoning application.

(Code 1981, 36-67A-3, enacted by Ga. L. 1986, p. 1269, 1; Ga. L. 1991, p. 1365, 1; Ga. L. 1993, p. 91, 36.)

Official Code of Georgia Annotated Copyright 1982 – 2000 State of Georgia.

# **Campaign Disclosure Statement**



# **Community Development**

4800 Ashford Dunwoody Road | Dunwoody, GA 30338 Phone: (678) 382-6800 | Fax: (770) 396-4828

Have you, within the two years immediately preceding the filing of
this application, made campaign contributions aggregating \$250.00
or more to a member of the City of Dunwoody City Council or a
member of the City of Dunwoody Planning Commission?

☐ YES ☒ NO

Applicant (Owner:)			
Paul O'Shaughnessy			
Signature:		Date: May 31, 2022	
Address: PCE Atlanta Office, LLC, c/o Grubb P	roperties, 4601 Park Road, Suite 450		
If the answer above is yes, please comp	plete the following section:		
	rate the following acction.		
Date Government Official	Official Position	Description	Amount

# **Campaign Disclosure Statement**



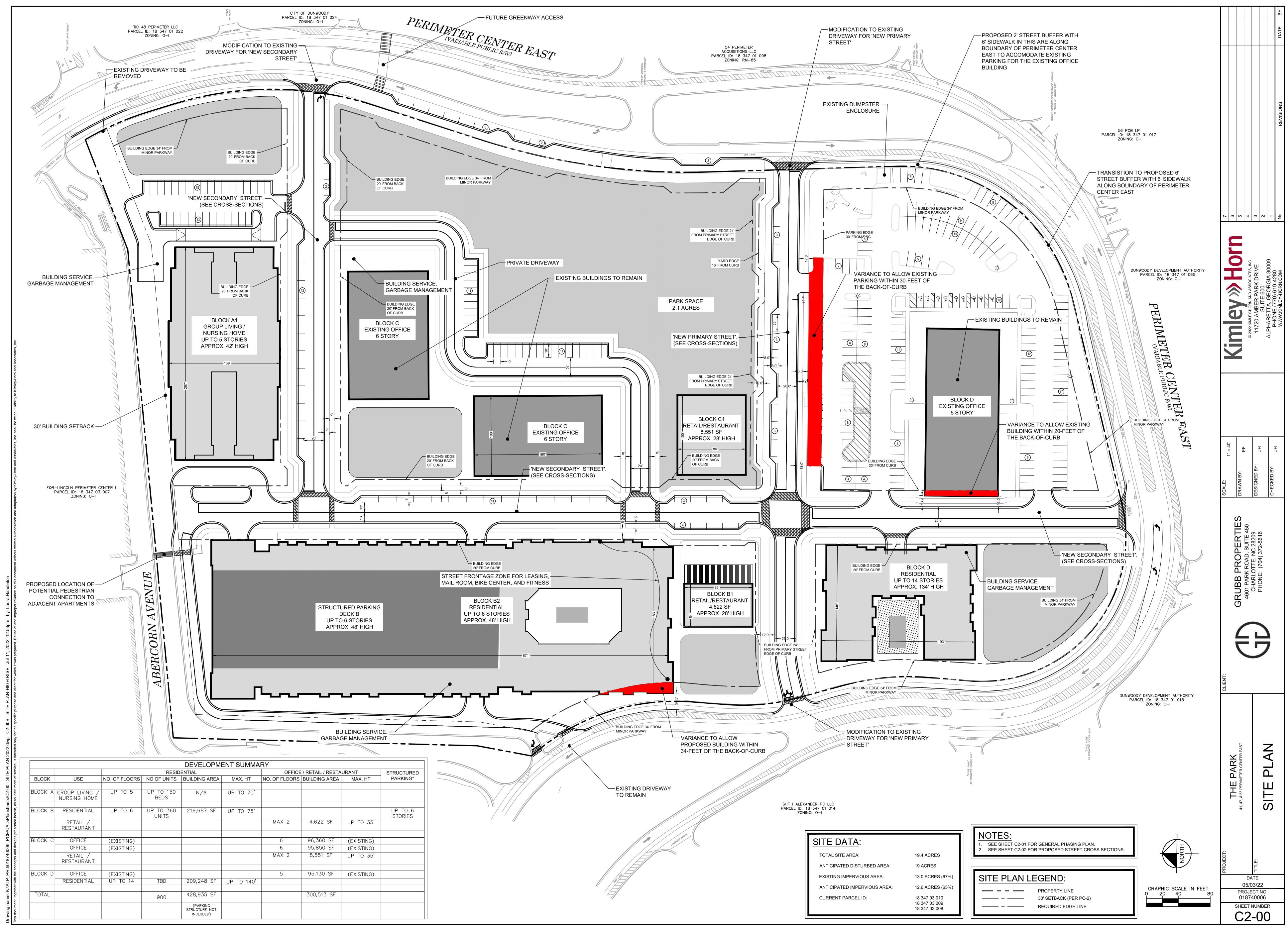
## **Community Development**

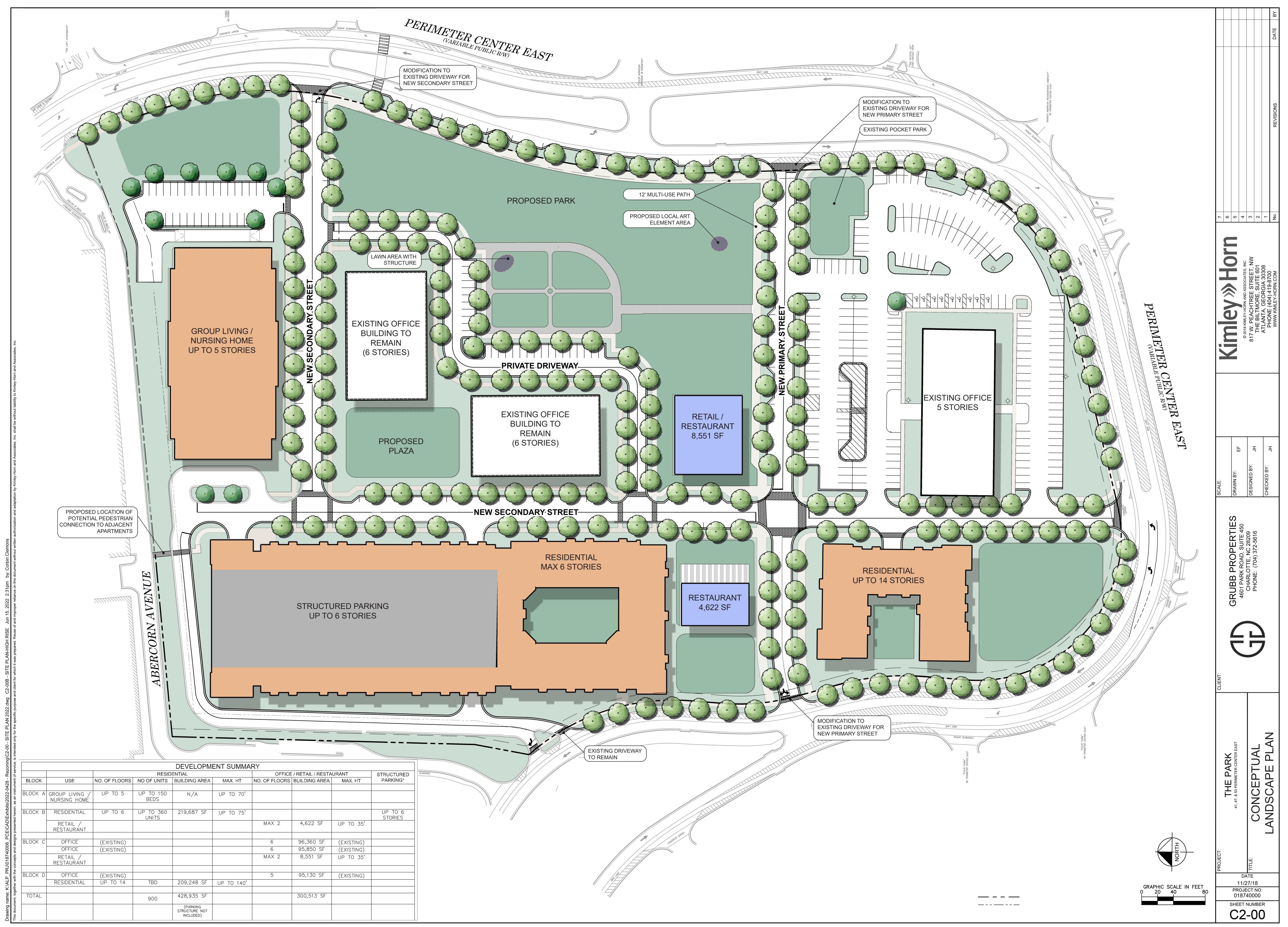
4800 Ashford Dunwoody Road | Dunwoody, GA 30338 Phone: (678) 382-6800 | Fax: (770) 396-4828

Have you, within the two years immediately preceding the filing of this application, made campaign contributions aggregating \$250.00 or more to a member of the City of Dunwoody City Council or a member of the City of Dunwoody Planning Commission?

☐ YES ☒ NO

Applican	Owner: David C. Kirk	1.2.0		
Signatur	e: Dur C	Link	Date: 5/70/7	207Z
Address	Troutman Pepper Hamilton Sanders L	LP, 600 Peachtree Street, NE, Suite		
			, a songett	
If the an	swer above is yes, please comp	lete the following section:		
Date	Government Official	Official Position	Description	Amount
*				
<del></del>				





Troutman Pepper Hamilton Sanders LLP 600 Peachtree Street NE, Suite 3000 Atlanta, GA 30308-2216

troutman.com



David C. Kirk david.kirk@troutman.com

July 11, 2022

### **VIA ELECTRONIC DELIVERY**

Ms. Madalyn Smith, Senior Planner City of Dunwoody 4800 Ashford Dunwoody Road Dunwoody, Georgia 30338

Re: Rezoning Application for 41, 47, and 53 Perimeter Center East (Park at Perimeter Center East) – REVISED LETTER OF INTENT

Dear Ms. Smith:

This letter supplements and replaces the original Letter of Intent submitted to the City of Dunwoody, dated June 7, 2022, and is accompanied by a revised Site Plan, Conceptual Landscape Plan, and Environmental Analysis Form.

On behalf of the property owner PCE Atlanta Office, LLC, a Delaware limited liability company (the "Owner") and Grubb Properties (the "Applicant"), I am pleased to provide for review by the City of Dunwoody an application to modify the conditions of zoning for the above-referenced property (the "Subject Property"). In addition, under separate cover, I am providing an application for six Special Land Use Permits ("SLUPs") because: (1) the Project includes a multi-unit rental residential building, (2) the Project includes an age-restricted multi-unit rental residential building, (3) the project contains a proposed medical use (nursing facility), and the Project requires three minor variations from dimensional requirements associated with street frontages. The requested rezoning and related SLUPs will provide for the redevelopment of the approximately 19.4-acre Subject Property, which currently contains three low-rise office buildings and an extensive surface parking field with limited pedestrian amenities, into a vibrant mixed-use development providing an attractive, sustainable, functional and pedestrian-friendly environment; a mix of high-quality office, residential, medical, and accessory retail uses; along with adequate structured and on-street parking, and including significant associated green space, the centerpiece of which will be a new 2-acre park space.

Included with this letter is a completed Rezoning Application bearing all necessary notarized signatures of the Owner and Applicants. As we discussed during our pre-application meeting, we will provide payment for the Rezoning application fee and sign fee upon receipt of the invoice from your office.

**Ms. Madalyn Smith, Senior Planner** July 11, 2022 Page 2



Attached to the original Rezoning application were the following supplemental materials required by the City of Dunwoody:

- A Conceptual Site Plan containing all information required by Section 27-87(c)(2) of the City of Dunwoody's Zoning Ordinance (Exhibit "A");
- A preliminary Conceptual Landscape Plan (Exhibit "B");
- A Survey (including a Tree Survey) and Legal Descriptions of the Subject Property (Exhibit "C");
- A Neighbor Communications Summary Report (Exhibit "D");
- A Completed Environmental Site Analysis Form (Exhibit "E");
- Site Photos (Exhibit "F")
- The list of conditions approved by the Mayor and Council on December 10, 2018, showing the proposed changes requested in connection with this Application (Exhibit "G").

Included with this revised Letter of Intent are a revised Site Plan (Exhibit "A"), Conceptual Landscape Plan (Exhibit "B"), and Environmental Site Analysis Form (Exhibit "E"). The Rezoning Application Form and additional supplemental materials required by the City of Dunwoody remain unchanged at this time from the initial submittal. The Owner and Applicant acknowledge changes may be made to the Conceptual Site Plan and other elements of this application for the proposed redevelopment through interaction with staff and City officials during the review of the project, as well as from internal reviews and ongoing coordination with the community and other interested parties.

### **Project Background**

On December 10, 2018, the Mayor and Council of the City of Dunwoody approved the rezoning of the Subject Property from its previous O-I (Office-Institutional) zoning classification to the PC-2 (Perimeter Center District – Subarea 2) zoning classification to allow for the development of up to 700,000 square feet of office space in three multi-story buildings, up to 900 owner-occupied residential units in four stand-alone multi-story buildings, together with accessory space, three associated parking structures (one of which was to be lined with residential units), and extensive greenspace, including a two-acre park feature. At the same time, the Mayor and Council approved two Special Land Use Permits, one because the project qualified as a Development of Regional Impact ("DRI") and another to modify the "build-to-zone" of a general building. The Applicant proposes no changes to the approved SLUPs at this time.

**Ms. Madalyn Smith, Senior Planner** July 11, 2022 Page 3



In the intervening years, the Owner has tried numerous avenues, without success, to raise interest in and financing for the "for sale" residential component of the original project. While interest in the financing and development of rental residential units has remained high, the Owner has found no financing or development partners for owner-occupied multi-family units ("condos"). During this time, the Owner also engaged in discussions with ProMedica, a not-for-profit Ohio-based health and well-being organization which has recently entered into a joint venture with Emory Healthcare to develop two skilled nursing and rehabilitation centers in the metropolitan Atlanta area. If the applications to modify the conditions of zoning and approve the requested Special Land Use Permits are approved by the Mayor and Council, one such facility would be located on the Subject Property in place of an originally approved residential tower and adjacent parking deck.

### **Description of the Proposed Project**

As a result of the opportunity presented by ProMedica and market forces which support only the development of rental multi-family residential units, rather than condos, the proposed project (the "Project") has changed since the original 2018 approval. Accordingly, the currently proposed Project consists of the redevelopment of a 19.4-acre tract that currently contains three multi-story office towers and associated surface parking into a unified and vibrant mixed-use development. All three of the existing office buildings, comprising approximately 285,000 square feet of office space, are planned to remain, with the potential repurposing of some ground floor space for accessory retail uses. New development will consist of the new ProMedica medical building containing up to 150 beds and approximately 90,000 square feet of overall space; 2 new rental residential buildings including up to 610 total multifamily units (approximately 250 of which would be age-restricted); along with associated street front and stand-alone amenity, retail, and restaurant space, approximately 1,227 parking spaces at street level and within a parking deck, streetscape, landscape, green space, and pedestrian improvements.

To redevelop the Subject Property in the proposed unified manner and provide the flexibility for the Project to reflect the emerging vision of the Perimeter Center area as a pedestrian-friendly, mixed-use environment with connectivity other destinations in the area, the Applicant has requested the new Site Plan be approved, the conditions of approval originally attached to the Subject Property in 2018 be modified, and additional Special Land Use Permits be approved. The Applicant is expressly <u>not</u> requesting the Subject Property be rezoned from its existing the PC-2 (Perimeter Center District, Subarea 2) zoning classification. The Project will be developed in phases. If approved by the Mayor and Council, it is anticipated construction will begin in 2023 and Project build-out will be achieved within approximately 5 - 8 years, depending on market conditions.



The following table illustrates the change in Project elements as well as intensity:

Use	Approved Project	Proposed Project	<u>Change</u>
Office	700,000 sf in two existing 5 – 6 story buildings and one new building up to 20 stories high	285,000 sf in three existing 5 – 6 story buildings	Reduction of 415,000 sf of office space
Residential	900 units ("for sale") in four multi-story buildings	360 units ("for rent") and 250 age-restricted units ("for rent") in two multi-story buildings	Reduction of 290 units and two residential buildings
Medical/Nursing	0 beds	150 beds	Increase of 150 beds
Parking Spaces	2,393 spaces – surface parking and three structures	1,227 spaces – surface parking and one parking structure	Reduction of 1,166 spaces and two parking structures
Retail/Restaurant	Street front active uses only	13,180 sf in two standalone two-story buildings, plus street front active uses	Increase of 13,180 sf of standalone retail or restaurant space

### **Zoning Map Amendment Review and Approval Criteria**

As set forth in Section 27-335(b) of the Zoning Ordinance, proposed Zoning Map Amendments are evaluated in light of the following review and approval criteria.

# a. Whether the zoning proposal is in conformity with the policy and intent of the comprehensive plan.

The zoning proposal conforms to the vision, goals, and policies of City of Dunwoody's 2020 - 2040 Comprehensive Plan (the "Plan") and, in particular, a number of the Plan's overarching goals and the portions of the Plan addressing the Perimeter Center Character Area.

The proposed Project supports the vision of the Plan to help make Dunwoody a "dynamic regional destination and a community where all people can thrive – with a balanced mix of urban and suburban environments and amenities; high quality employment; equitable

**Ms. Madalyn Smith, Senior Planner** July 11, 2022 Page 5



housing and transportation options; a commitment to sustainability; and best in class infrastructure, facilities, and services" through the creation of a mixed-use, pedestrian-friendly development containing first-class office, residential, medical facilities, standalone restaurant/retail space, and accessory retail/active space in an attractive, sustainable, walkable environment with easy access to other transportation modes.

These elements of the Project support the Plan's overarching goals to "foster a business friendly climate," and to "leverage Dunwoody's location." Much of the current extensive field of surface parking on the Subject Property will be eliminated as part of the redevelopment, thus satisfying additional stated goals of the Plan, to "redevelop target areas," such as the Perimeter Center area, and to "maintain and strengthen the commitment to sustainable practices." The range of residential options and other Project amenities will support the Plan's goals to "maintain and enhance residential amenities and housing types," to "expand housing choice and make aging in place an achievable reality," and to "cultivate and expand access to art and culture" through public art and possible programming in the new park.

The design of the proposed Project will foster pedestrian movements both internally and from the Subject Property to nearby transit, retail, restaurant, and housing opportunities, while providing easily accessible and safe off-street parking for automobile commuters and visitors, thus supporting the Plans goal to "promote connectivity and choice for all modes of travel."

As required by the Perimeter Center Overlay District's regulations, the proposed Project also will support the Plan's call for high-quality design and materials. The Plan's vision for the addition of public gathering spaces and pocket parks will be satisfied through the creation of a mix of landscaped and hardscaped plazas, parkways, and outdoor spaces within the Project that will provide pedestrian linkages to existing and proposed civic and green space in the surrounding area. The centerpiece of the Project, a 2-acre park space, will offer much-needed green space to occupants of the Project, visitors, and the public at large, thus supporting the goal of the Plan to "expand parks and greenspace and improve recreational opportunities."

In addition to its conformity with the Plan's policy and intent, the proposed Project also satisfies several of the goals and objectives of the Perimeter Center Livable Centers Initiative Study (the "LCI Study") and updates performed by the City in cooperation with the DeKalb Perimeter Community Improvement District ("DPCID"). The proposed Project will provide internal pedestrian connectivity between the office, residential, medical, retail/restaurant, and park components of the development. In addition, pedestrian improvements will enhance pedestrian and green space connectivity external to the Project to other nearby developments, the MARTA system, and the emerging network of parks in the area, including the City's "Perimeter Center East Park" located just to the east of the Project.

Replacement of much of the extensive surface parking lot on the Subject Property with a vibrant, integrated, mixed-use development will stand as a model for retrofitting sites developed using outdated suburban models that favored single-occupant vehicle traffic and ignored the

**Ms. Madalyn Smith, Senior Planner** July 11, 2022 Page 6



potential benefits of a vibrant pedestrian environment. The proposed Project will provide a sense of place for residents, as well as workers and visitors to the development through plazas, walkways, green space, and an active pedestrian environment. Overall, the proposed Project intends to transform the Subject Property from an under-utilized suburban office model to a vibrant urban environment that takes advantage of and enhances both internal and external connections to transit, housing, and other nearby developments in the area.

# b. Whether the zoning proposal will permit a use that is suitable in view of the use and development of adjacent and nearby properties.

The zoning proposal will allow for uses that are not only suitable in light of the use and development of adjacent and nearby properties but also compatible with and supportive of the use and development of such properties. Adjacent and nearby properties currently are developed to include a mix of office buildings, town homes, and multi-family residential buildings. The proposed use of the Subject Property as a high-quality mixed-use development will provide job opportunities for those living in nearby residential developments; housing opportunities for nearby workers seeking to live near their job as well as for seniors seeking to downsize while remaining in a vibrant, active environment; retail, dining, and recreational opportunities for nearby residents and workers alike; and enhanced pedestrian and bicycle connectivity within the Project itself and to nearby developments and transit services.

# c. Whether the property to be affected by the zoning proposal has a reasonable economic use as currently zoned.

While the Subject Property has some economic use as currently zoned in the PC-2 classification, the conditions attached to such current zoning – particularly those that prohibit the meaningful inclusion of "for rent" multi-family housing - unnecessarily limit the Owner's and Applicant's ability to create the type of development proposed herein that will support and help achieve the City's goals as expressed in the Plan and benefit the City and its residents as a whole, in addition to the Owner. Because of these limitations, the Subject Property is the worst performing asset in the Grubb Properties portfolio.

# d. Whether the zoning proposal will adversely affect the existing use or usability of adjacent or nearby property.

The zoning proposal will have no adverse impact on adjacent or nearby properties and, in fact, will enhance the use, usability, and value of such properties by allowing for the creation of a high-quality mixed-use development that will provide job opportunities, accessible housing, healthcare facilities, increased green space, and enhanced pedestrian and bicycle connections to points within the Project, to surrounding developments in the Perimeter Center Character Area, and to nearby transit.



e. Whether there are other existing or changing conditions affecting the use and development of the property that provide supporting grounds for either approval or disapproval of the zoning proposal.

As the Perimeter Center area has evolved into one of the more desirable business locations in the Atlanta region, the density of development has increased and a more urban development form has emerged, both through the natural progression of development and through the guiding hand of a regulatory environment that encourages mixed-use development and greater pedestrian connectivity.

In addition, the regulatory environment has evolved, with the City, the DeKalb Perimeter Community Improvement District, and stakeholders in the area developing new zoning regulations, including both the PC-2 regulations and the Perimeter Center Overlay District regulations, intended to transform the Perimeter Center area into a vibrant activity center that is livable and pedestrian-friendly. This Project supports the City's goals of attractive building design, enhanced residential and employment opportunities, increased and enhanced greenspace, and active street-level and pedestrian amenities in the Perimeter Center area. The Owner and Applicant respectfully submit the proposed Project is consistent with these regulatory changes and supports the vision such policies and regulations are intended to achieve.

f. Whether the zoning proposal will adversely affect historic buildings, sites, districts, or archeological resources.

There are no known historic buildings, sites, districts or archeological resources on or adjacent to the Subject Property. Accordingly, the zoning proposal will have no adverse effect on any such historic or archeological resources.

g. Whether the zoning proposal will result in a use that will or could cause an excessive or burdensome use of existing streets, transportation facilities, utilities, or schools.

The zoning proposal will not result in a use that overburdens surrounding streets, transportation facilities, utilities, or schools. In connection with the previously submitted application, the impact of the proposed development on surrounding transportation facilities was thoroughly evaluated under the Development of Regional Impact ("DRI") Review process. The results of the DRI Review were previously provided to the City and remain valid. Enhancements to the pedestrian and bicycle network provided in connection with the Project, as reflected in the conditions of zoning, will allow workers and visitors alike to walk or bike to and from nearby residential and commercial developments. Utilities such as water, sewer, natural gas, electricity, and telecommunications are available in the area and are believed to have sufficient capacity to serve the proposed development.



With regard to the anticipated impact on area schools, the applicant previously commissioned an independent analysis of the Project's impact on nearby public schools. That analysis, carried out under the assumption the Project would include up to 900 residential units, concluded that, among other things, the Project would add only 110 students over a ten-year period and will have a "very substantial net positive fiscal impact" on the DeKalb County school system. As currently proposed, the number of units that potentially could contain school-aged children has been reduced to 360. A proportional decline in school-aged children would mean the newly proposed Project would add approximately 44 students over a ten-year period while still contributing substantial revenue to the school system.

#### Conclusion

As demonstrated above and through the accompanying documentation, the Applicant respectfully submits the proposed modifications to the site plan and previously approved conditions requested in connection with this Project fully meet the review and approval criteria established by the City. Should you believe any additional information would be helpful to your review of this application, please do not hesitate to let me know and I will work with our team to respond in a timely manner. Accordingly, on behalf of the Applicant and Owner, I respectfully request the approval of the aforementioned application.

I appreciate your thoughtful consideration of this request, I would be happy to answer any questions you may have, and I look forward to working with you on this exciting and important redevelopment project.

Dan C.

Sincerely,

David C. Kirk

/dck

Troutman Pepper Hamilton Sanders LLP 600 Peachtree Street NE, Suite 3000 Atlanta, GA 30308-2216

troutman.com



David C. Kirk david.kirk@troutman.com

July 11, 2022

#### **VIA ELECTRONIC DELIVERY**

Ms. Madalyn Smith, Senior Planner City of Dunwoody 4800 Ashford Dunwoody Road Dunwoody, Georgia 30338

Re: Special Land Use Permit Applications for 41, 47, and 53 Perimeter Center East (Park at Perimeter Center East) – REVISED LETTER OF INTENT

Dear Ms. Smith:

This letter supplements and replaces the original SLUP Letter of Intent submitted to the City of Dunwoody, dated June 7, 2022, and is accompanied by a revised Site Plan and Conceptual Landscape Plan.

On behalf of the property owner PCE Atlanta Office, LLC, a Delaware limited liability company (the "Owner") and Grubb Properties (the "Applicant"), and in connection with an application to modify the conditions of zoning for the above-referenced property (the "Subject Property"), I am pleased to provide for review by the City of Dunwoody the attached application for six Special Land Use Permits ("SLUPs"). The application for these SLUPs is submitted, first, because: (1) the Project includes a multi-unit rental residential building, (2) the Project includes an age-restricted multi-unit rental residential building, and (3) the project contains a proposed medical use (nursing facility), so a SLUP is required for each of these uses by the Use Table contained in Figure 27-104-6 of the Zoning Ordinance.

In addition, the application requests three SLUPs to accommodate slight dimensional variations from the requirements of the Zoning Ordinance as follows:

- A SLUP is requested to reduce the required minimum depth of frontage of a small portion of a general building (Block B2 Residential) from a "Minor Parkway," Perimeter Center East, from 34 feet, as required by Section 27-98.(b)(6)b, and as provided in Figure 27-98-11, to 20 feet;
- A SLUP is requested to reduce the required distance of the western façade of an existing building (Block D Existing 5-story Office Building) from the proposed new Secondary Street from 20 feet, as required by as required by Section 27-98.(b)(8)b, and



as provided in Figure 27-98-28, to 13 feet; and

 A SLUP is requested to allow surface parking associated with the existing Block D office building to be within 12 feet of the back of curb of the proposed new Primary Street, instead of the 30 feet as required by Section 27-98.(b)(7)b, and as provided in Figure 27-98-18.

The requested rezoning and related SLUPs will provide for the redevelopment of the approximately 19.4-acre Subject Property, which currently contains three low-rise office buildings and an extensive surface parking field with limited pedestrian amenities, into a vibrant mixed-use development providing an attractive, sustainable, functional and pedestrian-friendly environment; a mix of high quality office, residential, medical, and accessory retail uses; along with adequate structured and on-street parking, and including significant associated green space, the centerpiece of which will be a new 2-acre park space.

Included with this revised Letter of Intent are a revised Site Plan (Exhibit "A") and Conceptual Landscape Plan (Exhibit "B"). The SLUP Application Form and additional supplemental materials required by the City of Dunwoody in support of this application remain unchanged at this time from the initial submittal. The Owner and Applicant acknowledge additional changes may be made to the Conceptual Site Plan and other elements of this application for the proposed redevelopment through interaction with staff and City officials during the review of the project, as well as from ongoing coordination with the community and other interested parties.

#### **Project Background**

On December 10, 2019, the Mayor and Council of the City of Dunwoody approved the rezoning of the Subject Property from its previous O-I (Office-Institutional) zoning classification to the PC-2 (Perimeter Center District – Subarea 2) zoning classification to allow for the development of up to 700,000 square feet of office space in three multi-story buildings, up to 900 owner-occupied residential units in four stand-alone multi-story buildings, together with accessory space, associated parking structures (one of which was to be lined with residential units), and extensive greenspace, including a two-acre park feature. At the same time, the Mayor and Council approved two Special Land Use Permits, one because the project qualified as a Development of Regional Impact ("DRI") and another to modify the "build-to-zone" of a general building. The Applicant proposes no changes to these approved SLUPs at this time.

In the intervening years, the Owner has tried numerous avenues, without success, to raise interest in and financing for the residential component of the original project. While interest in the financing and development of rental residential units remains high, the Owner has found no financing or development partners for owner-occupied multi-family units ("condos"). During this time, the Owner also engaged in discussions with ProMedica, a not-for-profit Ohiobased health and well-being organization which has recently entered into a joint venture with



Emory Healthcare to develop two skilled nursing and rehabilitation centers in the metropolitan Atlanta area. If the applications to modify the conditions of zoning and approve the requested Special Land Use Permits are approved by the Mayor and Council, one such facility would be located on the Subject Property in place of an originally approved residential tower and adjacent parking deck.

#### **Description of the Proposed Project**

As a result of the opportunity presented by ProMedica and market forces which support only the development of rental multi-family residential units, rather than condos, the proposed project (the "Project") has changed since the original 2018 approval. Accordingly, the currently proposed Project consists of the redevelopment of a 19.4-acre tract that currently contains three multi-story office towers and associated surface parking into a unified and vibrant mixed-use development. All three of the existing office buildings, comprising approximately 285,000 square feet of office space, are planned to remain, with the potential repurposing of some ground floor space for accessory retail uses. New development will consist of the new ProMedica medical building containing up to 150 beds and approximately 90,000 square feet of overall space; 2 new residential buildings including up to 610 total multifamily units (approximately 250 of which would be age-restricted); along with associated street front and stand-alone amenity, retail, and restaurant space; approximately 1,227 parking spaces at street level and within a parking deck, streetscape, landscape, green space, and pedestrian improvements.

To redevelop the Subject Property in the proposed unified manner and provide the flexibility for the Project to reflect the emerging vision of the Perimeter Center area as a pedestrian-friendly, mixed-use environment with connectivity other destinations in the area, the Applicant has requested the new Site Plan be approved, the conditions of approval originally attached to the Subject Property in 2018 be modified, and additional Special Land Use Permits be approved. The Applicant is expressly <u>not</u> requesting the Subject Property be rezoned from its existing the PC-2 (Perimeter Center District, Subarea 2) zoning classification. The Project will be developed in phases. If approved by the Mayor and Council, it is anticipated construction will begin in 2023 and Project build-out will be achieved within approximately 5 - 8 years, depending on market conditions.

The following table illustrates the change in Project elements as well as intensity:

<u>Use</u>	Approved Project	Proposed Project	Change
Office	700,000 sf in two existing 5 – 6 story buildings and one new building up to 20 stories high	285,000 sf in three existing 5 – 6 story buildings	Reduction of 415,000 sf of office space



Residential	900 units ("for sale") in four multi-story buildings	360 units ("for rent") and 250 age-restricted units ("for rent") in two multi-story buildings	<b>Reduction</b> of 290 units and two residential buildings
Medical/Nursing	0 beds	150 beds	Increase of 150 beds
Parking Spaces	2,393 spaces – surface parking and three structures	1,227 spaces – surface parking and one parking structure	Reduction of 1,166 spaces and two parking structures
Retail/Restaurant	Street front active uses only	13,180 sf in two standalone two-story buildings, plus street front active uses	Increase of 13,180 sf of standalone retail or restaurant space

#### **Description of Requested Special Land Use Permits**

Because the proposed project includes a multi-unit rental residential component, an agerestricted multi-unit rental residential component, and a medical/nursing facility, the Applicant is required to submit Special Land Use Permit ("SLUP") requests for each of these uses, as required by the Use Table contained in Figure 27-104-6 of the Zoning Ordinance. In addition, as described above, three SLUPs are requested to accommodate dimensional variations from the requirements of the Zoning Ordinance.

#### **Special Land Use Permit Review and Approval Criteria**

As set forth in Section 27-359 of the Zoning Ordinance, proposed Special Land Use Permits are evaluated in light of the following review and approval criteria.

#### a. Whether the proposed use is consistent with the policies of the comprehensive plan.

The proposed Project conforms to the vision, goals, and policies of City of Dunwoody's 2020 - 2040 Comprehensive Plan (the "Plan") and, in particular, a number of the Plan's overarching goals and the portions of the Plan addressing the Perimeter Center Character Area.

The proposed Project supports the vision of the Plan to help make Dunwoody a "dynamic regional destination and a community where all people can thrive – with a balanced mix of urban and suburban environments and amenities; high quality employment; equitable housing and transportation options; a commitment to sustainability; and best in class infrastructure, facilities, and services" through the creation of a mixed-use, pedestrian-friendly development containing first-class office, residential, medical facilities, standalone



restaurant/retail space, and accessory retail/active space in an attractive, sustainable, walkable environment with easy access to other transportation modes.

These elements of the Project support the Plan's overarching goals to "foster a business friendly climate," and to "leverage Dunwoody's location." Much of the current extensive field of surface parking on the Subject Property will be eliminated as part of the redevelopment, thus satisfying additional stated goals of the Plan, to "redevelop target areas," such as the Perimeter Center area, and to "maintain and strengthen the commitment to sustainable practices." The range of residential options and other Project amenities will support the Plan's goals to "maintain and enhance residential amenities and housing types," to "expand housing choice and make aging in place an achievable reality," and to "cultivate and expand access to art and culture" through public art and possible programming in the new park.

The design of the proposed Project will foster pedestrian movements both internally and from the Subject Property to nearby transit, retail, restaurant, and housing opportunities, while providing easily accessible and safe off-street parking for automobile commuters and visitors, thus supporting the Plans goal to "promote connectivity and choice for all modes of travel."

As required by the Perimeter Center Overlay District's regulations, the proposed Project also will support the Plan's call for high-quality design and materials. The Plan's vision for the addition of public gathering spaces and pocket parks will be satisfied through the creation of a mix of landscaped and hardscaped plazas, parkways, and outdoor spaces within the Project that will provide pedestrian linkages to existing and proposed civic and green space in the surrounding area. The centerpiece of the Project, a 2-acre park space, will offer much-needed green space to occupants of the Project, visitors, and the public at large, thus supporting the goal of the Plan to "expand parks and greenspace and improve recreational opportunities."

In addition to its conformity with the Plan's policy and intent, the proposed Project also satisfies several of the goals and objectives of the Perimeter Center Livable Centers Initiative Study (the "LCI Study") and updates performed by the City in cooperation with the DeKalb Perimeter Community Improvement District ("DPCID"). The proposed Project will provide internal pedestrian connectivity between the office, residential, medical, retail/restaurant, and park components of the development. In addition, pedestrian improvements will enhance pedestrian and green space connectivity external to the Project to other nearby developments, the MARTA system, and the emerging network of parks in the area, including the City's "Perimeter Center East Park" located just to the east of the Project.

Replacement of much of the extensive surface parking lot on the Subject Property with a vibrant, integrated, mixed-use development will stand as a model for retrofitting sites developed using outdated suburban models that favored single-occupant vehicle traffic and ignored the potential benefits of a vibrant pedestrian environment. The proposed Project will provide a sense of place for residents, as well as workers and visitors to the development through plazas, walkways, green space, and an active pedestrian environment. Overall, the proposed Project



intends to transform the Subject Property from an under-utilized suburban office model to a vibrant urban environment that takes advantage of and enhances both internal and external connections to transit, housing, and other nearby developments in the area.

### b. Whether the proposed use complies with the requirements of the City of Dunwoody's Zoning Ordinance.

The proposed use of the Subject Property as a high-quality mixed-use development is consistent with the intent and requirements of the PC-2 zoning district which are intended to foster "employment uses, residential buildings, and limited shopfront retail and services." As noted on the development statistics table on the Conceptual Site Plan (Exhibit "A"), the proposed development conforms to the use mix, height requirements, street and block configuration, site coverage, and open space requirements of the PC-2 District, with only the slight modifications to certain dimensional requirements as requested in the SLUPs.

## c. Whether the proposed site provides adequate land area for the proposed use, including provision of all required open space, off-street parking and other applicable requirements of the subject zoning district.

The 19.4-acre Subject Property is currently underutilized and devotes far too much space to paved surface parking. While some surface parking will remain, the reconfigured site will utilize structured parking to fully meet off-street parking needs over much of the site, will provide for a significant increase in green space – including the creation of a 2-acre park - through the conversion of surface parking, and provide a mix of residential, office, medical, restaurant/retail, and accessory retail uses, all of which can easily be accommodated on the Subject Property.

#### d. Whether the proposed use is compatible with adjacent properties and land uses.

The proposed use of the Property is not only suitable considering the use and development of adjacent and nearby properties but is compatible with and supportive of the use and development of such properties. Adjacent and nearby properties currently are developed to include primarily a mix of office buildings, multi-family residential buildings, and town homes. The proposed use of the Subject Property as a high-quality mixed-use development will provide job opportunities for those living in nearby residential developments, housing opportunities for nearby workers seeking to live near their job as well as for seniors seeking to downsize while remaining in a vibrant, active environment; retail, dining, and recreational opportunities for nearby residents and workers alike, and enhanced pedestrian and bicycle connectivity within the Project itself and to nearby developments and transit services.



e. Whether the proposed use will create adverse impacts upon any adjoining land use by reason of noise, smoke, odor, dust or vibration generated by the proposed development.

The proposed use will not create any such adverse impacts upon any adjoining land uses as the proposed uses in the Project do not generate excessive noise, smoke, odor, dust or vibration. Furthermore, adjacent and nearby properties currently are developed to include a similar, and thus compatible, mix of office buildings, town homes, and multi-family residential buildings.

f. Whether the proposed use will create adverse impacts upon any adjoining land use by reason of the hours of operation of the proposed use.

The proposed use will not create any such adverse impacts upon any adjoining land uses as adjacent and nearby properties currently are developed to include a similar mix of office buildings, town homes, and multi-family residential buildings, with similar hours of operation. In fact, the proposed two-acre park will serve as an amenity not only for the proposed development but for the surrounding community as a whole.

g. Whether the proposed use will create adverse impacts upon any adjoining land use by reason of the manner of operation of the proposed use.

The proposed use will not create any such adverse impacts upon any adjoining land uses as adjacent and nearby properties currently are developed to include a similar mix of office buildings, town homes, and multi-family residential buildings, which have similar operational characteristics to the proposed use of the Property.

h. Whether the proposed use will create adverse impacts upon any adjoining land use by reason of the character of the vehicles or volume of traffic generated by the proposed use.

The proposed use is not anticipated to create any such adverse impacts upon any adjoining land uses as adjacent and nearby properties. The Development of Regional Impact ("DRI") Analysis and Review carried out in connection with the previous proposal fully described and evaluated the traffic impacts of the proposed development and recommended steps and strategies for minimizing any impact on the surrounding road network. Furthermore, the Applicant's commitment to financially support off-site transportation improvements will enhance mobility in the area. The Applicant respectfully submits that the Project's mix of uses will create a live-work environment where car travel may not be necessary for residents who also work on site or nearby. Likewise, the inclusion of convenient pedestrian and bicycle facilities will promote the use of alternative transportation modes and help to minimize vehicular trips.



### i. Whether the size, scale and massing of proposed buildings are appropriate in relation to the size, scale and massing of adjacent and nearby lots and buildings.

The size, scale and massing of the buildings in the proposed Project are appropriate in relation to the size, scale, and massing of adjacent and nearby properties. Adjacent and nearby properties currently are developed to include primarily a mix of office buildings, multi-family residential buildings, and town homes. The massing and height of the buildings on the Project site generally are similar to those of adjacent properties, with the tallest building on the site proposed to be located toward western edge of the Property, further from the single-family residentially zoned areas, and closer to the more intense core of the Perimeter Center area. With regard to the town home development across Perimeter Center East from the Property, the Project's central 2-acre green space lies directly across from such town homes, offering an attractive green space.

### j. Whether the proposed plan will adversely affect historic buildings, sites, districts, or archeological resources.

There are no known historic buildings, sites, districts or archeological resources on or adjacent to the Subject Property. Accordingly, the proposed Project will have no adverse effect on any such historic or archeological resources.

### k. Whether public services, public facilities and utilities – including motorized and non-motorized transportation facilities – are adequate to serve the proposed use.

Public services, public facilities, and utilities – including motorized and non-motorized transportation facilities - are adequate to serve the proposed use. In fact, as part of the proposed Project, non-motorized public facilities will be substantially enhanced through the provision of new multi-use paths and bike lanes on Project drives. In addition, the Project is proposed to create badly-needed green space through the creation of a 2-acre park space as the centerpiece of the development. During the previous zoning review process, the impact of the proposed development on surrounding transportation facilities was evaluated under the Development of Regional Impact Review process which recommended certain improvements included as original conditions or approval. These enhancements to the pedestrian and bicycle network provided in connection with the Project will allow workers and visitors alike to walk and use non-motorized transportation to and from nearby residential and commercial developments. Utilities such as water, sewer, natural gas, electricity and telecommunications are readily available in the area and should have sufficient capacity to serve the proposed development.

# I. Whether adequate means of ingress and egress are proposed, with particular reference to non-motorized and motorized traffic safety and convenience, traffic flow and control and emergency vehicle access.

Careful site design has assured that adequate means of ingress and egress will be provided for non-motorized vehicles, motorized vehicles, pedestrians, and emergency vehicles.



As noted above, as part of the proposed Project, enhancements to the pedestrian and bicycle network provided in connection with the Project, such as new bikes lanes and a multi-use path, will allow workers and visitors alike to walk and use non-motorized transportation within the development as well as to and from nearby residential and commercial developments. In addition, pedestrian facilities along Perimeter Center East will be provided where none exist today. New private streets within the Project will enhance the street network in a manner consistent with the locations and street types set forth in the Perimeter Center Overlay. Finally, the project engineer has worked closely with the appropriate authorities to ensure the site is designed to provide adequate emergency vehicle access throughout the Project.

#### m. Whether adequate provision has been made for refuse and service areas.

Adequate provisions have been made for refuse and service areas serving each of the buildings on the site. As shown on the Site Plan, the proposed new buildings will have refuse and service areas incorporated into the buildings themselves or the parking decks serving such buildings. The existing buildings that are proposed to remain will continue to be served generally in the manner they are currently served with functional enhancements and improvements made as the Project is constructed. Within the pedestrian realm, adequate refuse containers will be provided and any refuse collected on a regular basis.

### n. Whether the proposed building as a result of its proposed height will create a negative shadow effect on any adjoining lot or building.

The proposed buildings should not create any negative shadow effects on any adjoining lots or buildings. The proposed medical building along the eastern side of the Project is not proposed to exceed the permitted height of the PC-2 district. The other new buildings proposed for the Project also meet applicable height requirements and are located on the western portion of the project near similarly-scaled buildings on nearby parcels located across Perimeter Center East. This careful site design is intended to eliminate shadow effects on the single-family residential neighborhoods located well to the east of the Subject Property. In addition, the town home development located across Perimeter Center East directly to the east of the Subject Property will benefit from the proximity to the new 2-acre park space within the Project, which will eliminate any shadow effect on these residences.

#### **Conclusion**

As demonstrated above, the Applicant respectfully submits the proposed Special Land Use Permits requested in connection with this Project fully meet the review and approval criteria established by the City. Accordingly, on behalf of the Applicant, I respectfully request the approval of the accompanying Multi-Unit Rental Residential Special Land Use Permit, the Agerestricted Multi-Unit Rental Residential Special Land Use Permit, and the Skilled Nursing Special Land Use Permit, as well as the slight reductions in dimensional requirements set forth in the remaining three SLUP requests.



I appreciate your thoughtful consideration of these requests, I would be happy to answer any questions you may have, and I look forward to working with you on this exciting and important redevelopment project.

Sincerely,

David C. Kirk

/dck

### **Environmental Site Analysis (ESA) Form – Revised 7/11/22**

#### 1. CONFORMANCE WITH THE COMPREHENSIVE PLAN

The proposed Project consists of the redevelopment of a 19.5-acre tract that currently contains three multi-story office towers and associated surface parking into a unified and vibrant mixed-use development. All three of the existing office buildings, comprising approximately 285,000 square feet of office space, are planned to remain, with the potential repurposing of some ground floor space for accessory retail uses. New development will consist of the new ProMedica medical building containing up to 150 beds and approximately 90,000 square feet of overall space; 2 new residential buildings including up to 610 total multifamily units (approximately 250 of which would be age-restricted); along with associated street front and stand-alone amenity, retail, and restaurant space; approximately 1,227 parking spaces at street level and within a parking deck, streetscape, landscape, green space, and pedestrian improvements.

In addition to the three existing office towers, which will remain, and surface parking fields, the Subject Property currently includes limited internal pedestrian facilities with associated landscaping, landscaped islands in the parking fields, and landscaped areas adjacent to the existing buildings. The site elevation rises substantially from the southern portion of the Subject Property to the north end of the Subject Property.

All surrounding properties are currently developed or under development for a variety of uses. Adjacent property to the south is developed as multi-story office space. The adjacent properties to the east are developed as multi-story office space and a townhome development. The adjacent property to the north is developed as multi-family residential apartment project. The adjacent property to the west is also developed as a multi-family residential apartment project.

Included with the application materials is a conceptual site plan for the proposed project.

The proposed Project conforms to the vision, goals, and policies of City of Dunwoody's 2020 - 2040 Comprehensive Plan (the "Plan") and, in particular, a number of the Plan's overarching goals and the portions of the Plan addressing the Perimeter Center Character Area.

The proposed Project supports the vision of the Plan to help make Dunwoody a "dynamic regional destination and a community where all people can thrive – with a balanced mix of urban and suburban environments and amenities; high quality employment; equitable housing and transportation options; a commitment to sustainability; and best in class infrastructure, facilities, and services" through the creation of a mixed-use, pedestrian-friendly development containing first-class office, residential, medical facilities, standalone restaurant/retail space, and accessory

retail/active space in an attractive, sustainable, walkable environment with easy access to other transportation modes.

These elements of the Project support the Plan's overarching goals to "foster a business friendly climate," and to "leverage Dunwoody's location." Much of the current extensive field of surface parking on the Subject Property will be eliminated as part of the redevelopment, thus satisfying additional stated goals of the Plan, to "redevelop target areas," such as the Perimeter Center area, and to "maintain and strengthen the commitment to sustainable practices." The range of residential options and other Project amenities will support the Plan's goals to "maintain and enhance residential amenities and housing types," to "expand housing choice and make aging in place an achievable reality," and to "cultivate and expand access to art and culture" through public art and possible programming in the new park.

The design of the proposed Project will foster pedestrian movements both internally and from the Subject Property to nearby transit, retail, restaurant, and housing opportunities, while providing easily accessible and safe off-street parking for automobile commuters and visitors, thus supporting the Plans goal to "promote connectivity and choice for all modes of travel."

As required by the Perimeter Center Overlay District's regulations, the proposed Project also will support the Plan's call for high-quality design and materials. The Plan's vision for the addition of public gathering spaces and pocket parks will be satisfied through the creation of a mix of landscaped and hardscaped plazas, parkways, and outdoor spaces within the Project that will provide pedestrian linkages to existing and proposed civic and green space in the surrounding area. The centerpiece of the Project, a 2-acre park space, will offer much-needed green space to occupants of the Project, visitors, and the public at large, thus supporting the goal of the Plan to "expand parks and greenspace and improve recreational opportunities."

In addition to its conformity with the Plan's policy and intent, the proposed Project also satisfies several of the goals and objectives of the Perimeter Center Livable Centers Initiative Study (the "LCI Study") and updates performed by the City in cooperation with the DeKalb Perimeter Community Improvement District ("DPCID"). The proposed Project will provide internal pedestrian connectivity between the office, residential, medical, retail/restaurant, and park components of the development. In addition, pedestrian improvements will enhance pedestrian and green space connectivity external to the Project to other nearby developments, the MARTA system, and the emerging network of parks in the area, including the City's "Perimeter Center East Park" located just to the east of the Project.

Replacement of much of the extensive surface parking lot on the Subject Property with a vibrant, integrated, mixed-use development will stand as a model for retrofitting sites developed using outdated suburban models that favored single-occupant vehicle traffic and ignored the potential benefits of a vibrant pedestrian environment. The proposed Project will provide a sense of place for residents, as well as workers and visitors to the development through plazas, walkways, green space, and

an active pedestrian environment. Overall, the proposed Project intends to transform the Subject Property from an under-utilized suburban office model to a vibrant urban environment that takes advantage of and enhances both internal and external connections to transit, housing, and other nearby developments in the area.

#### 2. ENVIRONMENTAL IMPACTS OF THE PROPOSED PROJECT

- **a. Wetlands** There are no wetlands that exist on the Subject Property based on observation and the National Wetlands Inventory map from the US Fish and Wildlife.
- **b.** Floodplain Based on FEMA Firm Map 13089C0012, effective on May 16, 2013, there are no portions of the Subject Property located within the 100-Year Floodplain.
- **c. Streams/Stream Buffers** There are no streams located on the Subject Property, or within 75' of the Subject Property.
- **d. Slopes exceeding 25 percent over a 10-foot rise in elevation** There are a few areas on the Subject Property where the site slopes are greater than 25 percent over a 10-foot rise in elevation. These areas are located along the perimeter of the area next to Perimeter Center East and along the northwestern property boundary. These areas are a very limited portion of the Subject Property and are not proposed to be impacted given their location.
- **e. Vegetation** Given the developed condition of the Subject Property, there are no significant areas of vegetation on site.
- **f. Wildlife Species (including fish)** Given the developed condition of the Subject Property, there are no wildlife species existing on site.
- **g. Archeological/Historical Sites** There are no known historic buildings, sites, districts or archeological resources on or adjacent to the Subject Property. Accordingly, the zoning proposal will have no adverse effect on any such historic or archeological resources.

#### 3. PROJECT IMPLEMENTATION MEASURES

The following measures will be enforced during implementation of the proposed development program:

- **a. Protection of environmentally sensitive areas** The proposed development has taken into consideration the previously mentioned environmentally sensitive areas. The majority of the existing steep slope areas will be left undisturbed by the proposed site development.
- **b. Protection of water quality** Compliance with current State & City of Dunwoody stormwater code requirements and NPDES requirements during construction and

redevelopment of the site will greatly improve water quality in stormwater discharge flows from the project area.

- **c. Minimization of negative impacts on existing infrastructure** Critical infrastructure will be protected during the redevelopment of the site, with traffic congestion impacts identified and mitigated in coordination with the City of Dunwoody.
- **d. Minimization of impacts on archeological/historically significant areas** There are no known historic buildings, sites, districts or archeological resources on or adjacent to the Subject Property. Accordingly, the zoning proposal will have no adverse effect on any such historic or archeological resources.
- **e. Minimization of negative impacts on environmentally stressed communities** There are no such communities located on or adjacent to the Subject Property. Accordingly, the zoning proposal will have no negative impacts on environmentally stressed communities.
- **f. Creation and preservation of green space and open space** The proposed development will utilize a multi-story medical facility, multi-story residential buildings, and structured parking to reduce the impervious footprint on the site. Additionally, the redevelopment program will provide substantial green space and open space associated with the proposed zoning classification, including a new two-acre park.
- **g.** Protection of citizens from the negative impacts of noise and lighting Due to the location of the Subject Property and the nature of the surrounding uses, it is not anticipated there will be any such impacts.
- h. Protection of parks and recreational green space Existing parks and recreational green space areas will not be impacted by the proposed redevelopment program. In fact, redevelopment of the site as proposed will increase the amount of green space in the City through the addition of a 2-acre central green space, among other landscaping enhancements, and the proposed multi-use path will link to other greenspace in the City.
- **i. Minimization of impacts to wildlife habitats** Given the developed condition of the site, there are no wildlife habitats within the proposed development area.

Troutman Pepper Hamilton Sanders LLP 600 Peachtree Street NE, Suite 3000 Atlanta, GA 30308-2216

troutman.com



David C. Kirk david.kirk@troutman.com

June 7, 2022

#### **VIA ELECTRONIC DELIVERY**

Ms. Madalyn Smith, Senior Planner City of Dunwoody 4800 Ashford Dunwoody Road Dunwoody, Georgia 30338

Re: Special Land Use Permit Applications for 41, 47, and 53 Perimeter Center East (Park at Perimeter Center East)

Dear Ms. Smith:

On behalf of the property owner PCE Atlanta Office, LLC, a Delaware limited liability company (the "Owner") and Grubb Properties (the "Applicant"), and in connection with an application to modify the conditions of zoning for the above-referenced property (the "Subject Property"), I am pleased to provide for review by the City of Dunwoody the attached application for two Special Land Use Permits ("SLUPs"). The application for these SLUPs is submitted because: (1) the Project includes multi-unit rental residential, and (2) the project contains a proposed medical use (nursing facility), so a SLUP is required by the Use Table contained in Figure 27-104-6 of the Zoning Ordinance. The requested rezoning and related SLUPs will provide for the redevelopment of the approximately 19.4-acre Subject Property, which currently contains three low-rise office buildings and an extensive surface parking field with limited pedestrian amenities, into a vibrant mixed-use development providing an attractive, sustainable, functional and pedestrian-friendly environment; a mix of Class A office, residential, medical, and accessory retail uses; along with adequate structured and on-street parking, and including significant associated green space, the centerpiece of which will be a new 2-acre park space.

Included with this letter is a completed Special Land Use Permit Application for both requested Special Land Use Permits (one for the Multi-Unit Rental Residential and the other for the Medical Facility) bearing all necessary notarized signatures of the Owner and Applicants. As we discussed during our pre-application meeting, we will provide payment for the Special Land Use Permit application fee and sign fee upon receipt of the invoice from your office.



Attached to the application are the following supplemental materials required by the City of Dunwoody:

- A Conceptual Site Plan containing all information required by Section 27-87(c)(2) of the Zoning Ordinance, (Exhibit "A");
- A Conceptual Landscape Plan (Exhibit "B"); and
- A Neighbor Communications Summary Report (Exhibit "C").

The Owner and Applicant acknowledge changes may be made to the Conceptual Site Plan and other elements of this application for the proposed redevelopment through interaction with staff and City officials during the review of the project, as well as from ongoing coordination with the community and other interested parties.

#### **Project Background**

On December 10, 2019, the Mayor and Council of the City of Dunwoody approved the rezoning of the Subject Property from its previous O-I (Office-Institutional) zoning classification to the PC-2 (Perimeter Center District – Subarea 2) zoning classification to allow for the development of up to 700,000 square feet of office space in three multi-story buildings, up to 900 owner-occupied residential units in four stand-alone multi-story buildings, together with accessory space, associated parking structures (one of which was to be lined with residential units), and extensive greenspace, including a two-acre park feature. At the same time, the Mayor and Council approved two Special Land Use Permits, one because the project qualified as a Development of Regional Impact ("DRI") and another to modify the "build-to-zone" of a general building. The Applicant proposes no changes to these approved SLUPs.

In the intervening years, the Owner has tried numerous avenues, without success, to raise interest in and financing for the residential component of the original project. While interest in the financing and development of rental residential units is high, the Owner has found no financing or development partners for owner-occupied multi-family units ("condos"). During this time, the Owner also engaged in discussions with ProMedica, a not-for-profit Ohio-based health and well-being organization which has recently entered into a joint venture with Emory Healthcare to develop two skilled nursing and rehabilitation centers in the metropolitan Atlanta area. If the applications to modify the conditions of zoning and approve the requested Special Land Use Permits are approved by the Mayor and Council, one such facility would be located on the Subject Property in place of an originally approved residential tower and adjacent parking deck.

#### **Description of the Proposed Project**

As a result of the opportunity presented by ProMedica and market forces which support only the development of rental multi-family residential units, rather than condos, the proposed



project (the "Project") has changed since the original 2018 approval. Accordingly, the currently proposed Project consists of the redevelopment of a 19.4-acre tract that currently contains three multi-story office towers and associated surface parking into a unified and vibrant mixed-use development. All three of the existing office buildings, comprising approximately 285,000 square feet of office space, are planned to remain, with the potential repurposing of some ground floor space for accessory retail uses. New development will consist of the new ProMedica medical building containing up to 150 beds and approximately 90,000 square feet of overall space; 2 new residential buildings including up to 610 total multifamily units (approximately 250 of which would be age-restricted); along with associated street front and stand-alone amenity, retail, and restaurant space; approximately 1,227 parking spaces at street level and within a parking deck, streetscape, landscape, green space, and pedestrian improvements.

To redevelop the Subject Property in the proposed unified manner and provide the flexibility for the Project to reflect the emerging vision of the Perimeter Center area as a pedestrian-friendly, mixed-use environment with connectivity other destinations in the area, the Applicant has requested the new Site Plan be approved, the conditions of approval originally attached to the Subject Property in 2018 be modified, and two Special Land Use Permits be approved. The Applicant is expressly <u>not</u> requesting Subject Property be rezoned from its existing the PC-2 (Perimeter Center District, Subarea 2) zoning classification. The Project will be developed in phases. If approved by the Mayor and Council, it is anticipated construction will begin in 2023 and Project build-out will be achieved within approximately 5 - 8 years, depending on market conditions.

The following table illustrates the change in Project elements as well as intensity

<u>Use</u>	Approved Project	Proposed Project	<u>Change</u>
Office	700,000 sf in two existing 5 – 6 story buildings and one new building up to 20 stories high	285,000 sf in three existing 5 – 6 story buildings	<b>Reduction</b> of 415,000 sf of office space
Residential	900 units ("for sale") in four multi-story buildings	360 units ("for rent") and 250 age-restricted units ("for rent") in two multi-story buildings	<b>Reduction</b> of 290 units and two residential buildings
Medical/Nursing	0 beds	150 beds	Increase of 150 beds



Parking Spaces	2,393 spaces – surface parking and three structures	1,227 spaces – surface parking and one parking structure	Reduction of 1,166 spaces and two parking structures
Retail/Restaurant	Street front active uses only	13,180 sf in two standalone two-story buildings, plus street front active uses	Increase of 13,180 sf of standalone retail or restaurant space

#### **Description of Requested Special Land Use Permits**

Because the proposed project includes a multi-unit rental residential component (including age-restricted units) and a medical/nursing facility, the Applicant is required to submit Special Land Use Permit ("SLUP") requests for both these uses, as required by the Use Table contained in Figure 27-104-6 of the Zoning Ordinance.

#### Special Land Use Permit Review and Approval Criteria

As set forth in Section 27-359 of the Zoning Ordinance, proposed Special Land Use Permits are evaluated in light of the following review and approval criteria.

#### a. Whether the proposed use is consistent with the policies of the comprehensive plan.

The proposed Project conforms to the vision, goals, and policies of City of Dunwoody's 2015 – 2035 Comprehensive Plan (the "Plan") and, in particular, a number of the Plan's overarching goals and the portions of the Plan addressing the Perimeter Center Character Area.

The proposed Project supports the vision of the Plan to help make Dunwoody a "dynamic, innovative community, where individuals, families, and businesses can thrive through all stages of life and career" through the creation of a mixed-use, pedestrian-friendly development containing first-class office, residential, medical facilities, standalone restaurant/retail space, and accessory retail/active space in an attractive, sustainable, walkable environment with easy access to other transportation modes. These elements of the Project support the Plan's overarching goals to "nurture Dunwoody as a place to locate and grow business" to "increase connectivity and enhance transportation options for all forms of travel" and to "maintain a commitment to sustainable practices." Much of the current extensive field of surface parking on the Subject Property will be eliminated as part of the redevelopment, thus satisfying another stated goal of the Plan, to "transform target redevelopment areas," such as the Perimeter Center area. The range of residential options, the Project's green space, and other Project amenities will support the Plan's goal of "making aging in place a more achievable reality."



The design of the proposed Project will foster pedestrian movements both internally and from the Subject Property to nearby transit, retail, restaurant, and housing opportunities, while providing easily accessible and safe off-street parking for automobile commuters and visitors. As shown in the project renderings submitted with the rezoning application, and as required by the Perimeter Center Overlay District's regulations, the proposed Project also will support the Plan's call for high-quality design and materials. The Plan's vision for the addition of public gathering spaces and pocket parks will be satisfied through the creation of a mix of landscaped and hardscaped plazas, parkways, and outdoor spaces within the Project that will provide pedestrian linkages to existing and proposed civic and green space in the surrounding area. The centerpiece of the Project, a 2-acre park space, will offer much-needed green space to occupants of the Project, visitors, and the public at large, thus supporting the goal of the Plan to "expand the City's parks and greenspace."

In addition to its conformity with the Plan's policy and intent, the proposed Project also satisfies several of the goals and objectives of the Perimeter Center Livable Centers Initiative Study (the "LCI Study") and updates performed by the City in cooperation with the DeKalb Perimeter Community Improvement District ("DPCID"). The proposed Project will provide internal pedestrian connectivity between the office, residential, medical, retail/restaurant, and park components of the development. In addition, pedestrian improvements will enhance pedestrian and green space connectivity external to the Project to other nearby developments. the MARTA system, and the emerging network of parks in the area, including the City's "Perimeter Center East Park" located just to the east of the Project. Replacement of much of the extensive surface parking lot on the Subject Property with a vibrant, integrated, mixed-use development will stand as a model for retrofitting sites developed using outdated suburban models that favored single-occupant vehicle traffic and ignored the potential benefits of a vibrant pedestrian environment. The proposed Project will provide a sense of place for residents, as well as workers and visitors to the development through plazas, walkways, green space, and an active pedestrian environment. Overall, the proposed Project intends to transform the Subject Property from an under-utilized suburban office model to a vibrant urban environment that takes advantage of and enhances both internal and external connections to transit, housing, and other nearby developments in the area.

### b. Whether the proposed use complies with the requirements of the City of Dunwoody's Zoning Ordinance.

The proposed use of the Subject Property as a high-quality mixed-use development is consistent with the intent and requirements of the newly-adopted PC-2 zoning district which are intended to foster "employment uses, residential buildings, and limited shopfront retail and services." As noted on the development statistics table on the Conceptual Site Plan (Exhibit "A"), the proposed development conforms to the use mix, height requirements, street and block configuration, site coverage, and open space requirements of the PC-2 District.



# c. Whether the proposed site provides adequate land area for the proposed use, including provision of all required open space, off-street parking and other applicable requirements of the subject zoning district.

The 19.4-acre Subject Property is currently underutilized and devotes far too much space to paved surface parking. The reconfigured site will utilize structured parking to meet off-street parking needs over much of the site, will provide for a significant increase in green space – including the creation of a 2-acre park - through the conversion of surface parking, and provide a mix of residential, office, medical, restaurant/retail, and accessory retail uses, all of which can easily be accommodated on the Subject Property.

#### d. Whether the proposed use is compatible with adjacent properties and land uses.

The proposed use of the Property is not only suitable considering the use and development of adjacent and nearby properties but is compatible with and supportive of the use and development of such properties. Adjacent and nearby properties currently are developed to include primarily a mix of office buildings, multi-family residential buildings, and town homes. The proposed use of the Subject Property as a high-quality mixed-use development will provide job opportunities for those living in nearby residential developments, housing opportunities for nearby workers seeking to live near their job as well as for seniors seeking to downsize while remaining in a vibrant, active environment; retail, dining, and recreational opportunities for nearby residents and workers alike, and enhanced pedestrian and bicycle connectivity within the Project itself and to nearby developments and transit services.

### e. Whether the proposed use will create adverse impacts upon any adjoining land use by reason of noise, smoke, odor, dust or vibration generated by the proposed development.

The proposed use will not create any such adverse impacts upon any adjoining land uses as the proposed uses in the Project do not generate excessive noise, smoke, odor, dust or vibration. Furthermore, adjacent and nearby properties currently are developed to include a similar, and thus compatible, mix of office buildings, town homes, and multi-family residential buildings.

### f. Whether the proposed use will create adverse impacts upon any adjoining land use by reason of the hours of operation of the proposed use.

The proposed use will not create any such adverse impacts upon any adjoining land uses as adjacent and nearby properties currently are developed to include a similar mix of office buildings, town homes, and multi-family residential buildings, with similar hours of operation. In fact, the proposed two-acre park will serve as an amenity not only for the proposed development but for the surrounding community as a whole.



### g. Whether the proposed use will create adverse impacts upon any adjoining land use by reason of the manner of operation of the proposed use.

The proposed use will not create any such adverse impacts upon any adjoining land uses as adjacent and nearby properties currently are developed to include a similar mix of office buildings, town homes, and multi-family residential buildings, which have similar operational characteristics to the proposed use of the Property.

## h. Whether the proposed use will create adverse impacts upon any adjoining land use by reason of the character of the vehicles or volume of traffic generated by the proposed use.

The proposed use is not anticipated to create any such adverse impacts upon any adjoining land uses as adjacent and nearby properties. The Development of Regional Impact ("DRI") Analysis and Review carried out in connection with the previous proposal fully described and evaluated the traffic impacts of the proposed development and recommended steps and strategies for minimizing any impact on the surrounding road network. Furthermore, the Applicant's commitment to financially support off-site transportation improvements will enhance mobility in the area. The Applicant respectfully submits that the Project's mix of uses will create a live-work environment where car travel may not be necessary for residents who also work on site or nearby. Likewise, the inclusion of convenient pedestrian and bicycle facilities will promote the use of alternative transportation modes and help to minimize vehicular trips.

### i. Whether the size, scale and massing of proposed buildings are appropriate in relation to the size, scale and massing of adjacent and nearby lots and buildings.

The size, scale and massing of the buildings in the proposed Project are appropriate in relation to the size, scale, and massing of adjacent and nearby properties. Adjacent and nearby properties currently are developed to include primarily a mix of office buildings, multi-family residential buildings, and town homes. The massing and height of the buildings on the Project site generally are similar to those of adjacent properties, with the tallest building on the site proposed to be located toward western edge of the Property, further from the single-family residentially zoned areas located at least 700 feet from the nearest property line, and closer to the more intense core of the Perimeter Center area. With regard to the town home development across Perimeter Center East from the Property, the Project's central 2-acre green space lies directly across from such town homes, offering an attractive green space.

### j. Whether the proposed plan will adversely affect historic buildings, sites, districts, or archeological resources.

There are no known historic buildings, sites, districts or archeological resources on or adjacent to the Subject Property. Accordingly, the proposed Project will have no adverse effect on any such historic or archeological resources.



### k. Whether public services, public facilities and utilities – including motorized and non-motorized transportation facilities – are adequate to serve the proposed use.

Public services, public facilities, and utilities – including motorized and non-motorized transportation facilities - are adequate to serve the proposed use. In fact, as part of the proposed Project, non-motorized public facilities will be substantially enhanced through the provision of new multi-use paths and bike lanes on Project drives. In addition, the Project is proposed to create badly-needed green space through the creation of a 2-acre park space as the centerpiece of the development. During the previous zoning review process, the impact of the proposed development on surrounding transportation facilities was evaluated under the Development of Regional Impact Review process which recommended certain improvements included as original conditions or approval. These enhancements to the pedestrian and bicycle network provided in connection with the Project will allow workers and visitors alike to walk and use non-motorized transportation to and from nearby residential and commercial developments. Utilities such as water, sewer, natural gas, electricity and telecommunications are readily available in the area and should have sufficient capacity to serve the proposed development.

## I. Whether adequate means of ingress and egress are proposed, with particular reference to non-motorized and motorized traffic safety and convenience, traffic flow and control and emergency vehicle access.

Careful site design has assured that adequate means of ingress and egress will be provided for non-motorized vehicles, motorized vehicles, pedestrians, and emergency vehicles. As noted above, as part of the proposed Project, enhancements to the pedestrian and bicycle network provided in connection with the Project, such as new bikes lanes and a multi-use path, will allow workers and visitors alike to walk and use non-motorized transportation within the development as well as to and from nearby residential and commercial developments. In addition, pedestrian facilities along Perimeter Center East will be provided where none exist today. New private streets within the Project will enhance the street network in a manner consistent with the locations and street types set forth in the Perimeter Center Overlay. Finally, the project engineer has worked closely with the appropriate authorities to ensure the site is designed to provide adequate emergency vehicle access throughout the Project.

#### m. Whether adequate provision has been made for refuse and service areas.

Adequate provisions have been made for refuse and service areas serving each of the buildings on the site. As shown on the Site Plan, the proposed new buildings will have refuse and service areas incorporated into the buildings themselves or the parking decks serving such buildings. The existing buildings that are proposed to remain will continue to be served generally in the manner they are currently served with functional enhancements and improvements made as the Project is constructed. Within the pedestrian realm, adequate refuse containers will be provided and any refuse collected on a regular basis.



### n. Whether the proposed building as a result of its proposed height will create a negative shadow effect on any adjoining lot or building.

The proposed buildings should not create any negative shadow effects on any adjoining lots or buildings. The proposed medical building along the eastern side of the Project is not proposed to exceed the permitted height of the PC-2 district. The only building proposed to exceed the current maximum height, thus giving rise to the Applicant's request for a condition of zoning allowing this slight height increase, is located on the western portion of the project near similarly-scaled buildings on nearby parcels located across Perimeter Center East. This careful site design is intended to eliminate shadow effects on the single-family residential neighborhoods located well to the east of the Subject Property. In addition, the town home development located across Perimeter Center East directly to the east of the Subject Property will benefit from the proximity to the new 2-acre park space within the Project, which will eliminate any shadow effect on these residences.

#### **Conclusion**

As demonstrated above, the Applicant respectfully submits the proposed Special Land Use Permits requested in connection with this Project fully meet the review and approval criteria established by the City. Accordingly, on behalf of the Applicant, I respectfully request the approval of the accompanying Multi-Unit Rental Residential Special Land Use Permit and the DRI Special Land Use Permit. I appreciate your thoughtful consideration of this request, I would be happy to answer any questions you may have, and I look forward to working with you on this exciting and important redevelopment project.

Sincerely,

David C. Kirk

/dck

Troutman Pepper Hamilton Sanders LLP 600 Peachtree Street NE, Suite 3000 Atlanta, GA 30308-2216

troutman.com



David C. Kirk david.kirk@troutman.com

June 7, 2022

#### **VIA ELECTRONIC DELIVERY**

Ms. Madalyn Smith, Senior Planner City of Dunwoody 4800 Ashford Dunwoody Road Dunwoody, Georgia 30338

Re: Rezoning Application for 41, 47, and 53 Perimeter Center East (Park at Perimeter Center East)

Dear Ms. Smith:

On behalf of the property owner PCE Atlanta Office, LLC, a Delaware limited liability company (the "Owner") and Grubb Properties (the "Applicant"), I am pleased to provide for review by the City of Dunwoody an application to modify the conditions of zoning for the above-referenced property (the "Subject Property"). In addition, under separate cover, I am providing an application for two Special Land Use Permits ("SLUPs") because: (1) the Project includes multi-unit rental residential, and (2) the project contains a proposed medical use (nursing facility). The requested rezoning and related SLUPs will provide for the redevelopment of the approximately 19.4-acre Subject Property, which currently contains three low-rise office buildings and an extensive surface parking field with limited pedestrian amenities, into a vibrant mixed-use development providing an attractive, sustainable, functional and pedestrian-friendly environment; a mix of high-quality office, residential, medical, and accessory retail uses; along with adequate structured and on-street parking, and including significant associated green space, the centerpiece of which will be a new 2-acre park space.

Included with this letter is a completed Rezoning Application bearing all necessary notarized signatures of the Owner and Applicants. As we discussed during our pre-application meeting, we will provide payment for the Rezoning application fee and sign fee upon receipt of the invoice from your office.

Attached to the Rezoning application are the following supplemental materials required by the City of Dunwoody:

A Conceptual Site Plan containing all information required by Section 27-87(c)(2) of the City of Dunwoody's Zoning Ordinance (Exhibit "A");



- A preliminary Conceptual Landscape Plan (Exhibit "B");
- A Survey (including a Tree Survey) and Legal Descriptions of the Subject Property (Exhibit "C");
- A Neighbor Communications Summary Report (Exhibit "D");
- A Completed Environmental Site Analysis Form (Exhibit "E");
- Site Photos (Exhibit "F")
- The list of conditions approved by the Mayor and Council on December 10, 2018, showing the proposed changes requested in connection with this Application (Exhibit "G").

The Owner and Applicant acknowledge changes may be made to the Conceptual Site Plan and other elements of this application for the proposed redevelopment through interaction with staff and City officials during the review of the project, as well as from internal reviews and ongoing coordination with the community and other interested parties.

#### **Project Background**

On December 10, 2018, the Mayor and Council of the City of Dunwoody approved the rezoning of the Subject Property from its previous O-I (Office-Institutional) zoning classification to the PC-2 (Perimeter Center District – Subarea 2) zoning classification to allow for the development of up to 700,000 square feet of office space in three multi-story buildings, up to 900 owner-occupied residential units in four stand-alone multi-story buildings, together with accessory space, three associated parking structures (one of which was to be lined with residential units), and extensive greenspace, including a two-acre park feature. At the same time, the Mayor and Council approved two Special Land Use Permits, one because the project qualified as a Development of Regional Impact ("DRI") and another to modify the "build-to-zone" of a general building. The Applicant proposes no changes to these approved SLUPs.

In the intervening years, the Owner has tried numerous avenues, without success, to raise interest in and financing for the "for sale" residential component of the original project. While interest in the financing and development of rental residential units has remained high, the Owner has found no financing or development partners for owner-occupied multi-family units ("condos"). During this time, the Owner also engaged in discussions with ProMedica, a not-for-profit Ohio-based health and well-being organization which has recently entered into a joint venture with Emory Healthcare to develop two skilled nursing and rehabilitation centers in the metropolitan Atlanta area. If the applications to modify the conditions of zoning and approve the requested Special Land Use Permits are approved by the Mayor and Council, one such



facility would be located on the Subject Property in place of an originally approved residential tower and adjacent parking deck.

#### **Description of the Proposed Project**

As a result of the opportunity presented by ProMedica and market forces which support only the development of rental multi-family residential units, rather than condos, the proposed project (the "Project") has changed since the original 2018 approval. Accordingly, the currently proposed Project consists of the redevelopment of a 19.4-acre tract that currently contains three multi-story office towers and associated surface parking into a unified and vibrant mixed-use development. All three of the existing office buildings, comprising approximately 285,000 square feet of office space, are planned to remain, with the potential repurposing of some ground floor space for accessory retail uses. New development will consist of the new ProMedica medical building containing up to 150 beds and approximately 90,000 square feet of overall space; 2 new residential buildings including up to 610 total multifamily units (approximately 250 of which would be age-restricted); along with associated street front and stand-alone amenity, retail, and restaurant space; approximately 1,227 parking spaces at street level and within a parking deck, streetscape, landscape, green space, and pedestrian improvements.

To redevelop the Subject Property in the proposed unified manner and provide the flexibility for the Project to reflect the emerging vision of the Perimeter Center area as a pedestrian-friendly, mixed-use environment with connectivity other destinations in the area, the Applicant has requested the new Site Plan be approved, the conditions of approval originally attached to the Subject Property in 2018 be modified, and two Special Land Use Permits be approved. The Applicant is expressly <u>not</u> requesting Subject Property be rezoned from its existing the PC-2 (Perimeter Center District, Subarea 2) zoning classification. The Project will be developed in phases. If approved by the Mayor and Council, it is anticipated construction will begin in 2023 and Project build-out will be achieved within approximately 5 - 8 years, depending on market conditions.

The following table illustrates the change in Project elements as well as intensity:

Use	Approved Project	Proposed Project	Change
Office	700,000 sf in two existing 5 – 6 story buildings and one new building up to 20 stories high	285,000 sf in three existing 5 – 6 story buildings	Reduction of 415,000 sf of office space



Residential	900 units ("for sale") in four multi-story buildings	360 units ("for rent") and 250 age-restricted units ("for rent") in two multi-story buildings	Reduction of 290 units and two residential buildings
Medical/Nursing	0 beds	150 beds	Increase of 150 beds
Parking Spaces	2,393 spaces – surface parking and three structures	1,227 spaces – surface parking and one parking structure	Reduction of 1,166 spaces and two parking structures
Retail/Restaurant	Street front active uses only	13,180 sf in two standalone two-story buildings, plus street front active uses	Increase of 13,180 sf of standalone retail or restaurant space

#### **Zoning Map Amendment Review and Approval Criteria**

As set forth in Section 27-335(b) of the Zoning Ordinance, proposed Zoning Map Amendments are evaluated in light of the following review and approval criteria.

### a. Whether the zoning proposal is in conformity with the policy and intent of the comprehensive plan.

The proposed Project conforms to the vision, goals, and policies of City of Dunwoody's 2015 – 2035 Comprehensive Plan (the "Plan") and, in particular, a number of the Plan's overarching goals and the portions of the Plan addressing the Perimeter Center Character Area. The proposed Project supports the vision of the Plan to help make Dunwoody a "dynamic. innovative community, where individuals, families, and businesses can thrive through all stages of life and career" through the creation of a mixed-use, pedestrian-friendly development containing high-quality office, residential, medical facilities, standalone restaurant/retail space, and accessory retail/active space in an attractive, sustainable, walkable environment with easy access to other transportation modes. These elements of the Project support the Plan's overarching goals to "nurture Dunwoody as a place to locate and grow business" to "increase connectivity and enhance transportation options for all forms of travel" and to "maintain a commitment to sustainable practices." Much of the current extensive field of surface parking on the Subject Property will be eliminated as part of the redevelopment, thus satisfying another stated goal of the Plan, to "transform target redevelopment areas," such as the Perimeter Center area. The range of residential options, the Project's green space, and other Project amenities will support the Plan's goal of "making aging in place a more achievable reality."



The design of the proposed Project will foster pedestrian and bicycle movements both internally and from the Subject Property to nearby transit, retail, restaurant, and housing opportunities, while providing easily accessible and safe off-street parking for automobile commuters and visitors. As required by the Perimeter Center Overlay District's regulations, the proposed Project also will support the Plan's call for high-quality design and materials. The Plan's vision for the addition of public gathering spaces and pocket parks will be satisfied through the creation of a mix of landscaped and hardscaped plazas, parkways, and outdoor spaces within the Project that will provide pedestrian linkages to existing and proposed civic and green space in the surrounding area. The centerpiece of the Project, a 2-acre park space, will offer much-needed green space to occupants of the Project, visitors, and the public at large, thus supporting the goal of the Plan to "expand the City's parks and greenspace."

In addition to its conformity with the Plan's policy and intent, the proposed Project also satisfies several of the goals and objectives of the Perimeter Center Livable Centers Initiative Study (the "LCI Study") and updates performed by the City in cooperation with the DeKalb Perimeter Community Improvement District ("DPCID"). The proposed Project will provide internal pedestrian connectivity between the office, residential, medical, retail/restaurant, and park components of the development. In addition, pedestrian improvements will enhance pedestrian and green space connectivity external to the Project to other nearby developments, the MARTA system, and the emerging network of parks in the area, including the City's "Perimeter Center East Park" located just to the east of the Project.

Replacement of much of the extensive surface parking lot on the Subject Property with a vibrant, integrated, mixed-use development will stand as a model for retrofitting sites developed using outdated suburban models that favored single-occupant vehicle traffic and ignored the potential benefits of a vibrant pedestrian environment. The proposed Project will provide a sense of place for residents, as well as workers and visitors to the development through plazas, walkways, green space, and an active pedestrian environment. Overall, the proposed Project intends to transform the Subject Property from an under-utilized suburban office model to a vibrant urban environment that takes advantage of and enhances both internal and external connections to transit, housing, and other nearby developments in the area.

### b. Whether the zoning proposal will permit a use that is suitable in view of the use and development of adjacent and nearby properties.

The zoning proposal will allow for uses that are not only suitable in light of the use and development of adjacent and nearby properties but also compatible with and supportive of the use and development of such properties. Adjacent and nearby properties currently are developed to include a mix of office buildings, town homes, and multi-family residential buildings. The proposed use of the Subject Property as a high-quality mixed-use development will provide job opportunities for those living in nearby residential developments; housing opportunities for nearby workers seeking to live near their job as well as for seniors seeking to downsize while remaining in a vibrant, active environment; retail, dining, and recreational



opportunities for nearby residents and workers alike; and enhanced pedestrian and bicycle connectivity within the Project itself and to nearby developments and transit services.

### c. Whether the property to be affected by the zoning proposal has a reasonable economic use as currently zoned.

While the Subject Property has some economic use as currently zoned in the PC-2 classification, the conditions attached to such current zoning – particularly those that prohibit the meaningful inclusion of "for rent" multi-family housing - unnecessarily limit the Owner's and Applicant's ability to create the type of development proposed herein that will support and help achieve the City's goals as expressed in the Plan and benefit the City and its residents as a whole, in addition to the Owner. Because of these limitations, the Subject Property is the worst performing asset in the Grubb Properties portfolio.

## d. Whether the zoning proposal will adversely affect the existing use or usability of adjacent or nearby property.

The zoning proposal will have no adverse impact on adjacent or nearby properties and, in fact, will enhance the use, usability, and value of such properties by allowing for the creation of a high-quality mixed-use development that will provide job opportunities, accessible housing, healthcare facilities, increased green space, and enhanced pedestrian and bicycle connections to points within the Project, to surrounding developments in the Perimeter Center Character Area, and to nearby transit.

# e. Whether there are other existing or changing conditions affecting the use and development of the property that provide supporting grounds for either approval or disapproval of the zoning proposal.

As the Perimeter Center area has evolved into one of the more desirable business locations in the Atlanta region, the density of development has increased and a more urban development form has emerged, both through the natural progression of development and through the guiding hand of a regulatory environment that encourages mixed-use development and greater pedestrian connectivity.

In addition, the regulatory environment has evolved, with the City, the DeKalb Perimeter Community Improvement District, and stakeholders in the area developing new zoning regulations, including both the PC-2 regulations and the Perimeter Center Overlay District regulations, intended to transform the Perimeter Center area into a vibrant activity center that is livable and pedestrian-friendly. This Project supports the City's goals of attractive building design, enhanced residential and employment opportunities, and active street-level and pedestrian amenities in the Perimeter Center area. The Owner and Applicant respectfully submit the proposed Project is consistent with these regulatory changes and supports the vision such policies and regulations are intended to achieve.



### f. Whether the zoning proposal will adversely affect historic buildings, sites, districts, or archeological resources.

There are no known historic buildings, sites, districts or archeological resources on or adjacent to the Subject Property. Accordingly, the zoning proposal will have no adverse effect on any such historic or archeological resources.

g. Whether the zoning proposal will result in a use that will or could cause an excessive or burdensome use of existing streets, transportation facilities, utilities, or schools.

The zoning proposal will not result in a use that overburdens surrounding streets, transportation facilities, utilities, or schools. In connection with the previously submitted application, the impact of the proposed development on surrounding transportation facilities was thoroughly evaluated under the Development of Regional Impact ("DRI") Review process. The results of the DRI Review were previously provided to the City and remain valid. Enhancements to the pedestrian and bicycle network provided in connection with the Project, as reflected in the conditions of zoning, will allow workers and visitors alike to walk or bike to and from nearby residential and commercial developments. Utilities such as water, sewer, natural gas, electricity, and telecommunications are available in the area and are believed to have sufficient capacity to serve the proposed development.

With regard to the anticipated impact on area schools, the applicant previously commissioned an independent analysis of the Project's impact on nearby public schools. That analysis, carried out under the assumption the Project would include up to 900 residential units, concluded that, among other things, the Project would add only 110 students over a ten-year period and will have a "very substantial net positive fiscal impact" on the DeKalb County school system. As currently proposed, the number of units that potentially could contain school-aged children has been reduced to 360. A proportional decline in school-aged children would mean the newly proposed Project would add approximately 44 students over a ten-year period while still contributing substantial revenue to the school system.

#### **Conclusion**

As demonstrated above and through the accompanying documentation, the Applicant respectfully submits the proposed modifications to the site plan and previously approved conditions requested in connection with this Project fully meet the review and approval criteria established by the City. Should you believe any additional information would be helpful to your review of this application, please do not hesitate to let me know and I will work with our team to respond in a timely manner. Accordingly, on behalf of the Applicant and Owner, I respectfully request the approval of the revised site plan and conditions of approval.



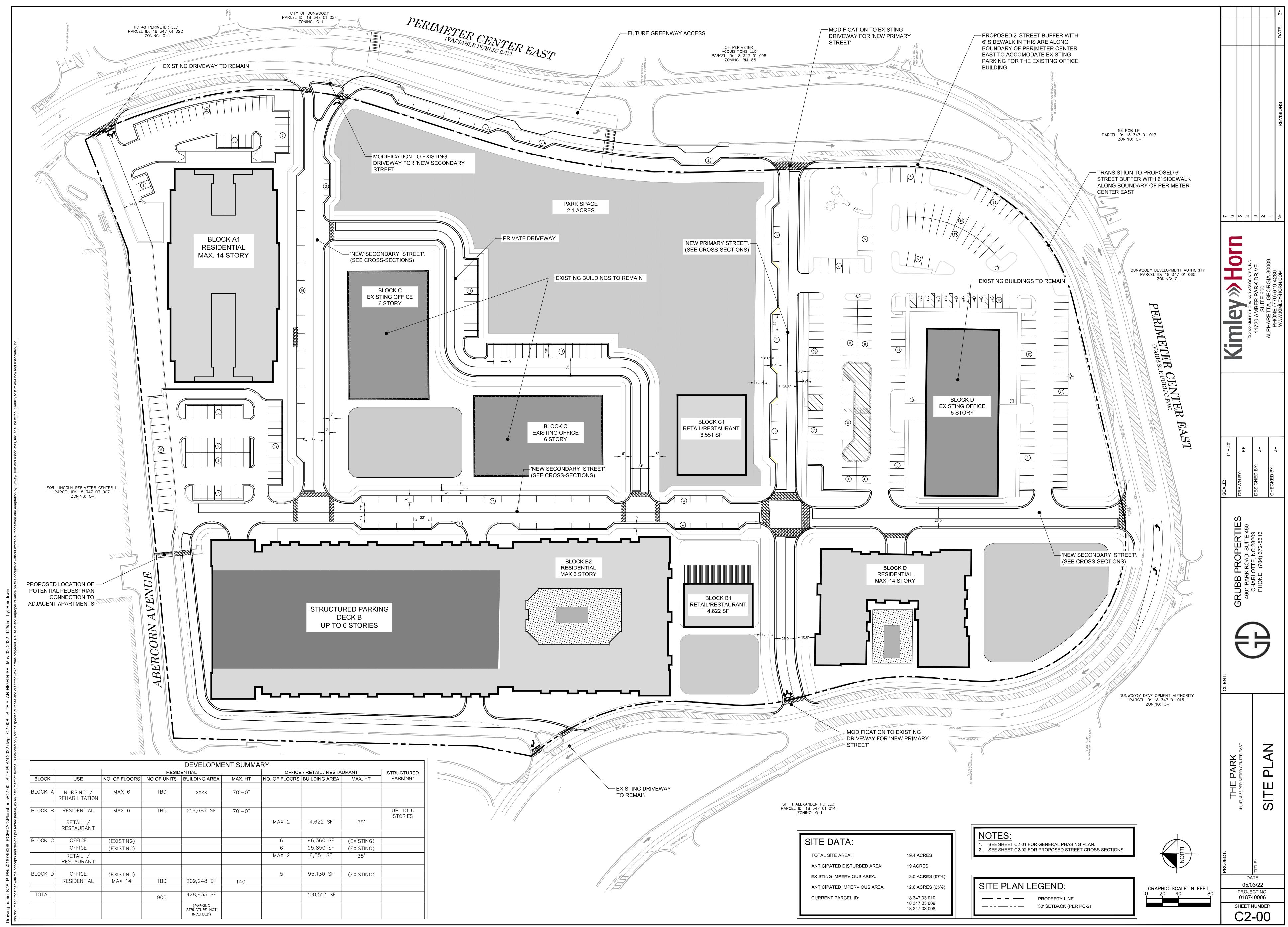
I appreciate your thoughtful consideration of this request, I would be happy to answer any questions you may have, and I look forward to working with you on this exciting and important redevelopment project.

Sincerely,

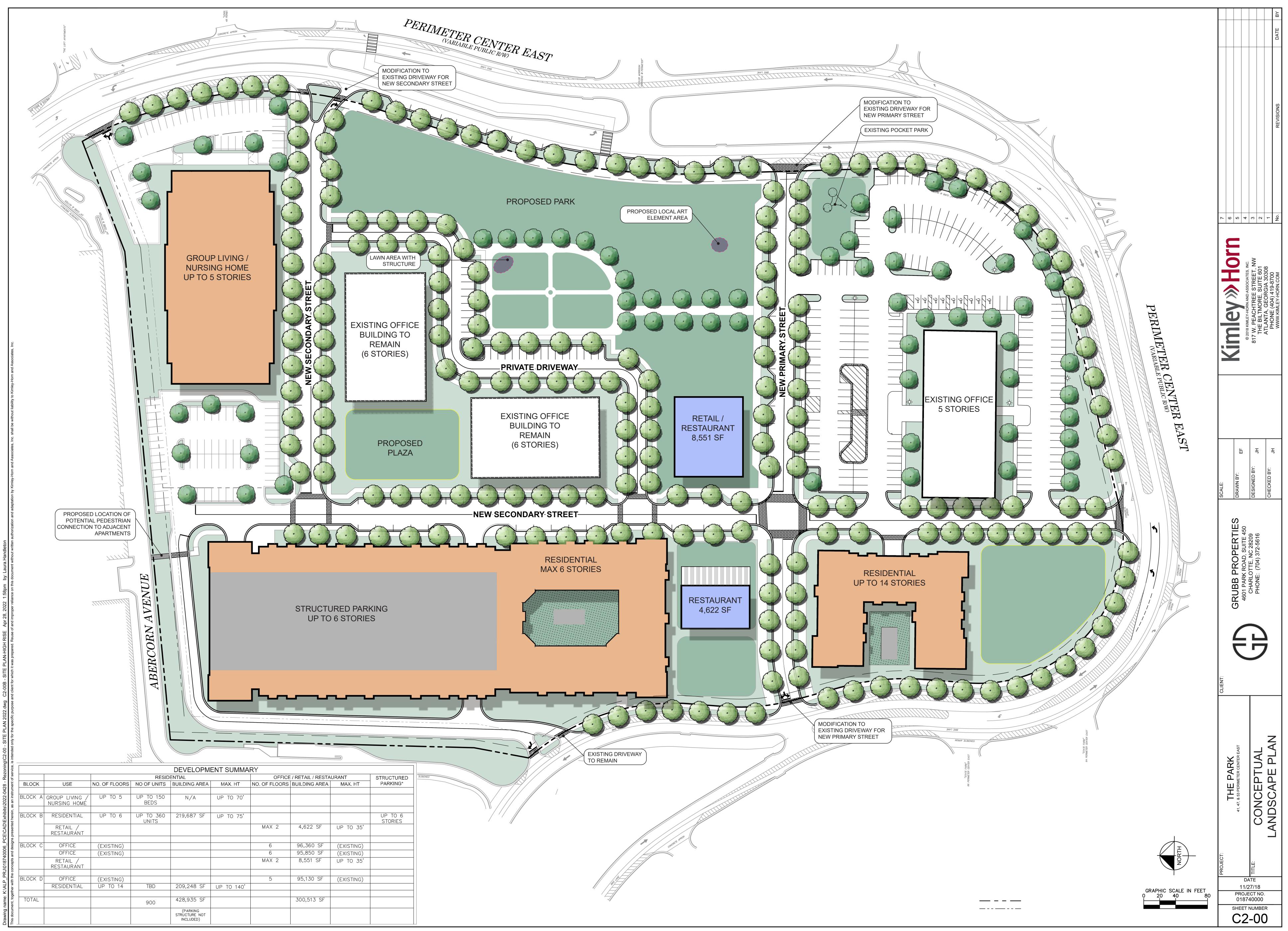
David C. Kirk

/dck

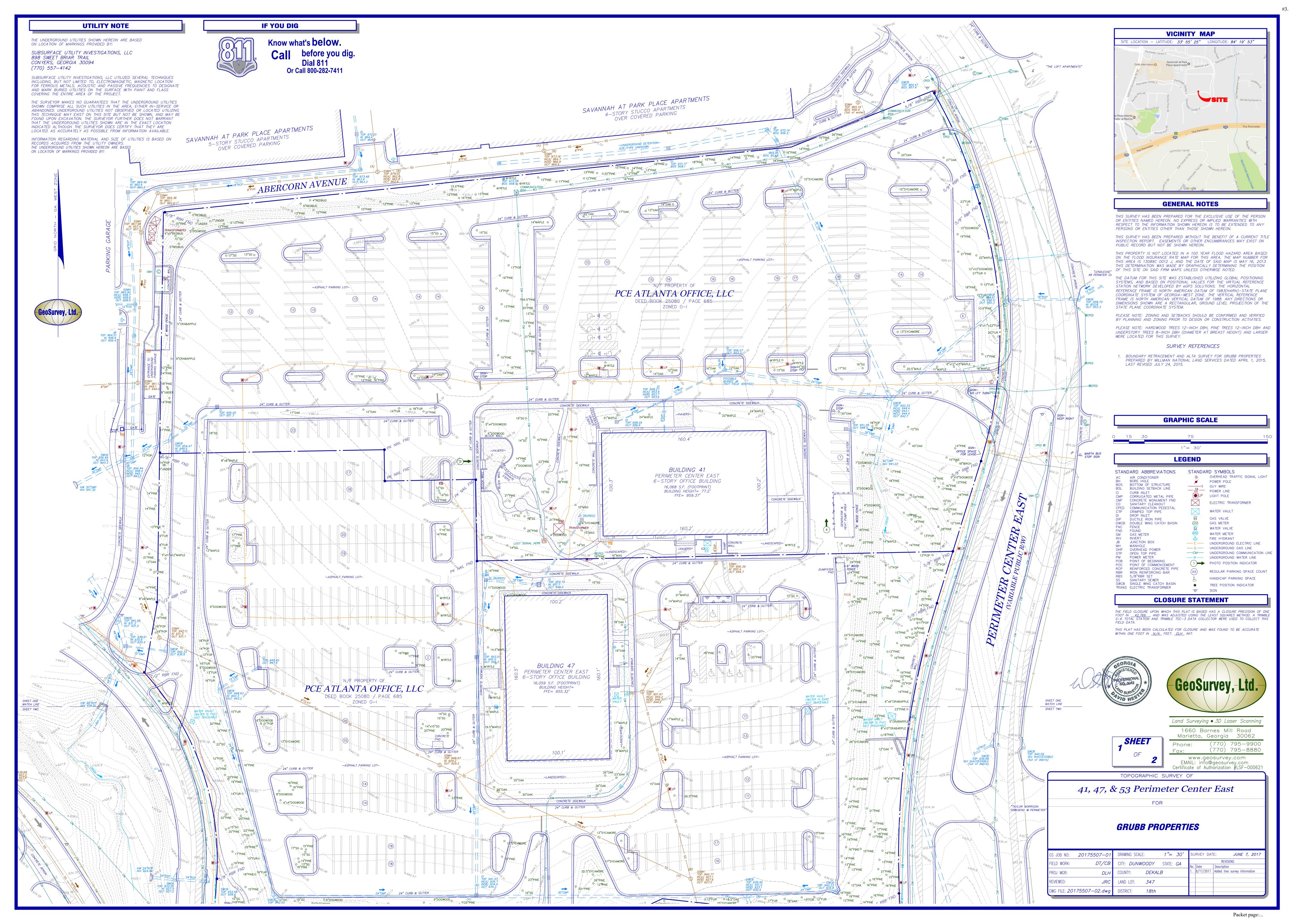
### EXHIBIT A

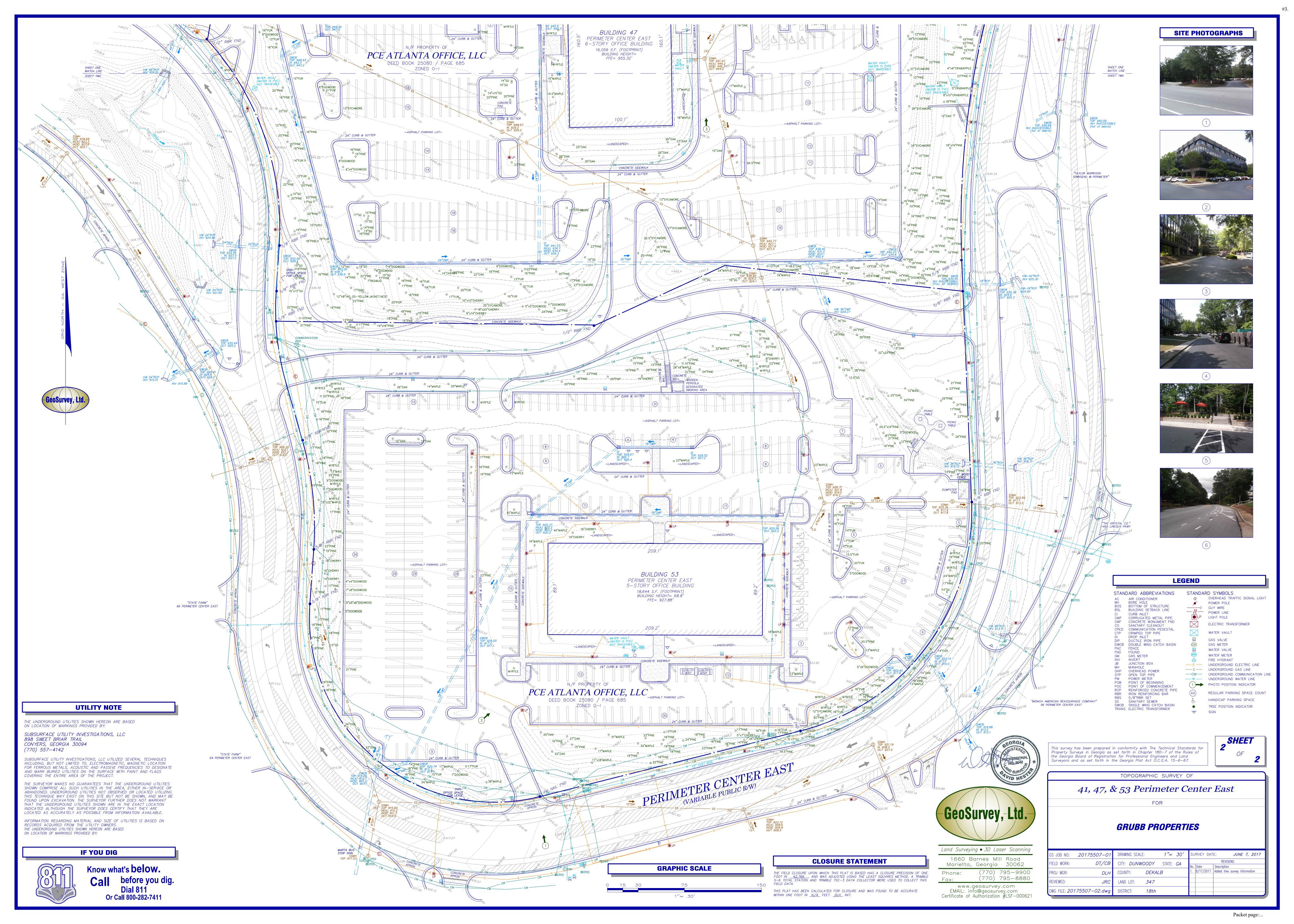


### **EXHIBIT B**



# EXHIBIT C





Tract 1 Building 41

ALL THAT TRACT or parcel of land lying and being in Land Lot 347 of the 18th District of DeKalb County, Georgia and being more particularly described as follows:

COMMENCING at a point the intersection formed by the Southerly right of way of the North leg of Perimeter Center East (variable right of way) and the Easterly right of way of Ashford-Dunwoody Road (120 foot right of way);

Thence proceed Easterly and Southeasterly along the Southerly and Southwesterly right of way of the North leg of Perimeter Center East (variable right of way) for a distance of 2112.32 feet to 1/2" rebar found and the true POINT OF BEGINNING of the parcel herein described;

Thence by the next four courses continuing along said Perimeter Center East right-of-way line, on a curve to the right having a radius of 369.327 feet on arc distance of 85.90 feet (said arc having a chord distance of 85.71 feet on a bearing of South 24 degrees 25 minutes 45 seconds East and a central angle of 13 degrees 19 minutes 36 seconds) to on iron pin set;

Thence South 17 degrees 45 minutes 58 seconds East a distance of 33.01 feet to an Iron pin set: Thence on a curve to the right having a radius of 417.658 feet on arc distance of 255.10 feet (said arc having a chord distance of 251.15 feet on a bearing of South 00 degrees 19 minutes 08 seconds East and a central angle of 34 degrees 59 minutes 42 seconds) to a 1/2" rebar found;

Thence South 17 degrees 13 minutes 42 seconds West a distance of 91.97 feet to a 1/26 rebar found at the northeasterly comer of lands now or formerly of RB 41/47 PCE LLC;

Thence by the next five courses along said RB 41/47 PCE LLC lands, South 88 degrees 51 minutes 29 seconds West a distance of 463.26 feet to an iron pin set;

Thence North 01 degrees 09 minutes 30 seconds West a distance of 79.45 feet to a MAG nail found; Thence South 89 degrees 00 minutes 27 seconds West a distance of 88.51 feet to a MAG nail found; Thence North 00 degrees 59 minutes 59 seconds West a distance of 30.49 feet to a MAG nail found; Thence South 88 degrees 59 minutes 04 seconds West a distance of 218.65 feet to a 1/2" rebar found on the easterly line of lands now or formerly of EQR-Lincoln Perimeter Center LLC:

Thence by the next three courses along said EQR-Lincoln Perimeter Center LLC lands,
North 00 degrees 55 minutes 02 seconds East a distance of 235.31 feet to a 1/2" rebar found;
Thence North 84 degrees 05 minutes 32 seconds East a distance of 614.68 feet to a 1/2M rebar found
Thence North 68 degrees 20 minutes 27 seconds East a distance of 148.01 feet to the POINT OF
BEGINNING and containing within said bounds 6.3226 acres of land,

Being the same property conveyed to RB 41/47 OCE LLC, a Delaware limited liability company, by Limited Warranty Deed from GA-Perimeter Center LLC, a Delaware limited liability company, of record in Deed Book 19631, Page 67, Clerk of Superior Court for DeKalb County, Georgia, dated February 2, 2007.

Tract 2 Building 47

ALL THAT TRACT or parcel of land lying and being in Land Lot 347 of the 18th District of DeKalb County, Georgia and being more particularly described as follows:

COMMENCING at a point the intersection formed by the Southerly right of way of the North leg of Perimeter Center East (variable right of way) and the Easterly right of way of Ashford-Dunwoody Road (120 foot right of way);

Thence proceed Easterly, Southeasterly and Southerly along the Southerly, Southwesterly and Westerly right of way of the North leg of Perimeter Center East (variable right of way) for a distance of 2578.29 feet to a 1/2" iron pin found and the true POINT OF BEGINNING of the parcel herein described;

Thence by the next three courses along said Perimeter Center East (North Leg) right-of-way line, South 17 degrees 13 minutes 42 seconds West a distance of 52.80 feet to an iron pin set;

Thence on a curve to the left having a radius of 840.02 feet an arc distance of 286.33 feet (said arc having a chord distance of 284.95 feet on a bearing of South 07 degrees 23 minutes 18 seconds West and a central angle of 19 degrees 31 minutes 48 seconds) to an iron pin set;

Thence South 02 degrees 18 minutes 06 seconds East a distance of 30.44 feet to a 1/2~iron pin found at the northeasterly comer of lands now or formerly of RB 53 PCE LLC;

Thence by the next three courses along said RB 53 PCE LLC lands, North B3 degrees 48 minutes 23 seconds West a distance of 233.25 feet to a 1/2" iron pin found:

Thence South 65 degrees 15 minutes 46 seconds West a distance of 138.50 feet to a 1jt iron pin found; Thence North 89 degrees 18 minutes 26 seconds West a distance of 311.45 feet to a 1/2" iron pin found on the easterly right-of-way line of Perimeter Center East (South Leg) point;

Thence by the next three courses along said Perimeter Center East (South Leg) right-of-way line, on a curve to the right having a radius of 263.31 feet an arc distance of 29.31 feet (said arc having a chord distance of 29.29 feet on a bearing of North 00 degrees 35 minutes 14 seconds East and a central angle of 6 degrees 22 minutes 40 seconds) to an iron pin set; Thence North 03 degrees 46 minutes 34 seconds East a distance of 44.40 feet to on iron pin set;

Thence on a curve to the left having a radius of 271.593 feet an arc distance of 217.93 feet (said arc having a chord distance of 212.13 feet on a bearing of North 19 degrees 12 minutes 40 seconds West and a central angle of 45 degrees 58 minutes 32 seconds) to a 1/2" iron pin found at the southeasterly corner of lands now or formerly of EQR-Lincoln Perimeter Center LLC;

Thence by the next two courses along said EQR-Lincoln Perimeter Center LLC lands, North 09 degrees 57 minutes 20 seconds East a distance of 69.42 feet to a 1/2" iron pin found;

Thence North 00 degrees 55 minutes 02 seconds East a distance of 145.47 feet to a 1/2" iron pin found at the southwesterly corner of lands now or formerly of RB 41/4-7 PCE LLC;

Thence by the next five courses along said RB 4- 1/4-7 PCE LLC lands, Thence North 88 degrees 59 minutes 04 seconds East a distance of 218.65 feet to a MAG nail found;

Thence South 00 degrees 59 minutes 59 seconds East a distance of 30.49 feet to a MAG nail found; Thence North 89 degrees 00 minutes 27 seconds East a distance of 88.51 feet to a MAG nail found; Thence South 01 degrees 09 minutes 30 seconds East a distance of 79.45 feet to an iron pin set: Thence North 88 degrees 51 minutes 29 seconds East a distance: of 463.26 feet to the POINT OF BEGINNING and containing within said bounds 6.7752 acres of land.

Being the same property conveyed to RB 41/47 OCE LLC, a Delaware limited liability company, by Limited Warranty Deed from GA-Perimeter Center LLC, a Delaware limited liability company, of record in Deed Book 19631, Page 79, Clerk of Superior Court for DeKalb County, Georgia, dated February 2, 2007.

Tract 3
Building 53

All that tract or parcel of land lying and being in Land Lot 347 of the 18th District of DeKalb County, Georgia and being more particularly described as follows:

COMMENCING at a point on the intersection formed by the Southerly right of way of the North leg of Perimeter Center East (variable right of way) and the Easterly right of way of Ashford-Dunwoody Road (120 foot right of way);

Thence proceed Easterly, Southeasterly and Southerly along the Southerly, Southwesterly and Westerly right of way of the North leg of Perimeter Center East (variable right of way) for a distance of 2947.86 feet to a 1/2" iron pin found and the true POINT OF BEGINNING of the parcel herein described; Thence by the next eight courses along said Perimeter Center East right-of-way line. South 02 degrees 18 minutes 06 seconds East a distance of 205.42 feet to an iron pin set;

Thence on a curve to the right having a radius of 220.76 feet on arc distance of 301.17 feet (said arc having a chord distance of 278.35 feet on a bearing of South 36 degrees 46 minutes 52 seconds West and a central angle of 78 degrees 09 minutes 55 seconds) to an iron pin set:

Thence South 75 degrees 51 minutes 54 seconds West a distance of 261.71 feet to a PK nail set; Thence on a curve to the right having a radius of 180.32 feet an arc distance of 340.69 feet (said arc having a chord distance of 292.23 feet on a bearing of North 50 degrees 00 minutes 36 seconds West and a central angle of 108 degrees 15 minutes 01 seconds) to an iron pin set;

Thence North 04 degrees 06 minutes 54 seconds East a distance of 52.47 feet to on iron pin set; Thence on a curve to the left having a radius of 309.42 feet an arc distance of 108.01 feet (said arc having a chord distance of 107.46 feet on a bearing of North 05 degrees 53 minutes 06 seconds West and a central angle of 20 degrees 00 minutes 01 seconds) to an iron pin set;

Thence North 15 degrees 54 minutes 06 seconds West a distance of 58.08 feet to a PK nail set; Thence on a curve to the right having a radius of 263.31 feet an arc distance of 61.12 feet (said arc having a chord distance of 60.98 feet on a bearing of North 09 degrees 15 minutes 06 seconds West and a central angle of 13 degrees 17 minutes 59 seconds) to a 1/2" rebar found at the southwesterly corner of lands now or formerly of RB 41/47 PCE LLC;

Thence by the next three courses along said RB 41/47 PCE LLC lands, South 89 degrees 18 minutes 26 seconds East a distance of 311.45 feet to a 1/2"rebar found;

Thence North 65 degrees 15 minutes 46 seconds East a distance of 138.50 feet to a 1/2"rebar found; Thence South 83 degrees 48 minutes 23 seconds East a distance of 233.25 feet to the POINT OF BEGINNING and containing within said bounds 6.3976 acres of land.

Being the same property conveyed to RB 53 OCH LLC, a Delaware limited liability company, by Limited Warranty Deed from GA-Perimeter Center LLC, a Delaware limited liability company, of record in Deed Book 19631, Page 153, Clerk of Superior Court for DeKalb County, Georgia records, dated February 2, 2007.

# **EXHIBIT D**

## **Neighbor Communications Summary Report**

This summary report is provided in accordance with the City of Dunwoody's requirement that an applicant for Rezoning or Special Land Use Permit ("SLUP") conducts and documents neighbor communications prior to the submittal of an application for Rezoning/SLUP when the subject property of the Rezoning/SLUP application is within 1,000 feet of property zoned for residential purposes. In the case of the current proposal, staff of the City of Dunwoody provided the Applicant with a list of 219 owners of residentially-zoned property within 1,000 feet of the subject property. These owners were contacted about the project, as outlined below. Following is the information required by the City in connection with this neighbor communication effort.

### 1. Efforts to notify neighbors about the proposal.

As noted above, City staff provided the Applicant with a list showing the names and addresses of 219 owners of residentially-zoned property within 1,000 feet of the Subject Property. The Applicant was required to invite these property owners to an "Applicant-Initiated Meeting" to provide an opportunity for them to learn more about the proposal and offer comments and concerns to the Applicant. To accomplish this, the Applicant scheduled the meeting for Thursday, June 2, 2022. Using the list provided by staff, the Applicant sent a Letter to the property owner of record for each such parcel inviting them to the meeting. Attachment "C - 1" lists such properties and owners while Attachment "C - 2" provides a copy of the Letter mailed to such individuals on May 10, 2022, as well as an Affidavit of Mailing. As required, a copy of the letter also was provided to the Dunwoody Planner. In addition, a Public Notice was placed in the Dunwoody *Crier* newspaper on May 26, 2022 inviting the public at large to the Applicant-Initiated Meeting.

### 2. How information about the proposal was shared with neighbors.

The primary way in which information about the proposal was shared with neighbors was through the Applicant-Initiated meeting held on June 2, 2022, at the Applicant's offices on the subject property. At this meeting, documentation was made available for inspection, including the proposed site plan and landscape plan, as well as conceptual project renderings. Team members were available to share detailed information about the project scope, project phasing, and to record and answer attendees' questions.

### 3. Who was involved in the discussions?

At the Applicant-Initiated Meeting, Applicant representatives included a representative of the Property Owner, the project architect, and the project's land use attorney. The meeting was attended by 17 Dunwoody residents. A sign-in sheet is attached as Attachment "C - 3" to this summary report.

### 4. Suggestions and concerns raised by neighbors.

At the Applicant-Initiated Meeting, neighbors asked questions and voiced concerns about (a) traffic impacts, (b) the inclusion of a rental residential building in the project, (c) connectivity to existing nearby parks and open spaces; and (d) the rental rates and size of the rental residential units.

# 5. What specific changes to the proposal were considered and/or made as a result of the communications?

- (a) Regarding the concerns expressed regarding traffic impacts of the project, the proposed mix of uses within the project, including multi-family residential, office, and retail have complementary traffic demands, meaning office employees will be entering the project while residents are existing and vice versa. The proposed mix is intended to minimize traffic impacts to nearby roadways. Additionally, the project is designed to be walkable and offers connectivity to nearby retail centers, which is intended to reduce car trips. Additionally, the Applicant will work with City staff to consider possible avenues to address specific traffic and safety issues along portions of Perimeter Center East, specifically "U-turns" made at a particular intersection along Perimeter Center East.
- (b) Regarding the inclusion of rental residential units as part of the project's housing options, the Applicant respectfully submits the construction of rental residential is essential to the project. During the initial project phase, a parking structure will be constructed so the following phases may proceed. Furthermore, the efficient parking design for the project calls for shared parking between office and residential uses given their complementary nature and opposite periods of usage intensity. Accordingly, the multi-family residential use is essential in order to make components of the project both financially and functionally possible.
- (c) Regarding connectivity to existing parks, the Applicant intends to work with City staff to amend the conceptual site plan to ensure the proposed paths and access routes are as functional, safe, and user-friendly as possible for pedestrians and cyclists.
- (d) Regarding the concerns expressed regarding the rental rates and unit size, it is important to understand the Applicant's extensive experience constructing and operating high-quality residential buildings in a variety of markets across the Southeast. As required by applicable building codes, the Applicant intends to use concrete & steel construction for all residential buildings, including the building proposed to contain the rental units. Rental rates have yet to be determined but are anticipated to be at market for the high-quality residential product that will be constructed as part of this project. This product will be comparable to the other residential communities the Applicant has constructed in other markets and contains high-end finishes, appliances, and amenities intended to appeal to young professionals. Furthermore, the proposed unit mix and unit size is consistent with the Applicant's understanding of market demands in this area and is consistent with the stated needs of major employers located in the City of Dunwoody.

## Attachment C – 1

ROSEN MICHAEL 4017 TOWNSEND LN ATLANTA GA 30346	
LINDAHL ROBERT CARL 4004 TOWNSEND LN DUNWOODY GA 30346	
KRALOVICH DAVID THOMAS 4116 TOWNSEND LN DUNWOODY GA 30346	
GUO XINYING 4128 TOWNSEND LN DUNWOODY GA 30346	
KWOK CHRISTOPHER 4160 TOWNSEND LN DUNWOODY GA 30346	
PARISE MAURICIO MARTINO 4168 TOWNSEND LN DUNWOODY GA 30346	
DINH SCOTT VAN 4059 TOWNSEND LN DUNWOODY GA 30346	
MILLS BARRY ROSS 4067 TOWNSEND LN DUNWOODY GA 30346	
JAMDA PERIMETER LLC 6595 ROSWELL RD STE G2070 ATLANTA GA 30328	
AMERINENI VINODH 4137 TOWNSEND LN DUNWOODY GA 30346	
LIU SHENGCHUN PO BOX 12 SUWANEE GA 30024	
SLATER MICHELE MARY 4058 TOWNSEND LN DUNWOODY GA 30346	
MALHERBE VICKY 4062 TOWNSEND LN DUNWOODY GA 30346	

ZHAO TENG 4144 TOWNSEND LN DUNWOODY GA 30346	
GARDINER ADRIAN B 4152 TOWNSEND LN DUNWOODY GA 30346	
DE DIAZ GLADYS FANDINO 4214 TOWNSEND LN ATLANTA GA 30346	
SAKSHI FNU 4232 TOWNSEND LN DUNWOODY GA 30346	
RAPOLU SURESH 4075 TOWNSEND LN DUNWOODY GA 30346	
SONG BYUNGCHUL 4079 TOWNSEND LN DUNWOODY GA 30346	
LESORGEN DAVID LLOYD 4215 TOWNSEND LN DUNWOODY GA 30346	
STREAR ANDREW 4257 TOWNSEND LN ATLANTA GA 30346	
RACHAMALLA AJAY 4009 TOWNSEND LN ATLANTA GA 30346	
SWATI AND SWAYAM MISHRA REVOC LIV TRST 4066 TOWNSEND LN ATLANTA GA 30346	
MURPHY RENAE M 4074 TOWNSEND LN DUNWOODY GA 30346	
DOETSCH CHRISTIAN 4136 TOWNSEND LN DUNWOODY GA 30346	
OGUNLEYE MARTINS ANDREW 4140 TOWNSEND LN DUNWOODY GA 30346	х 🗆

TRIVEDI RUCHIRA 4156 TOWNSEND LN DUNWOODY GA 30346	
DAVIS CHRISTOPHER L 4218 TOWNSEND LN DUNWOODY GA 30346	
BUBBS ANDREW ROBERT 4228 TOWNSEND LN DUNWOODY GA 30346	
ALENCASTRE PETERSON SUSANA HAYDEE 4117 TOWNSEND LN # 68 DUNWOODY GA 30346	
SIERRA ALBERTO M 4121 TOWNSEND LN DUNWOODY GA 30346	
XIE JUN 4211 TOWNSEND LN DUNWOODY GA 30346	
ACOSTA JHONNY ALEXANDER 4261 TOWNSEND LN DUNWOODY GA 30346	
DUGGIRALA KAVYA 4012 TOWNSEND LN DUNWOODY GA 30346	
MENDEL ALLISON BETH 4024 TOWNSEND LN DUNWOODY GA 30346	
PERIYASAMY MANIKANDAN 4032 TOWNSEND LN DUNWOODY GA 30346	
DALEUS NICOLE M 4100 TOWNSEND LN DUNWOODY GA 30346	
FELDKAMP JOSEPH RAYMOND 4108 TOWNSEND LN DUNWOODY GA 30346	
MWAPACHU BAHATI R 4176 TOWNSEND LN DUNWOODY GA 30346	

RICHARDSON DAVID M 2960 LAVISTA CT DECATUR GA 30033	
YANG YONGBIN 4260 TOWNSEND LN DUNWOODY GA 30346	
KOPPISETTI SIVAGANESH 4051 TOWNSEND LN DUNWOODY GA 30346	
PARMAR PRETESH 4145 TOWNSEND LN DUNWOODY GA 30346	
HALIMA DARYL 4187 TOWNSEND LN # 77 DUNWOODY GA 30346	
MANDAL KAUSTAV K 4036 TOWNSEND LN DUNWOODY GA 30346	
HAIDER DANIA LEITE 4050 TOWNSEND LN DUNWOODY GA 30346	
CHIN HORTENSE 4082 TOWNSEND LN DUNWOODY GA 30346	
LEE SOK P 4090 TOWNSEND LN DUNWOODY GA 30346	
TISHER ZACHARY 4202 TOWNSEND LN DUNWOODY GA 30346	
GANGI MATTHEW ROGER 4210 TOWNSEND LN DUNWOODY GA 30346	
WAD TARA ELIZABETH 4236 TOWNSEND LN ATLANTA GA 30346	
WELLS ERIN 4244 TOWNSEND LN DUNWOODY GA 30346	

DUDLEY DE MONTE LOVELL 4191 TOWNSEND LN DUNWOODY GA 30346	
MARTIN GISLAINE 4199 TOWNSEND LN # 80 DUNWOODY GA 30346	
CHIAO HUNG 4207 TOWNSEND LN DUNWOODY GA 30346	
JUNKIN DEBRA S 4265 TOWNSEND LN DUNWOODY GA 30346	
ORGAN DEDRA D 4000 TOWNSEND LN DUNWOODY GA 30338	
ZHANG YAN 4054 TOWNSEND LN DUNWOODY GA 30346	
YEH CHIH YIN 4086 TOWNSEND LN DUNWOODY GA 30346	
MILLER JAMES R 4120 TOWNSEND LN DUNWOODY GA 30346	
YU KEDUO 4172 TOWNSEND LN DUNWOODY GA 30346	
POLAVARAPU NATESH 4206 TOWNSEND LN DUNWOODY GA 30346	
KIM SANG KYUN 4240 TOWNSEND LN DUNWOODY GA 30346	
WANG XINYUE 4071 TOWNSEND LN ATLANTA GA 30339	
KONDAPALLY SRIKANTH 4133 TOWNSEND LN DUNWOODY GA 30346	

PATEL RITESHKUMAR 4195 TOWNSEND LN DUNWOODY GA 30346	
HORTON ANDREW 4020 TOWNSEND LN DUNWOODY GA 30346	
LLANO CARLOS 4028 TOWNSEND LN DUNWOODY GA 30346	
WIPFLI CHRISTINA LEE 4104 TOWNSEND LN DUNWOODY GA 30346	
PATEL NIRAV 4112 TOWNSEND LN DUNWOODY GA 30346	
NATARAJAN VIJAY 4186 TOWNSEND LN DUNWOODY GA 30346	
SOLORZANO GARCIA JOSE R 4194 TOWNSEND LN DUNWOODY GA 30346	
LEE GENE 4256 TOWNSEND LN DUNWOODY GA 30346	
CHUNG YOUNGHEE 4264 TOWNSEND LN DUNWOODY GA 30346	
VINCHURKAR ABHIJEET 4055 TOWNSEND LN ATLANTA GA 30346	
SHA XUE 4141 TOWNSEND LN DUNWOODY GA 30346	
THAKOR NEHA K 4149 TOWNSEND LN DUNWOODY GA 30346	
CHUGH VARUN 4008 TOWNSEND LN DUNWOODY GA 30346	

PERERA ASHAN RANJEEVA 4040 TOWNSEND LN DUNWOODY GA 30346	
HURLEY BRIDGET LYNN 4078 TOWNSEND LN ATLANTA GA 30346	
STOWERS DEBORAH JOAN 4132 TOWNSEND LN DUNWOODY GA 30346	
BENTLEY ANDREW BLAKE 4164 TOWNSEND LN DUNWOODY GA 30346	
KRISHNASAMY BHUVANESHKARTHICK 4198 TOWNSEND LN DUNWOODY GA 30346	
SHARMA SHREESH 4252 TOWNSEND LN DUNWOODY GA 30346	
BRAHMNALKAR ABHEE 4063 TOWNSEND LN DUNWOODY GA 30346	
STARUCH STEPHEN 4125 TOWNSEND LN ATLANTA GA 30346	
SAHNEY SHEEL 4203 TOWNSEND LN DUNWOODY GA 30346	
KENNEY LINDA 11 PERIMETER CTR E UNIT 2305 ATLANTA GA 30346	
ZAGORIA JANIS 11 PERIMETER CTR E UNIT 2307 ATLANTA GA 30346	
KAPPADAHI LINDA L 11 PERIMETER CTR E # 2402 ATLANTA GA 30346	
CORSO CHRISTOPHER SCOTT 11 PERIMETER CTR E UNIT 2407 ATLANTA GA 30346	

HOARAU NATHALIE 11 PERIMETER CTR E UNIT 1018 DUNWOODY GA 30346	
HINDRICHS JEAN C 11 PERIMETER CTR E CONDO 1301 ATLANTA GA 30346	
AZADI NAEIMEH 2341 BRIARLIEGH WAY DUNWOODY GA 30338	
CHANG SPENCER G 11 PERIMETER CTR UNIT 1319 ATLANTA GA 30346	
MOORE MELISSIA L 11 PERIMETER CTR E UNIT 1401 ATLANTA GA 30346	
WIENER LAURA B 11 PERIMETER CTR E # 1115 ATLANTA GA 30324	
PARK HAN NA 11 PERIMETER CTR E # 1208 ATLANTA GA 30324	
ZHU LIANG 7002 WALHAM GRV DULUTH GA 30097	
MAGUIRE SARA ANNE M 11 PERIMETER CTR E STE 1308 ATLANTA GA 30324	
HUGHES JOAN 11 PERIMETER CTR E # 2107 ATLANTA GA 30346	
ARCHER ANGELA W 11 PERIMETER CTR E # 2201 ATLANTA GA 30346	
OH MYONGHWAN R 2514 DUCK CLUB RD GREENSBORO NC 27410	
DAVIS SR GREGORY 11 PERIMETER CTR E UNIT 2405 ATLANTA GA 30346	

ENRIQUEZ VERONICA 11 PERIMETER CTR E # 1119 ATLANTA GA 30346	
SCHLENKE CAROLE V 1000 OAKPOINTE PL ATLANTA GA 30338	
MENDOZA DANIEL 11 PERIMETER CTR E APT 1203 DUNWOODY GA 30346	
KIM HYE JIN 11 PERIMETER CTR E APT 1305 ATLANTA GA 30346	
SIYARAM INVESTMENTS LLC 11 PERIMETER CTR E # 1306 ATLANTA GA 30346	
HINKLE STEVEN MICHAEL 11 PERIMETER CTR E # 1212 ATLANTA GA 30346	
GILCHRIST SYNETHA BENNETT 11 PERIMETER CTR E # 1213 DUNWOODY GA 30338	
KNOX TERESA L 11 PERIMETER CTR E # 1408 ATLANTA GA 30346	
SONG JESSICA 11 PERIMETER CTR E # 1409 ATLANTA GA 30346	
RUSSELL LYNNE A 11 PERIMETER CTR E UNIT 2202 ATLANTA GA 30346	
MARIA CHRISTOU ALEXANDER 1706 PENNINGTON PL SE ATLANTA GA 30316	
JOHNSON KATHRYN 11 PERIMETER CTR E UNIT 2403 ATLANTA GA 30346	
WALSH AMY 11 PERIMETER CTR E # 2406 ATLANTA GA 30346	

MILLER MARGERET 11 PERIMETER CTR E # 1120 ATLANTA GA 30346	
WILLIAMS BARRY B 11 PERIMETER CTR E APT 1201 ATLANTA GA 30346	
DIAZ JOSE DANILO 11 PERIMETER CTR E UNIT 1316 ATLANTA GA 30346	
GUENTERMANN PETER 11 PERIMETER CTR E # 1317 ATLANTA GA 30346	
MIRABELLA MICHAEL R 11 PERIMETER CT E UNIT 1420 ATLANTA GA 30346	
CAINION ANNECTRA 11 PERIMETER CTR E 1019 ATLANTA GA 30324	
BODNAR JANICE 11 PERIMTER CTR E UNIT 1210 ATLANTA GA 30346	
MCFADDEN DANIEL JR PO BOX 210432 ROYAL PLM BCH FL 33421	
JO HYUN BIN 11 PERIMETER CTR E # 1410 ATLANTA GA 30346	
LEE CAROL J 1110 LAKE STATION CT SUWANEE GA 30024	
SHEPHERD LISA 11 PERIMETER CTR E UNIT 2102 ATLANTA GA 30346	
YANG YIXIAO 11 PERIMETER CTR E # 2301 DUNWOODY GA 30346	
YOO YANE KIM 3923 ENSIGN CT CHAMBLEE GA 30341	

CHAMNESS LISA 11 PERIMETER CTR E # 1102 ATLANTA GA 30324	
TEDBALL LAURA A 11 PERIMETER CENTER E UNIT 1104 DUNWOODY GA 30346	
PATE OLIVIA 11 PERIMETER CTR E # 1217 ATLANTA GA 30346	
11 PERIMETER CENTER LLC 1971 WELLESLEY TRC DUNWOODY GA 30338	
MCGUIRE REVOCABLE TRUST THE 157 NARROWS DR WALESKA GA 30183	
ECHEGARAY RICARDO 5310 TROWBRIDGE DR ATLANTA GA 30338	
SANAMIHESARI FOROUD 11 PERIMETER CTR E UNIT 1111 DUNWOODY GA 30346	
AHRENS MARTIN 11 PERIMETER CTR E UNIT 1113 DUNWOODY GA 30346	
GONG MICHELLE 11 PERIMETER CTR E # 1310 ATLANTA GA 30324	
NICHOLS KAREN 11 PERIMETER CTR E # 1312 ATLANTA GA 30346	
POPOUITSAN ANNA 11 PERIMETER CTR E ATLANTA GA 30346	
LEMANSKI GRZEGORZ 11 PERIMETER CTR E # 2105 ATLANTA GA 30346	
NA KEVIN HAHUNG 1304 STELLA CT LAWRENCEVILLE GA 30046	

RODRIQUEZ NATALIA S 11 PERIMETER CTR E UNIT 2207 ATLANTA GA 30346	
MANNING MARGARET E 99 DUSTIN DR S ELLIJAY GA 30540	
HAMMOND JAMES ERVIN III 2257 SMITH AVE MARIETTA GA 30064	
NAMDAR MINOU 9335 CHARLYVILLE BLVD BEVERLY HILLS CA 90212	
STUBBLEFIELD KENNETH E 11 PERIMETER CTR E # 1216 ATLANTA GA 30346	
DWM REVOCABLE TRUST 11 PERIMETER CTR E UNIT 1417 ATLANTA GA 30346	
MCBRIDE MOLLY E 11 PERIMETER CTR E 1419 ATLANTA GA 30346	
WEIDLE PAUL J 7820 LANDOWNE DR SANDY SPRINGS GA 30350	
GILMORE DANIEL 11 PERIMETER CTR E # 1012 ATLANTA GA 30324	
MENDES REGINA 11 PERIMETER CENTER E APT 1313 ATLANTA GA 30328	
CAPIZZI ROBERT 11 PERIMETER CTR E UNIT 1315 ATLANTA GA 30346	
PLEIMAN KRISTINA 11 PERIMETER CTR E # 1413 ATLANTA GA 30324	
WARREN LAURA L 11 PERIMETER CENTER E UNIT 1415 ATLANTA GA 30346	

RABOW LISA L 11 PERIMETER CTR E UNIT 2106 ATLANTA GA 30346	
DUDLEY K UPTON TRUST 1111 ORONOCO ST 530 ALEXANDRIA VA 22314	
LIN SHIFENG 11 PERIMETER CTR E UNIT 2306 ATLANTA GA 30346	
EVANS JESSICA S 3224 W 16TH AVE DENVER CO 80204	
CORLEY RONALD D JR 11 PERIMETER CTR E # 1117 ATLANTA GA 30346	
FENN MICHAEL B 11 PERIMETER CENTER EAST # 1204 ATLANTA GA 30346	
SHAGHANTI MANOHAR 11 PERIMETER CTR E APT 1304 ATLANTA GA 30346	
LAZAR CLARA 11 PERIMETER CTR E # 1320 ATLANTA GA 30346	
LORIMER ADAM WILLIAM 11 PERIMETER CTR E UNIT 1416 DUNWOODY GA 30346	
KIANI KAVEH G 11 PERIMETER CTR E # 1013 ATLANTA GA 30346	
GREGORY JALEN A 11 PERIMETER CTR E UNIT 1207 DUNWOODY GA 30346	
PRATHER STEPHANIE M 11 PERIMETER CTR E APT 1214 ATLANTA GA 30324	
TRINH UOC DINH 11 PERIMETER CENTER E 1407 ATLANTA GA 30346	

CRIM ROGER M 11 PERIMETER CTR E # 1414 ATLANTA GA 30346	
MCALLISTER DONALD I 11 PERIMETER CTR E # 2302 ATLANTA GA 30346	
PARK JISOO 11 PERIMETER CENTER EAST # 2304 ATLANTA GA 30346	
AGOSIN MARIA TERESA 2903 PERRINGTON WAY MARIETTA GA 30066	
CALLAGHAN ANN E 11 PERIMETER CTR E UNIT 1105 ATLANTA GA 30346	
NEGA TSEGA 11 PERIMETER CTR E # 1218 ATLANTA GA 30346	
BENSON CAROLYN A 11 PERIMETER CTR E 1220 ATLANTA GA 30346	
GRUCZA LOU A JR 11 PERIMETER CTR E # 1402 ATLANTA GA 30346	
GLADDEN ELIZABETH E 11 PERIMETER CTR E # 1404 ATLANTA GA 30346	
BAILEY ELYSE S 11 PERIMETER CTR E UNIT 1406 ATLANTA GA 30346	
CHUI YUJIE 5865 BAILEY RIDGE CT JOHNS CREEK GA 30097	
TOLKACHEVA MARINA 11 PERIMETER CTR E 1112 ATLANTA GA 30324	
KUMAR SRITI 11 PERIMETER CTR E UNIT 1309 ATLANTA GA 30324	

GRAND L AND L REALTY LLC 14 BELVEDERE CT MANHASSET NY 11030	
VILLELA MICHAEL J 11 PERIMETER CTR E # 2104 ATLANTA GA 30346	
KAFIE FERNANDO E 4445 DEVEREUX DR 2204 PENSACOLA FL 32504	
BARTON EUGENIA T 11 PERIMETER CTR E 2401 ATLANTA GA 30346	
TOMAYKO THOMAS E 11 PERIMETER CTR E # 1106 ATLANTA GA 30346	
CONDON FRANCIS B IV 11 PERIMETER CTR E UNIT 1206 ATLANTA GA 30346	
CORNELIUS JENNIFER THOMAS 11 PERIMETER CTR E # 1302 ATLANTA GA 30346	
JEAN JEAN-MARIE R 3405 FLEETWOOD DR EL SOBRANTE CA 94803	
BENN ROSA 11 PERIMETER CTR E # 1418 ATLANTA GA 30346	
KENWORTHY ARTHUR R 11 PERIMETER CTR E UNIT 1011 ATLANTA GA 30324	
YARBERRY CHRISTIE 11 PERIMETER CTR E UNIT 1114 ATLANTA GA 30346	ign
YOUNG PHILLIP D 11 PERIMETER CTR UNIT ATLANTA GA 30346	
CLOITRE STEPHAN 5110 ASHMONT CT E DUNWOODY GA 30338	

KIM TAI YOUNG 11 PERIMETER CTR E UNIT 1314 ATLANTA GA 30324	
NGUYEN GIANG LINH 11 PERIMETER CTR E # 1412 ATLANTA GA 30324	
PARK PLACE OWNERSHIP LLC 3625 CUMBERLAND BLVD SE # 420 ATLANTA GA 30339	
ODOM KENNETH R JR 1475 OLD SPRING HOUSE LN DUNWOODY GA 30338	
LAPAYEV IGOR 4495 VILLAGE SPRINGS RUN DUNWOODY GA 30338	
BEVERLY MACK 1470 OLD SPRING HOUSE LN DUNWOODY GA 30338	
STAVROPOULOS MELISSA A 1463 OLD SPRING HOUSE LN DUNWOODY GA 30338	
BULPITT WILLIAM S 4491 VILLAGE SPRINGS RUN ATLANTA GA 30338	
EMERALD CAPITAL INVESTMENTS 4060 PEACHTREE RD NE # D260 ATLANTA GA 30319	
BAIRD AARON MICAH 4396 OLD GEORGETOWN TRL ATLANTA GA 30338	
DUNWOODY CITY OF 41 PERIMETER CTR E STE 250 DUNWOODY GA 30346	
LINEBERGER HAYDEN LEWIS 4551 CHINABERRY LN WINSTON SALEM NC 27106	
LEDFORD ROBERT 4373 OLD GEORGETOWN TRL DUNWOODY GA 30338	

DAVIS ROBERT LOUIN IV 4361 OLD GEORGETOWN TRL DUNWOODY GA 30338	
JONES DAVID R 4412 OLD GEORGETOWN TRL DUNWOODY GA 30338	
COWART DAVID H PO BOX 88243 ATLANTA GA 30356	
LOPEZ-ZENO JOSE A 4420 OLD GEORGETOWN TRL ATLANTA GA 30338	
NOBLE SHELLEY 4341 OLD GEORGETOWN TRL DUNWOODY GA 30338	
WALDMAN JONATHAN 4404 OLD GEORGETOWN TRL DUNWOODY GA 30338	
MORRIS SETH 1506 CONGRESS CIR DUNWOODY GA 30338	
HENNESSY REGINA HAUCK 4362 CONGRESS CT DUNWOODY GA 30338	
RIVERA JUDY 4370 CONGRESS CT DUNWOODY GA 30338	
MILLER VLADI K 1494 CONGRESS CIR DUNWOODY GA 30338	
PARK PLACE AT DUNWOODY EDENS LLC 1221 MAIN ST STE 1000 COLUMBIA SC 29201	
MS. MADALYN SMITH, SENIOR PLANNER CITY OF DUNWOODY 4800 ASHFORD DUNWOODY RAOD DUNWOODY GA 30338	

# Attachment C – 2



May 10, 2022

### VIA FIRST CLASS U.S. MAIL

## Invitation to Community Meeting – Applications for New Site Plan, Modified Conditions, and Two Special Land Use Permits: 41, 47, and 53 Perimeter Center East

Dear Property Owner,

Grubb Properties, the owner of the property referenced above, is preparing an application affecting the property, which currently contains only office uses and surface parking lots, to allow for its redevelopment as a mixed-use project including office, a medical facility, active street-level uses, residential uses, and retail/restaurant uses, along with structured parking and substantial greenspace. The property is currently zoned PC-2 (Perimeter Center, Subarea 2), with conditions. Grubb is not seeking to rezone the property but will be seeking approval of a new site plan and a modification to the zoning conditions approved in December 2019. In addition, we will be requesting approval of two Special Land Use Permits related to the project.

As part of the process, we are holding a community meeting to help inform you about the proposed project, inform ourselves about your interests and concerns regarding the project, provide an opportunity for you to ask questions, and create a forum through which we can begin efforts to resolve any concerns. You have received this invitation because Dunwoody staff's records show you as the owner of residentially-zoned property within 1,000 feet of the property.

The details of the meeting are as follows:

Date: Time:

Thursday, June 2, 2022 6:00 p.m. – 7:00 p.m.

Location:

Grubb Properties Atlanta Office

47 Perimeter Center East, Suite 530

Dunwoody, Georgia 30346

Thank you for your time and consideration. I look forward to seeing you June 2nd.

Sincerely,

Paul O'Shaughnessy (19) 10, 2022 14:30 EDT)

Paul O'Shaughnessy, Senior Vice President

CHARLOTTE 4601 Park Road, Charlotte, NC 28209 T. 704 372 5616 F. 704 372 9882 CARY 117 Edinburgh S Drive, Cary, NC 27511 T. 919 461 3950 F. 919 461 3939 WINSTON-SALEM 500 W 5th Street, Winston-Salem, NC 27101 T. 336 923 7650 F. 336 777 0624 ATLANTA 47 Perimeter Center East, Atlanta, GA 30346 T. 770 604 3387 F. 770 604 3959

grubbproperties.com

# **AFFIDAVIT OF MAILING**

Date of Mailing:

May 10, 2022

Property Address:

41, 47, and 53 Perimeter Center East

"I SWEAR THAT ON THE ABOVE DATE, I PERSONALLY CAUSED THE ATTACHED
'INVITATION TO COMMUNITY MEETING' TO BE MAILED TO ALL OWNERS OF
RESIDENTIALLY-ZONED PROPERTY WITHIN 1,000 OF THE PROPERTIES IDENTIFIED
ABOVE AS SHOWN OF THE RECORDS PROVIDED TO ME BY THE STAFF OF THE
CITY OF DUNWOODY'S COMMUNITY DEVELOPMENT DEPARTMENT AND TO SUCH
STAFF AS SHOWN ON THE ATTACHED LIST."

Signature of Affiant

DAVID C. KIRK
Affiant Name

PERSONALLY APPEARED BEFORE ME PERSON OF THE ABOVE NAME, WHO SWEARS THAT THE INFORMATION CONTAINED IN THIS AFFIDAVIT IS TRUE AND CORRECT TO HIS BEST KNOWLEDGE AND BELIEF.

Notary 5-10-2025

Date

EXPIRES

GEORGIA

FUBLIC

FUBL

# Attachment C – 3

# PARK AT PERIMETER CENTER EAST APPLICANT-INITIATED MEETING SIGN-IN SHEET Thursday, June 2, 2022

JAMIS EAGOLIX	Des McALL, STER Shirter Mcallister	LAVID JONES	Robert Lestron)	Ernest Gildnrist
13 sociate gnail con	11 PERIMETER CTR 1= #2302 COMMCALL @ DELLSOUTH- NET	HHIZ OLD GEDNESEMN THAIL DUONES @CSGADVISORS.COM	14373 OLD GEORGETOWN TEL DWW WOODY GA 30338 1 4CHYDGGGGGGGGGGGGGGGGGGGGGGGGGGGGGGGGGGGG	11 Pevimeter Ct. East #1213 Dunwoody GA 30346

# PARK AT PERIMETER CENTER EAST APPLICANT-INITIATED MEETING SIGN-IN SHEET Thursday, June 2, 2022

William Bulditt	BHUVANESH KRISHNASAMY & 41	Adrian & Pauline Gardiner		NAME ADDR
4+91 Village Springs Run Atmin 30338	4198 TOWNSEND LN, , DUNWOODY, GA 30546	4152 TOWNSEND La. DUNWOODY GA 30346	PREMETER CENTER = #2804 ATHOTA, GA 30346	ADDRESS/EMAIL  11 PERIMETER OTR & #2305  ATUANTA, GA 30342

# PARK AT PERIMETER CENTER EAST APPLICANT-INITIATED MEETING SIGN-IN SHEET Thursday, June 2, 2022

# EXHIBIT E

#### **Environmental Site Analysis (ESA) Form**

#### 1. CONFORMANCE WITH THE COMPREHENSIVE PLAN

The proposed Project consists of the redevelopment of a 19.5-acre tract that currently contains three multi-story office towers and associated surface parking into a unified and vibrant mixed-use development. All three of the existing office buildings, comprising approximately 285,000 square feet of office space, are planned to remain, with the potential repurposing of some ground floor space for accessory retail uses. New development will consist of the new ProMedica medical building containing up to 150 beds and approximately 90,000 square feet of overall space; 2 new residential buildings including up to 610 total multifamily units (approximately 250 of which would be age-restricted); along with associated street front and stand-alone amenity, retail, and restaurant space; approximately 1,227 parking spaces at street level and within a parking deck, streetscape, landscape, green space, and pedestrian improvements.

In addition to the three existing office towers, which will remain, and surface parking fields, the Subject Property currently includes limited internal pedestrian facilities with associated landscaping, landscaped islands in the parking fields, and landscaped areas adjacent to the existing buildings. The site elevation rises substantially from the southern portion of the Subject Property to the north end of the Subject Property.

All surrounding properties are currently developed or under development for a variety of uses. Adjacent property to the south is developed as multi-story office space. The adjacent properties to the east are developed as multi-story office space and a townhome development. The adjacent property to the north is developed as multi-family residential apartment project. The adjacent property to the west is also developed as a multi-family residential apartment project.

Included with the application materials is a conceptual site plan for the proposed project.

The proposed Project conforms to the vision, goals, and policies of City of Dunwoody's 2015 – 2035 Comprehensive Plan (the "Plan") and, in particular, a number of the Plan's overarching goals and the portions of the Plan addressing the Perimeter Center Character Area.

The proposed Project supports the vision of the Plan to help make Dunwoody a "dynamic, innovative community, where individuals, families, and businesses can thrive through all stages of life and career" through the creation of a mixed-use, pedestrian-friendly development containing high-quality office, residential, medical facilities, standalone restaurant/retail space, and accessory retail/active space in an attractive, sustainable, walkable environment with easy access to other transportation modes. These elements of the Project support the Plan's overarching goals to "nurture"

Dunwoody as a place to locate and grow business" to "increase connectivity and enhance transportation options for all forms of travel" and to "maintain a commitment to sustainable practices." Much of the current surface parking field on the Subject Property will be eliminated as part of the redevelopment, thus satisfying another stated goal of the Plan, to "transform target redevelopment areas," such as the Perimeter Center area. The range of residential options, the Project's green space, the medical facility, and other Project amenities will support the Plan's goal of "making aging in place a more achievable reality."

The design of the proposed Project will foster pedestrian and bicycle movements both internally and from the Subject Property to nearby transit, retail, restaurant, and housing opportunities, while providing easily accessible and safe offstreet parking for automobile commuters and visitors. As shown in the project renderings submitted with the rezoning application, and as required by the Perimeter Center Overlay District's regulations, the proposed Project also will support the Plan's call for high-quality design and materials. The Plan's vision for the addition of public gathering spaces and pocket parks will be satisfied through the creation of a mix of landscaped and hardscaped plazas, parkways, and outdoor spaces within the Project that will provide pedestrian linkages to existing and proposed civic and green space in the surrounding area. The centerpiece of the Project, a 2-acre park space, will offer much-needed green space to occupants of the Project, visitors, and the public at large, thus supporting the goal of the Plan to "expand the City's parks and greenspace."

In addition to its conformity with the Plan's policy and intent, the proposed Project also satisfies several of the goals and objectives of the Perimeter Center Livable Centers Initiative Study (the "LCI Study") and updates performed by the City in cooperation with the DeKalb Perimeter Community Improvement District ("DPCID"). The proposed Project will provide internal pedestrian connectivity between the office, residential, medical, retail/restaurant, and park components of the development. In addition, pedestrian improvements will enhance pedestrian and green space connectivity external to the Project to other nearby developments, the MARTA system, and the emerging network of parks in the area, including the City's "Perimeter Center East Park" located just to the east of the Project.

Replacement of much of the extensive surface parking lot on the Subject Property with a vibrant, integrated, mixed-use development will stand as a model for retrofitting sites developed using outdated suburban models that favored single-occupant vehicle traffic and ignored the potential benefits of a vibrant pedestrian environment. The proposed Project will provide a sense of place for residents, workers, and visitors to the development through plazas, walkways, green space, and an active pedestrian environment. Overall, the proposed Project intends to transform the Subject Property from an under-utilized and over-parked suburban office model to a vibrant urban environment that takes advantage of and enhances both internal and external connections to transit, jobs, housing, and other nearby developments in the area.

#### 2. ENVIRONMENTAL IMPACTS OF THE PROPOSED PROJECT

- **a. Wetlands** There are no wetlands that exist on the Subject Property based on observation and the National Wetlands Inventory map from the US Fish and Wildlife.
- **b.** Floodplain Based on FEMA Firm Map 13089C0012, effective on May 16, 2013, there are no portions of the Subject Property located within the 100-Year Floodplain.
- **c. Streams/Stream Buffers** There are no streams located on the Subject Property, or within 75' of the Subject Property.
- **d. Slopes exceeding 25 percent over a 10-foot rise in elevation** There are a few areas on the Subject Property where the site slopes are greater than 25 percent over a 10-foot rise in elevation. These areas are located along the perimeter of the area next to Perimeter Center East and along the northwestern property boundary. These areas are a very limited portion of the Subject Property and are not proposed to be impacted given their location.
- **e. Vegetation** Given the developed condition of the Subject Property, there are no significant areas of vegetation on site.
- **f. Wildlife Species (including fish)** Given the developed condition of the Subject Property, there are no wildlife species existing on site.
- **g.** Archeological/Historical Sites There are no known historic buildings, sites, districts or archeological resources on or adjacent to the Subject Property. Accordingly, the zoning proposal will have no adverse effect on any such historic or archeological resources.

#### 3. PROJECT IMPLEMENTATION MEASURES

The following measures will be enforced during implementation of the proposed development program:

- **a. Protection of environmentally sensitive areas** The proposed development has taken into consideration the previously mentioned environmentally sensitive areas. The majority of the existing steep slope areas will be left undisturbed by the proposed site development.
- **b. Protection of water quality** Compliance with current State & City of Dunwoody stormwater code requirements and NPDES requirements during construction and redevelopment of the site will greatly improve water quality in stormwater discharge flows from the project area.

- **c. Minimization of negative impacts on existing infrastructure** Critical infrastructure will be protected during the redevelopment of the site, with traffic congestion impacts identified and mitigated in coordination with the City of Dunwoody.
- **d. Minimization of impacts on archeological/historically significant areas** There are no known historic buildings, sites, districts or archeological resources on or adjacent to the Subject Property. Accordingly, the zoning proposal will have no adverse effect on any such historic or archeological resources.
- **e. Minimization of negative impacts on environmentally stressed communities** There are no such communities located on or adjacent to the Subject Property. Accordingly, the zoning proposal will have no negative impacts on environmentally stressed communities.
- **f. Creation and preservation of green space and open space** The proposed development will utilize a multi-story medical facility, multi-story residential buildings, and structured parking to reduce the impervious footprint on the site. Additionally, the redevelopment program will provide substantial green space and open space associated with the proposed zoning classification, including a new two-acre park.
- **g.** Protection of citizens from the negative impacts of noise and lighting Due to the location of the Subject Property and the nature of the surrounding uses, it is not anticipated there will be any such impacts.
- h. Protection of parks and recreational green space Existing parks and recreational green space areas will not be impacted by the proposed redevelopment program. In fact, redevelopment of the site as proposed will increase the amount of green space in the City through the addition of a 2-acre central green space, among other landscaping enhancements, and the proposed multi-use path will link to other greenspace in the City.
- **i. Minimization of impacts to wildlife habitats** Given the developed condition of the site, there are no wildlife habitats within the proposed development area.

### **EXHIBIT F**

### Park at Perimeter Center East – Site Photos

(All photos pulled from Google Street View)

#### A. Entrance #1 from Perimeter Center East



#### B. Entrance #2 from Perimeter Center East



#### C. Entrance #3 from Perimeter Center East



### D. Entrance #4 from Perimeter Center East



#### E. Entrance #5 from Perimeter Center East




#### F. Entrance #6 from Perimeter Center East



### G. Building 41 From NE Parking Field



H. Building 41 from NW Parking Field



### I. Buildings 41 & 47 from W Parking Field



### J. NW Parking Field



K. Building 53 from SW Parking Field Showing 64 Perimeter Center East (not on Subject Property)




L. Building 53 from SE Parking Field



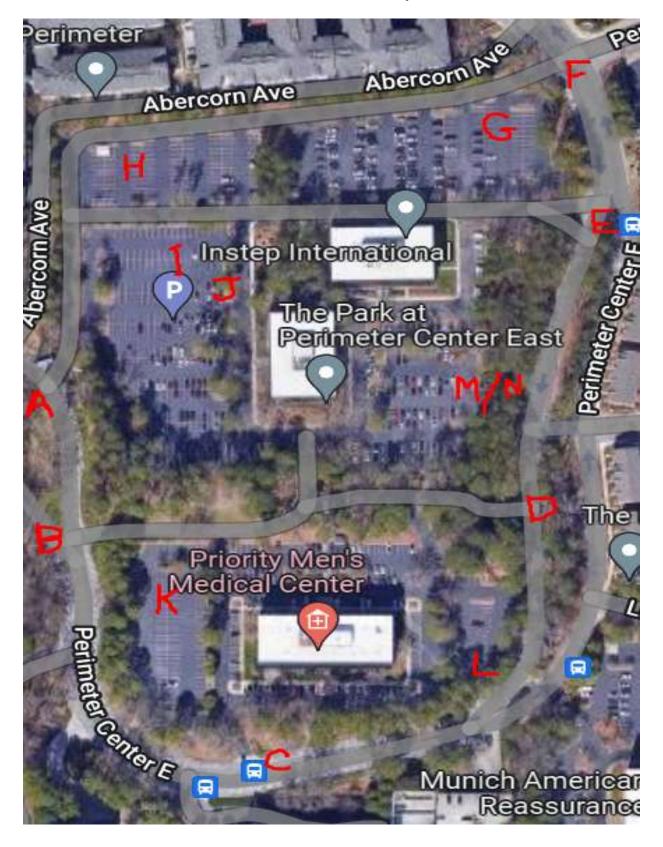
M. Buildings 41 and 43 from E Parking Field (location of proposed park)



N. Townhomes from E Parking Field/Location of Park (same location as Photo "M")



### **Photo Location Key**



### EXHIBIT G

### Proposed Modifications to Original Conditions of Zoning Adopted December 10, 2019 for RZ 18-02 and SLUP 18-02(A&B)

Should the Mayor and Council approve the rezoning of the subject properties from O-I (Office-Institution) DistrictPC-2 (Perimeter Center, Subarea 2) to PC-2 (Perimeter Center, Subarea 2) District for the purposes of adopting a new site plan and modifying conditions and approve Special Land Use Permits from Chapter 27, Section 27 104(f)(2) to permit a Development of Regional Impact and Section 27 105(b) to modify the build-to-zone of a general building-Figure 27-104-6, Table of Permitted Uses, to allow a Multi-unit Residential Building, Rental and a Medical Facility including Group Living (Nursing Home), staff recommends approval be subject to the following conditions:

EXHIBIT A: Conceptual Site Plan, completed by Kimley Horn, dated August 28\_\_, 202218
EXHIBIT B: Phasing Plan, completed by Kimley Horn, dated August 28\_\_, 201822

- 1. The Subject Property is hereby rezoned from the PC-2 (Perimeter Center District Subarea 2) O I (Office Institution) zoning classification to the PC-2 (Perimeter Center District Subarea 2) zoning classification to allow for the development of up to 3700,000 square feet of office space in three existing multi-story buildings, up to 900-610 residential units in four-two stand-alone multi-story buildings, a Medical Facility including Group Living/Nursing Home in a stand-alone multi-story building, and up to two stand-along two-story retail/restaurant buildings, together with accessory space and associated parking structures, one of which will be lined with residential units along its frontage (the "Development");
- Maximum building heights in the Development shall be governed by the requirements of the PC-2 District, as set forth in Figure 27-104-3 in Section 27-104(c)(1) of the Perimeter Center Districts\_, except, to the extent that the additional building height of the 20-story office tower found on the southern portion of the site as depicted in Exhibit "A" is hereby approved as a condition of zoning;
- Two Special Land Use Permits, as more specifically described in the Application materials submitted in support of Cases SLUP 1822-02A\_-A\_and SLUP 2218-02B\_-B, are hereby approved. SLUP 18-02A and SLUP 18-02B shall remain valid;
- 4. The phasing of the Development's construction shall generally conform to the a Phasing Plan attached as Exhibit "B." Except as otherwise provided in these conditions, the Owner shall have the sole right to determine the specific sequence of the buildings and other improvements with each Phase. Improvements on Perimeter Center East as indicated on the Conceptual Site Plan, with the exception of the multi-use trail described in Condition 8, shall be developed concurrently with the adjacent phase of Development; provided, however, the Owner shall have the right, in its sole discretion, to construct any improvements shown on Perimeter Center East in advance of the adjacent phase's construction. The Owner agrees to consult with the City's Community Development Director on any changes to the proposed Phasing Plan;
- 5. At least fifty percent (50%) of the ground level north-south secondary linear street frontage of residential buildings B1, B2, and D1 Block D as shown on the Conceptual Site Plan, together with the frontage of the townhomes lining Deck B, shall contain an active use to a depth of at least 20 feet from the face of such buildings. Such active uses may include, but shall not be limited to, retail space, restaurants or other food sales, building leasing areas, resident lounges, lobbies, fitness centers, cycle training and cycle maintenance areas, live-work units, and residential stoops (which shall not be required to meet the 20-foot depth requirement). At least 100 linear feet of such active use space shall be designed so as to be capable of conversion to retail or restaurant space in response to market demand in the future. An additional 100 linear feet of space within

Formatted: Font: Verdana, Bold

 $\textbf{Formatted:} \ zzmpTrailerItem$ 

Formatted: Default Paragraph Font

the Development shall be designed so as to be capable of conversion to retail or restaurant space in response to market demand in the future. Residential buildings B1 and D1, as well as the new office building, shall each be designed so as to contain at least 2,500 square feet of space that may be converted to retail or restaurant uses. At project buildout, the Development shall contain a minimum of 12,500 square feet of retail or restaurant space and the Owner may convert up to an additional 15,000 square feet of office space to retail, depending on demand. The particular mix of active uses and timing of conversion to retail or restaurant space shall be determined by the Owner in its sole discretion, following consultation with the Community Development Director;

- 6. Title to the Subject Property may be held in different ownership through any legal means, even if any of the resulting separately-owned parcels or tax parcels would not meet all of the PC-2 requirements and these conditions (the "Requirements") following legal separation provided that (1) collectively, the separately-owned parcels or tax parcels meet all of the Requirements and function together as a unified development site allowing vehicular and pedestrian circulation as well as the sharing of common area amenities, (2) the Subject Property is not divided in a manner that prevents vehicular access to sufficient parking entrances or exits by occupants of any structure or prevents access to the entire Development by police, fire and emergency service personnel; provided, however, the Owner shall have the right, in its sole discretion, to provide dedicated entry and secure access to all or any portion of the parking spaces within the parking decks; (3) the owner of a resulting separate parcel or tax parcel previously developed pursuant to the Requirements shall be allowed to rebuild equal or lesser floor area of any structure located on such separate parcel or tax parcel; and (4) no additional signage will be allowed beyond that permissible for the entire Subject Property under the City of Dunwoody Sign Ordinance:
- 7. Construction of the proposed Main Park shown on the Conceptual Site Plan (Exhibit "A") shall be completed prior to the issuance of the Certificate of Occupancy for any residential units in excess the first 300 units constructed as part of the Development;
- 8. The portion of the multi-use path crossing of Perimeter Center East within the City right-of-way, as shown on the Conceptual Site Plan (Exhibit "A"), shall be constructed within six months of the issuance of the Phase I Land Disturbance Permit. The remaining portion of the multi-use path shall be constructed concurrently with the proposed Main Park shown on the Conceptual Site Plan in consultation with the City's Parks Director and Director of Public Works. Upon completion of the portion of the multi-use path crossing within the City right-of-way, the City shall assume all responsibility for that portion of the path crossing's maintenance, safety, and repair;
- Pursuant to O.C.G.A Section 36-71-1, et seq., the Owner shall enter into a Development Agreement with the City to contribute no more than \$100,000 toward the design and construction of additional transportation infrastructure improvements located in the vicinity of the Development, such improvements to be determined and constructed by the City;
- 10. Prior to the issuance of a building permit, a final plat of the Subject Property shall be reviewed and approved by the City of Dunwoody and recorded with DeKalb County;
- 11. The Owner shall maintain the existing intersection configuration and laneage at Perimeter Center East and Driveway #2, identified as intersection number 7 in the traffic impact study, as required by the Development of Regional Impact Review GRTA Notice of Decision dated October 5, 2017;
- 12. The Owner shall provide a TY2 transition yard type adjacent to the northern property line of the Subject Property. Within such TY2 transition yard, a pedestrian connection shall be provided between the Subject Property and the adjacent property to the north, at the approximate location indicated on the Conceptual Site Plan (Exhibit "A"); provided, however, the Owner shall not be required to construct such connection if the owner of the

Formatted: zzmpTrailerItem

Formatted: Default Paragraph Font

- adjacent property to the north refuses to provide necessary easements for the construction and use of such pedestrian connection;
- 13. The Owner shall continue to participate financially on a pro rata basis in the existing private shuttle service between the Dunwoody MARTA rail station, the Development, and other developments in the Perimeter Center East area. Should operations of the existing private shuttle terminate, the Owner will work with the Director of Community Development, and staff of the Perimeter Community Improvement District, MARTA, and other parties as appropriate to participate in other private shuttle operations in the area and facilitate MARTA bus service improvements;
- 14. If the proposed Development's vertical construction or equipment exceeds 200 feet above ground level, a completed FAA Form 7460-1 ("Notice of Proposed Construction or Alteration") must be submitted to the Federal Aviation Administration.
- 15. It is understood that the precise layout of the proposed Development has not been finalized to the extent of producing construction drawings; however, the location of all buildings, streets, driveways, and pedestrian amenities such as plazas, parks, sidewalks, pathways, and other green space shall be substantially similar to that depicted in the Conceptual Site Plan attached hereto as Exhibit "A." As the Conceptual Site Plan is finalized for purposes of seeking a Land Disturbance Permit, the Owner agrees to consult with the City's Community Development Director on any minor changes to the proposed Site Plan. To the extent any construction activities or improvements associated with the Development may occur or be located on property owned by the City, the City will cooperate with the Owner and grant all easements necessary to construct the Development and associated improvements. The precise location of such easements shall be identified as construction drawings are finalized;
- 16. All streets internal to the Development shall be of the street type depicted on the Conceptual Site Plan and shall remain private. Once constructed, the general public shall have access to such streets, however; the Owner shall consult with the Community Development Director, the Director of Public Works, and the Police Chief and/or Fire Chief prior to limiting access to the streets for purposes of security, safety, or any other purpose. Pedestrian facilities, on-street parking, and bicycle facilities within the Development and on Perimeter Center East shall be constructed in general accordance with the Conceptual Site Plan, with minor variations subject to approval by the Director of Community Development and the Public Works Director;
- 17. The total number of parking spaces located in <a href="the-parking">the-parking</a> structures otherwise required by the Zoning Ordinance may be adjusted downward to reflect any changes in the square footage of any of the uses in the Development, to assure adequate parking, to account for access to transit, or to account for shared parking. Shared parking facilities may be approved by the Director of Community Development pursuant to Section 27-204(g) of the Zoning Ordinance. The Owner shall have the right, in its sole discretion, to provide dedicated entry and secure access to all or any portion of the parking spaces within the parking decks. In addition, the Owner shall make deeded/dedicated parking spaces available for a fee to residential property owners, such fee to be determined in the sole discretion of the Owner;
- 18. At Development build-out, no more than ten percent (10%) of the total residential units within the Development shall be 3-bedroom units or larger;
- 19. The parking structures will use compatible materials to the building and street level facades, shall incorporate architectural elements to provide visual screening of vehicles and interior lighting, and may provide sufficient open areas to allow natural ventilation. As building designs are finalized for purposes of seeking a Building Permit, the Owner agrees to consult with the City's Community Development Director on any minor variations from the Building Design Criteria;
- 20. The Owner will commit at least \$50,000 toward public art to be installed in the Main Park shown on the Conceptual Site Plan (Exhibit "A"). The Owner shall provide these funds in

Formatted: zzmpTrailerItem

Formatted: Default Paragraph Font

tandem with the construction of the Main Park and shall include a process to engage the local arts community to generate excitement around the art, the Park, and the bike/pedestrian path;

- 21. To the extent permitted by law or regulation, no more than ten percent (10%) of the residential units in the proposed development may be made available for rent by the owner(s) of such units at any one time. This requirement shall be included in any governing documents of any Property Owners' Association or Condominium Association, as applicable, to be formed in connection with this proposed development; and
- 22.-21. Pursuant to O.C.G.A Section 36-71-1, et seq., the Owner shall enter into a Development Agreement with the City to contribute up to fifty percent (50%) of the funds needed for the design and construction of a "best practices" multi-use bicycle facility connecting the Subject Property along Perimeter Center East to its southern intersection with Ashford-Dunwoody Road, such improvement to be designed and constructed at the direction of the Owner. Construction of this improvement shall begin no later than the date on which the Land Disturbance Permit is issued for the new office building designated as "Block D2" on the Site Plan the Age-restricted residential building, provided the City contribution has been made and the City has acquired any right-of-way and easements necessary for the construction of such improvement. In no event shall the total of such contribution by the Owner exceed \$175,000.
- 23. No more than 10% of units may be rented at any one time and short term rentals (i.e. VRBO, AirBnb) shall be prohibited.
- 24.22. All site, outdoor, and structured parking lighting shall be 3500K or lower color temperature, and 85 Color Rendering Index (CRI) or higher.

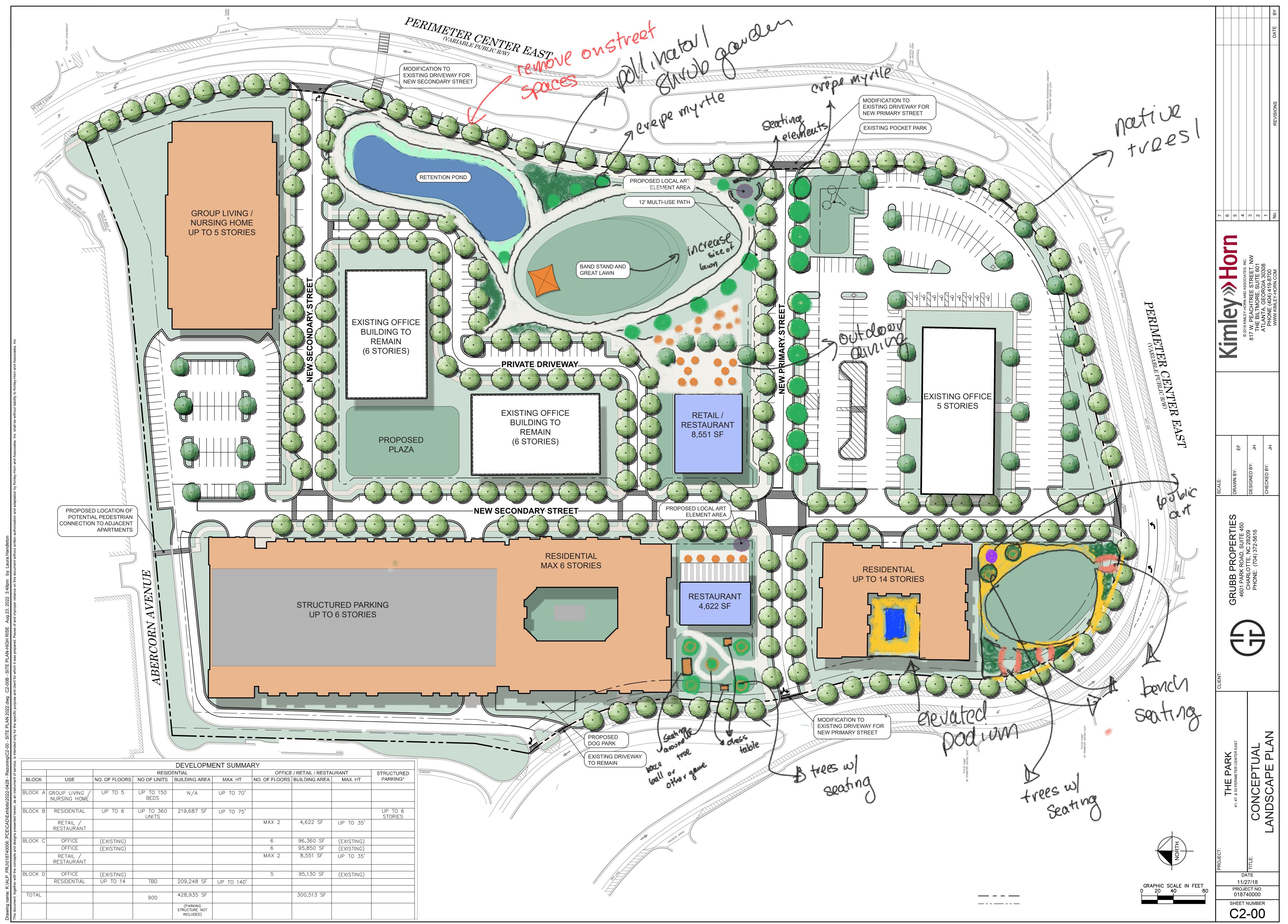
Formatted: Highlight

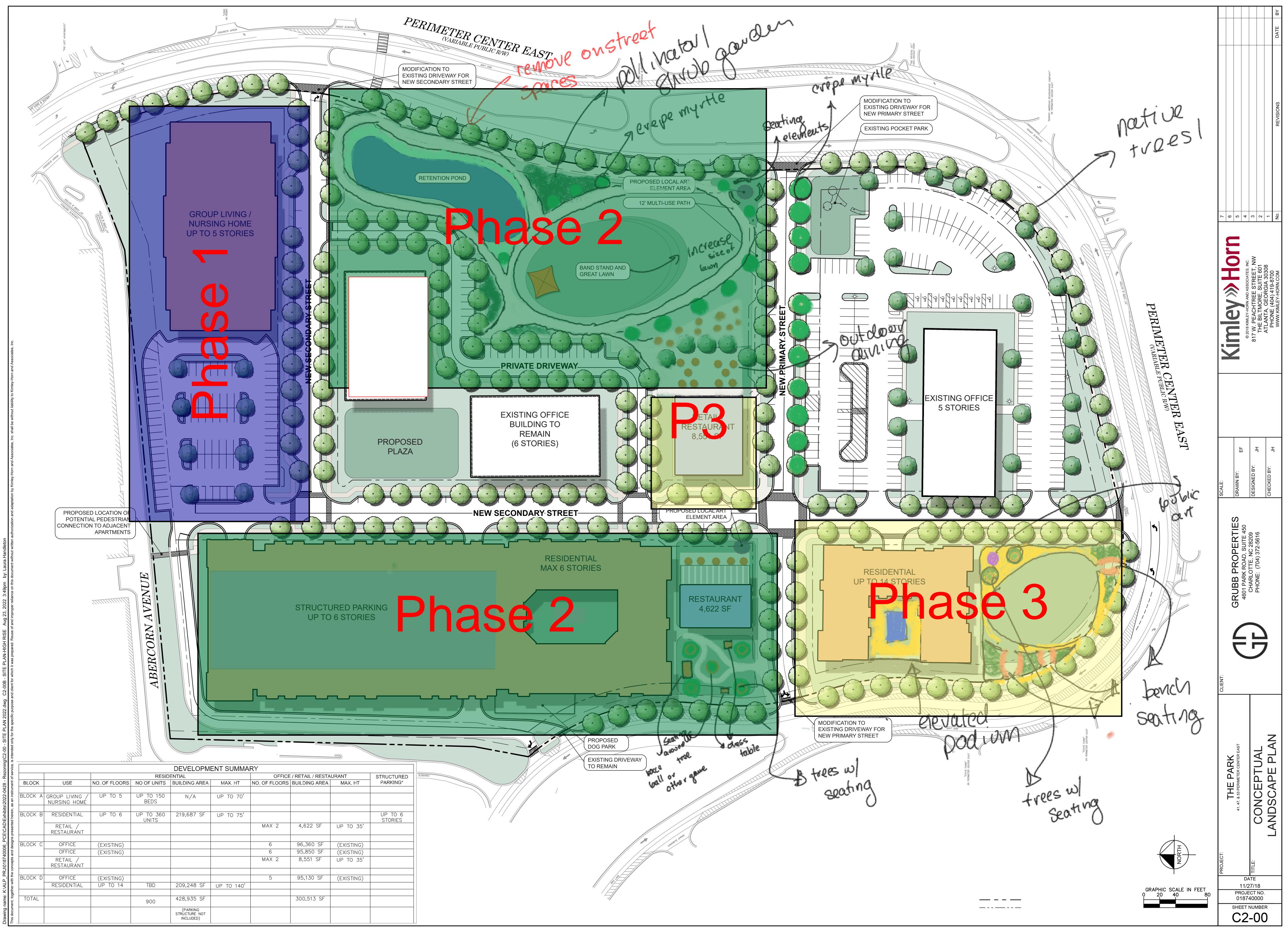
Formatted: Highlight

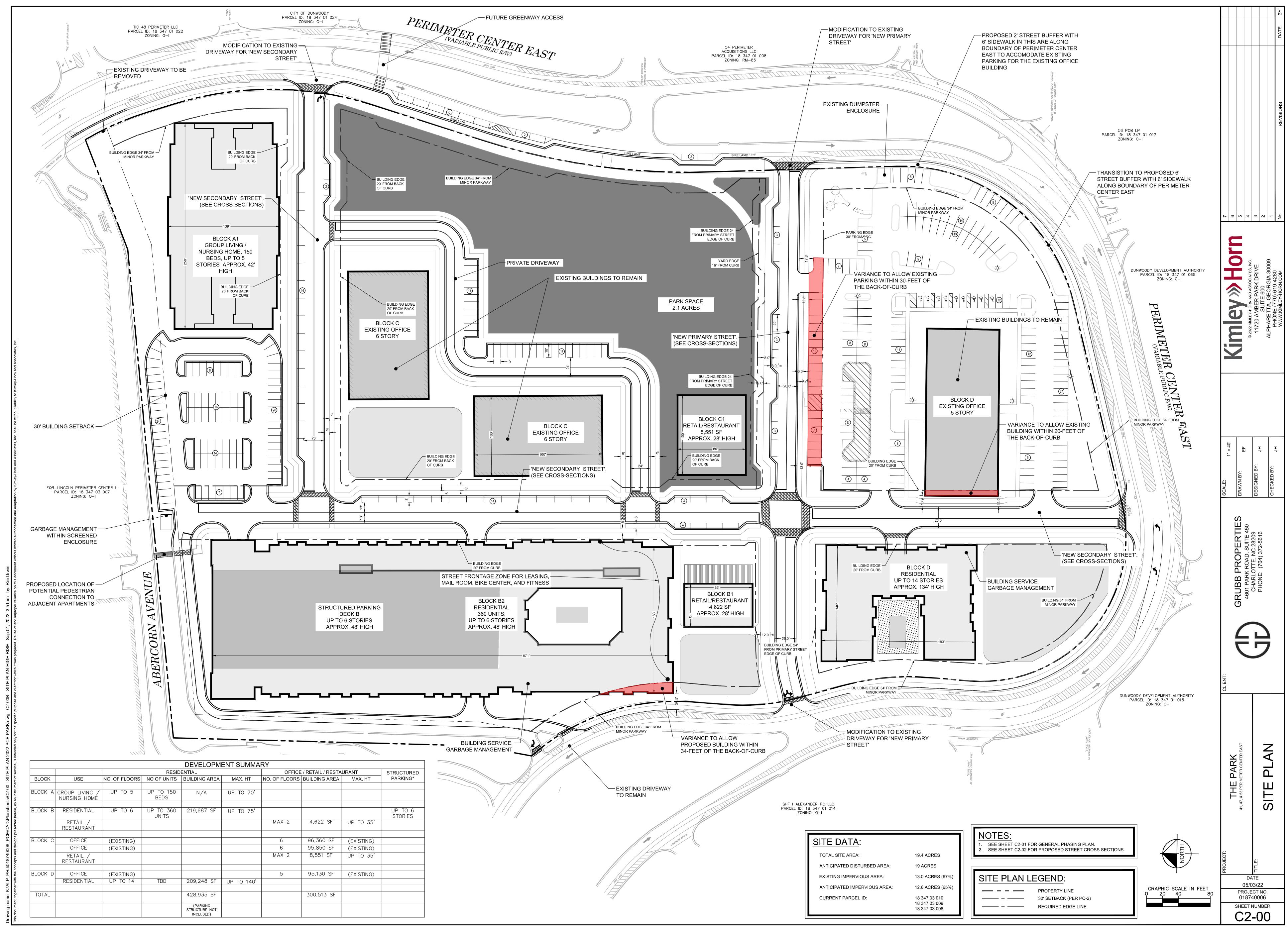
Formatted: Highlight

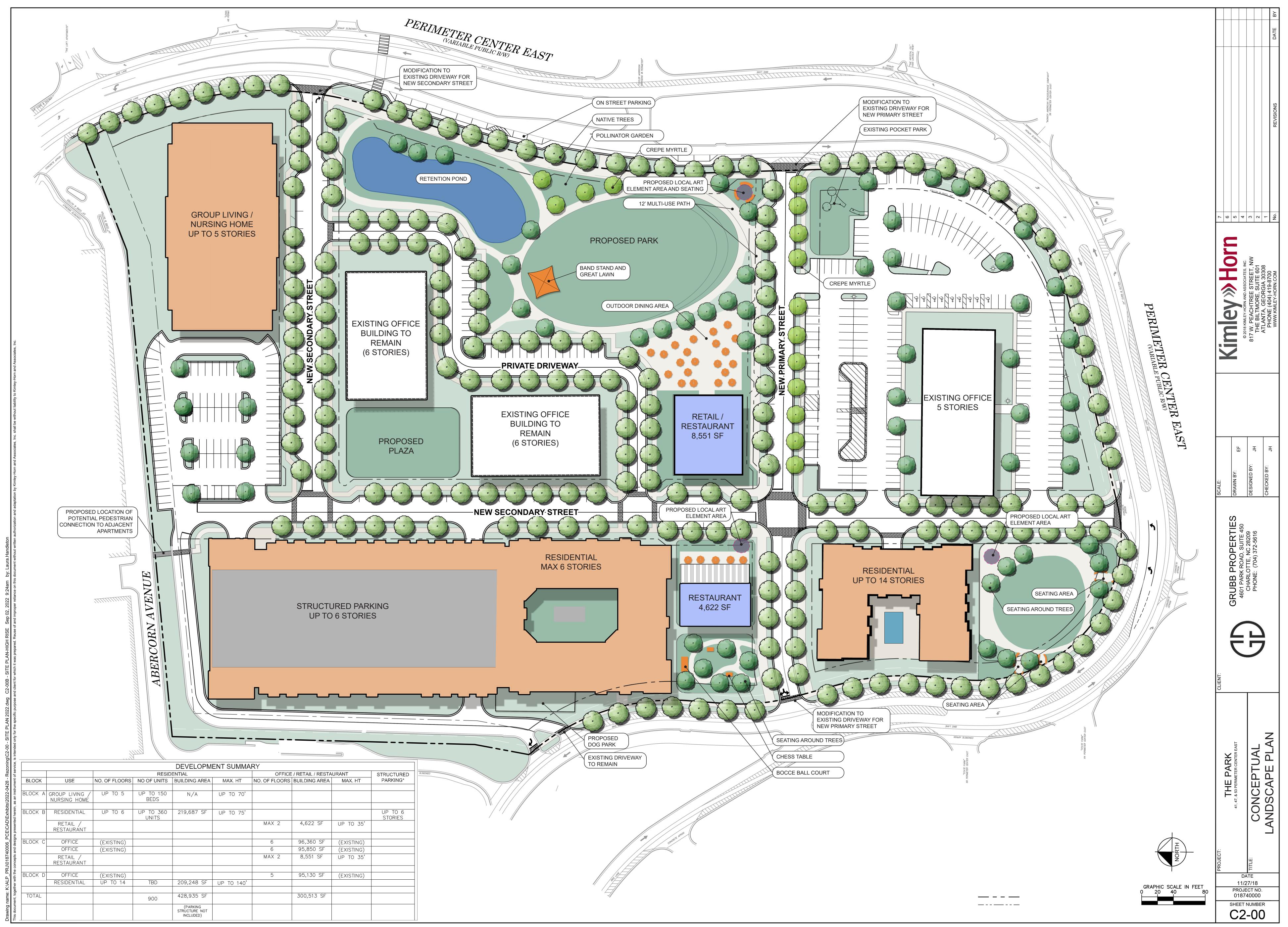
 $\textbf{Formatted:} \ zzmpTrailerItem$ 

Formatted: Default Paragraph Font













## MATERIAL PALETTE - PERIMETER CENTER MULTI-FAMILY



FIBER CEMENT PANELS -BOARD AND BATTEN



FIBER CEMENT - LAP SIDING



FIBER CEMENT PANELS -ALUMINUM CHANNEL REVEALS



FIBER CEMENT - WOOD LOOK


BRICK



ARCHITECTURAL BLOCK



METAL PANEL





#### **Madalyn Smith**

From: Kirk, David C. <david.kirk@troutman.com>
Sent: Monday, October 31, 2022 3:51 PM
To: Paul Leonhardt; Madalyn Smith
Cc: Lee, Jenna; 'Paul O'Shaughnessy'

**Subject:** PCE / Unit Count Update

**Importance:** High

Caution: External Message

Good afternoon, Paul – I understand from Jenna you called earlier to let us know that if we desire to leave the total residential unit count at 900 units, we'll need to conduct an updated traffic study since that would technically result in an increase in overall density. Alternatively, you said we can propose a proportionate reduction in the total residential unit count - a reduction of 225 residential units. After consulting with the client, let's go with that proportionate reduction to a <u>proposed total of 675 residential units</u>.

Thanks so much.

All the best,

David

David C. Kirk
Partner
troutman pepper

Direct: 404.885.3415 | Internal: 11-3415

david.kirk@troutman.com

This e-mail (and any attachments) from a law firm may contain legally privileged and confidential information solely for the intended recipient. If you received this message in error, please notify the sender and delete it. Any unauthorized reading, distribution, copying, or other use of this e-mail (and attachments) is strictly prohibited. We have taken precautions to minimize the risk of transmitting computer viruses, but you should scan attachments for viruses and other malicious threats; we are not liable for any loss or damage caused by viruses.

Troutman Pepper Hamilton Sanders LLP 600 Peachtree Street NE, Suite 3000 Atlanta, GA 30308-2216

troutman.com



Jenna E. Lee Jenna.Lee@troutman.com

October 28, 2022

#### **VIA ELECTRONIC DELIVERY**

Ms. Madalyn Smith, Senior Planner City of Dunwoody 4800 Ashford Dunwoody Road Dunwoody, Georgia 30338

Re: Special Land Use Permit Applications for 41, 47, and 53 Perimeter Center East (Park at Perimeter Center East) (the "Subject Property") – REVISED LETTER OF INTENT

Dear Ms. Smith:

This letter supplements and replaces the original Special Land Use Permit letter of intent submitted to the City of Dunwoody, dated June 7, 2022 and revised as of July 11, 2022, and is accompanied by a revised Conceptual Site Plan.

On behalf of the property owner PCE Atlanta Office, LLC (the "Owner") and Grubb Properties (the "Applicant"), this letter serves as a request to move forward only with the previously submitted Special Land Use Permit to allow for a proposed medical facility on the above-referenced Property.

As depicted on the attached revised Conceptual Site Plan, the Applicant desires to include a Group Living/Nursing Home facility and associated parking in the northwestern quadrant of the Property. The remainder of the proposed site development plan, as previously approved by the Dunwoody Mayor & Council in 2018, will not change. Accordingly, the Applicant desires to eliminate the additional Special Land Use Permit applications previously submitted in June 2022 seeking approval of additional multi-family residential buildings.

**Ms. Madalyn Smith, Senior Planner** October 28, 2022 Page 2



The following table illustrates the change in project elements as well as intensity:

<u>Use</u>	Approved Project	Proposed Project	<u>Change</u>
Office	700,000 sf in two existing 5 – 6 story buildings and one new building up to 20 stories high	700,000 sf in two existing 5 – 6 story buildings and one new building up to 20 stories high	No Change
Residential	900 units ("for sale") in four multi-story buildings	900 units ("for sale") in three multi-story buildings	Decrease the number of buildings by one
Medical/Nursing	0 beds	150 beds	Increase of 150 beds
Parking Spaces	2,393 spaces – surface parking and three structures	2,393 spaces – surface parking and one parking structure	No Change
Retail/Restaurant	A minimum of 12,500 square feet of retail or restaurant space and may convert up to 15,000 square feet	A minimum of 12,500 square feet of retail or restaurant space and may convert up to 15,000 square feet	No Change

Thank you for your consideration of this request. Please do not hesitate to contact me should you have any questions or need any additional information in support of this request.

Sincerely,

Jenna E. Lee

Troutman Sanders LLP 600 Peachtree Street NE, Suite 5200 Atlanta, GA 30308-2216

troutman.com



David C. Kirk david.kirk@troutman.com

September 4, 2018

#### **VIA HAND DELIVERY**

Mr. John Olson, AICP, Planning Manager Department of Community Development City of Dunwoody 41 Perimeter Center East, Suite 250 Dunwoody, Georgia 30346

Re: Special Land Use Permit Applications for 41, 47, & 53 Perimeter Center East ("The Park at Perimeter Center East")

Dear Mr. Olson:

On behalf of the property owner PCE Atlanta Office, LLC, a Delaware limited liability company (the "Owner") and Grubb Properties, Inc. (the "Applicant"), and in connection with an application to rezone the above-referenced property (the "Subject Property") from its current O-I (Office-Institutional) zoning classification to the PC-2 (Perimeter Center District, Subarea 2) zoning classification, I am pleased to provide for review by the City of Dunwoody the two attached Special Land Use Permit ("SLUP") applications. These SLUP applications are submitted because: (1) the project qualifies as a Development of Regional Impact ("DRI"), so a SLUP is required by Section 27-104(f)(2) of the Zoning Ordinance, and (2) in order to create the desired urban character for the project, a SLUP is required to adjust the "Build-to Zone" for a General Building from 10' - 30' as set forth in the Table contained in Section 27-105(b)(2)b. of the Zoning Ordinance to 0' - 30' to accommodate the desired design. The requested rezoning and related SLUPs will provide for the redevelopment of the Subject Property, which currently contains three low-rise office buildings and an extensive surface parking field with limited pedestrian amenities, into a vibrant mixed-use development providing an attractive, sustainable, functional and pedestrian-friendly environment; a mix of Class A office, owner-occupied residential, and active streetfront uses; along with adequate structured and on-street parking. and including significant associated green space, the centerpiece of which will be a new 2-acre park space.

Included with this letter are two completed Special Land Use Permit Applications (one each for the DRI and the Build-to Zone adjustment) bearing all necessary notarized signatures of the Owner and Applicant. Also attached to this letter is a check payable to the City of Dunwoody for the Special Land Use Permit application fee of \$500, and for the sign fee of \$270.



Attached to each application are the following supplemental materials required by the City of Dunwoody:

- A Conceptual Site Plan containing all information required by Section 27-87(c)(2) of the Zoning Ordinance, (Exhibit "A");
- A Conceptual Landscape Plan (Exhibit "B"); and
- A Neighbor Communications Summary Report (Exhibit "C").

As you know, the design documents presented during a zoning proceeding such as this are conceptual in nature. Further revisions and additional changes to some of these documents may occur as a result of review and comment by staff, members of the Planning Commission, citizens, and elected officials during the continued public review process, as well as from ongoing coordination with other agencies having review authority over various aspects of the redevelopment project. It is also possible changes may occur due to further design refinements by the Applicant and its design team. Should such changes occur we will provide additional supplemental information and documentation as needed.

#### **Description of the Proposed Project**

The proposed project (the "Project") consists of the redevelopment of a 19.4-acre tract that currently contains three multi-story office towers and associated surface parking into a unified and vibrant mixed-use development. Two of the existing buildings, comprising 191,852 square feet of office space, will remain. One existing 92,686 square foot office building eventually will be demolished. New development will consist of a new office building containing up to 500,000 square feet of Class A office space; 4 new residential buildings; along with associated active streetfront space, structured parking (including one parking structure incorporating townhome units along its street frontage), streetscape, landscape, green space, and bicycle/pedestrian improvements. In total, the project is proposed to include up to 900 residential units, all of which will be "for sale" units. As indicated on the Phasing Plan submitted in connection with the requested rezoning, the Project will be developed in phases. If approved by the Mayor and Council, it is anticipated construction will begin in 2020 and Project build-out will be achieved in approximately ten years, depending on the availability of financing for the residential units and other market conditions.

The Subject Property currently is zoned O-I (Office-Institutional), which places undesirable limitations on site design and development. In order to redevelop the Subject Property in the proposed unified manner and provide the flexibility for the Project to reflect the emerging vision of the Perimeter Center area as a pedestrian-friendly, mixed-use environment with connectivity to other destinations in the area, the Applicant has separately submitted a request to rezone the Subject Property to the PC-2 (Perimeter Center District, Subarea 2) zoning classification in addition to its request for the Special Land Use Permits described herein.



#### **Description of Requested Special Land Use Permits**

Because the proposed project is of sufficient scale to warrant a Development of Regional Impact ("DRI") review, the Applicant is required to submit a Special Land Use Permit ("SLUP") application for the DRI, as required by Section 27-104(f)(2) of the Zoning Ordinance. Additionally, in order to create the desired urban character for the project, a SLUP application is included to adjust the "Build-to Zone" for a General Building from 10' - 30' as set forth in the Table contained in Section 27-105(b)(2)b. of the Zoning Ordinance to 0' - 30' to accommodate the desired design.

#### Special Land Use Permit Review and Approval Criteria

As set forth in Section 27-359 of the Zoning Ordinance, proposed Special Land Use Permits are evaluated in light of the following review and approval criteria.

#### a. Whether the proposed use is consistent with the policies of the comprehensive plan.

The proposed Project conforms to the vision, goals, and policies of City of Dunwoody's 2015 – 2035 Comprehensive Plan (the "Plan") and, in particular, a number of the Plan's overarching goals and the portions of the Plan addressing the Perimeter Center Character Area.

The proposed Project supports the vision of the Plan to help make Dunwoody a "dynamic, innovative community, where individuals, families, and businesses can thrive through all stages of life and career" through the creation of a mixed-use, pedestrian-friendly development containing first-class office, residential, and active streetfront space in an attractive, sustainable, walkable environment with easy access to other transportation modes. These elements of the Project support the Plan's overarching goals to "nurture Dunwoody as a place to locate and grow business" to "increase connectivity and enhance transportation options for all forms of travel" and to "maintain a commitment to sustainable practices." The current extensive field of surface parking on the Subject Property will be eliminated as part of the redevelopment, thus satisfying another stated goal of the Plan, to "transform target redevelopment areas," such as the Perimeter Center area. The residential component, the Project's green space, and other Project amenities will support the Plan's goal of "making aging in place a more achievable reality."

The design of the proposed Project will foster bicycle and pedestrian movements both internally and from the Subject Property to nearby transit, retail, restaurant, and housing opportunities, while providing easily accessible and safe off-street parking for automobile commuters and visitors. As shown in the project renderings submitted with the rezoning application, and as required by the Perimeter Center Overlay District's regulations, the proposed Project also will support the Plan's call for high-quality design and materials. The Plan's vision for the addition of public gathering spaces and pocket parks will be satisfied through the



creation of a mix of landscaped and hardscaped plazas, parkways, and outdoor spaces within the Project that will provide pedestrian linkages to existing and proposed civic and green space in the surrounding area. The centerpiece of the Project, a 2-acre park space, will offer much-needed green space to occupants of the Project, visitors, and the public at large, thus supporting the goal of the Plan to "expand the City's parks and greenspace."

In addition to its conformity with the Plan's policy and intent, the proposed Project also satisfies several of the goals and objectives of the Perimeter Center Livable Centers Initiative Study (the "LCI Study") and updates performed by the City in cooperation with the DeKalb Perimeter Community Improvement District ("DPCID"). The proposed Project will provide internal pedestrian connectivity between the office, residential, and park components of the development. In addition, pedestrian improvements will enhance pedestrian and green space connectivity external to the Project to other nearby developments, the MARTA bus and rail system, and the emerging network of parks in the area, including the City's future "Perimeter Center East Park" located just to the east of the Project. Replacement of the extensive surface parking lot on the Subject Property with a vibrant, integrated, mixed-use development will stand as a model for retrofitting sites developed using outdated suburban models that favored singleoccupant vehicle traffic and ignored the potential benefits of a vibrant pedestrian environment. The proposed Project will provide a sense of place for both workers and visitors to the development through plazas, walkways, green space, and an active pedestrian environment. Overall, the proposed Project intends to transform the Subject Property from an under-utilized suburban office model to a vibrant urban environment that takes advantage of and enhances both internal and external connections to transit, housing, and other nearby developments.

## b. Whether the proposed use complies with the requirements of the City of Dunwoody's Zoning Ordinance.

The proposed use of the Subject Property as a high-quality mixed-use development is consistent with the intent and requirements of the newly-adopted PC-2 zoning district which are intended to foster "employment uses, residential buildings, and limited shopfront retail and services." As noted on the development summary table on the Conceptual Site Plan (Exhibit "A"), the proposed development generally conforms to the use mix, height requirements, street and block configuration, site coverage, and open space requirements of the PC-2 District. To the extent the proposed height for the proposed new office building in the Project exceeds the maximum permitted height by right, the Applicant has respectfully requested additional height be granted to that specific building through a zoning condition.

# c. Whether the proposed site provides adequate land area for the proposed use, including provision of all required open space, off-street parking and other applicable requirements of the subject zoning district.

The 19.4-acre Subject Property is currently underutilized and devotes far too much space to paved surface parking. The reconfigured site will utilize structured parking to meet off-



street parking needs, will provide for a significant increase in green space - including the creation of a 2-acre park - through the conversion of surface parking, and provide a mix of residential, office, and active streetfront uses, all of which can easily be accommodated on the Subject Property.

#### d. Whether the proposed use is compatible with adjacent properties and land uses.

The proposed use of the Property is not only suitable considering the use and development of adjacent and nearby properties but is compatible with and supportive of the use and development of such properties. Adjacent and nearby properties currently are developed or under development to include primarily a mix of office buildings, multi-family residential buildings, and town homes. The proposed use of the Subject Property as a high-quality mixed-use development will provide job opportunities for those living in nearby residential developments, recreational opportunities for nearby residents and workers alike, and enhanced pedestrian and bicycle connectivity within the Project itself and to nearby developments and nearby transit.

## e. Whether the proposed use will create adverse impacts upon any adjoining land use by reason of noise, smoke, odor, dust or vibration generated by the proposed development.

The proposed use will not create any such adverse impacts upon any adjoining land uses as the proposed uses in the Project will not generate excessive noise, smoke, odor, dust or vibration. Furthermore, adjacent and nearby properties currently are developed to include a similar, and thus compatible, mix of office buildings and multi-family residential buildings.

## f. Whether the proposed use will create adverse impacts upon any adjoining land use by reason of the hours of operation of the proposed use.

The proposed use will not create any such adverse impacts upon any adjoining land uses as adjacent and nearby properties currently are developed to include a similar mix of office buildings and multi-family residential buildings, with similar hours of operation.

## g. Whether the proposed use will create adverse impacts upon any adjoining land use by reason of the manner of operation of the proposed use.

The proposed use will not create any such adverse impacts upon any adjoining land uses as adjacent and nearby properties currently are developed to include a similar mix of office buildings and multi-family residential buildings, which have similar operational characteristics to the proposed use of the Property.

h. Whether the proposed use will create adverse impacts upon any adjoining land use by reason of the character of the vehicles or volume of traffic generated by the proposed use.



The proposed use is not anticipated to create any such adverse impacts upon any adjoining land uses as adjacent and nearby properties. The Development of Regional Impact ("DRI") Analysis and Review previously prepared for this project fully describes and evaluates the traffic impacts of the proposed development and recommends steps and strategies for minimizing any impact on the surrounding road network. The Applicant respectfully submits that the Project's mix of uses will create a live-work environment where car travel may not be necessary for residents who also work on site or nearby. Likewise, the inclusion of convenient pedestrian and bicycle facilities will promote the use of alternative transportation modes and help to minimize vehicular trips.

## i. Whether the size, scale and massing of proposed buildings are appropriate in relation to the size, scale and massing of adjacent and nearby lots and buildings.

The size, scale and massing of the buildings in the proposed Project are appropriate in relation to the size, scale, and massing of adjacent and nearby properties. Adjacent and nearby properties currently are developed or under development to include primarily a mix of office buildings, multi-family residential buildings, and town homes. The massing and height of the buildings on the Project site generally are similar to those of adjacent properties, with the new buildings on the site proposed to be located away from the single-family residentially zoned areas located at least 700 feet from the nearest property line, and closer to the more intense core of the Perimeter Center area. With regard to the townhome development underway across Perimeter Center East from the Property, the Project's central 2-acre green space lies directly across from such townhomes, offering an attractive green space.

## j. Whether the proposed plan will adversely affect historic buildings, sites, districts, or archeological resources.

There are no known historic buildings, sites, districts or archeological resources on or adjacent to the Subject Property. Accordingly, the proposed Project will have no adverse effect on any such historic or archeological resources.

## k. Whether public services, public facilities and utilities – including motorized and non-motorized transportation facilities – are adequate to serve the proposed use.

Public services, public facilities, and utilities – including motorized and non-motorized transportation facilities - are adequate to serve the proposed use. In fact, as part of the proposed Project, non-motorized public facilities will be substantially enhanced through the provision of new multi-use paths and bike lanes on Project drives. In addition, the Project is proposed to create badly-needed green space through the creation of a 2-acre park space as the centerpiece of the development. As part of the zoning review process for a virtually identical project previously proposed by the Applicant in 2017, the impact of the proposed development on surrounding transportation facilities was evaluated under the Development of Regional Impact Review process. As demonstrated through documentation submitted with the rezoning application, the Atlanta Regional Commission has confirmed the initial DRI Review (DRI #2691)



and conclusions remain valid. In addition, a supplemental traffic analysis memorandum submitted with the rezoning application concludes the currently proposed densities will reduce project trips by approximately 15% compared to the previous proposal. Enhancements to the pedestrian and bicycle network provided in connection with the Project will allow workers and visitors alike to walk and use non-motorized transportation to and from nearby residential and commercial developments. Utilities such as water, sewer, natural gas, electricity and telecommunications are readily available in the area and should have sufficient capacity to serve the proposed development.

I. Whether adequate means of ingress and egress are proposed, with particular reference to non-motorized and motorized traffic safety and convenience, traffic flow and control and emergency vehicle access.

Careful site design has assured that adequate means of ingress and egress will be provided for non-motorized vehicles, motorized vehicles, pedestrians, and emergency vehicles. In fact, the adjustment in the Build-to Zone aligns more closely with the requirements for emergency fire equipment access than the existing Build-to Zone. As noted above, as part of the proposed Project, enhancements to the pedestrian and bicycle network provided in connection with the Project, such as new bikes lanes and a multi-use path, will allow workers and visitors alike to walk and use non-motorized transportation within the development as well as to and from nearby residential and commercial developments. In addition, pedestrian facilities along Perimeter Center East will be provided where none exist today. New private streets within the Project will enhance the street network in a manner consistent with the locations and street types set forth in the Perimeter Center Overlay. Finally, the project engineer has worked closely with the appropriate authorities to ensure the site is designed to provide adequate emergency vehicle access throughout the Project.

#### m. Whether adequate provision has been made for refuse and service areas.

Adequate provisions have been made for refuse and service areas serving each of the buildings on the site. As shown on the Site Plan, the proposed new buildings will have refuse and service areas incorporated into the parking decks serving such buildings. The existing buildings that are proposed to remain will continue to be served generally in the manner they are currently served with functional enhancements and improvements made as the Project is constructed. Within the pedestrian realm, adequate refuse containers will be provided with any refuse collected on a regular basis.

## n. Whether the proposed building as a result of its proposed height will create a negative shadow effect on any adjoining lot or building.

The proposed buildings should not create any negative shadow effects on any adjoining lots or buildings. The proposed residential buildings within the Project are not proposed to exceed the permitted height of the PC-2 district. The only building proposed to exceed the current maximum height, thus giving rise to the Applicant's request for a condition of zoning



allowing this slight height increase, is the proposed new office building located on the southern portion of the project near similarly-scaled buildings on nearby parcels located across Perimeter Center East. This building is proposed to not exceed 20 stories in height. This careful site design is intended to eliminate shadow effects on the single-family residential neighborhoods located well to the east of the Subject Property. In addition, the townhome development currently under construction across Perimeter Center East directly to the east of the Subject Property will benefit from the proximity to the new 2-acre park space within the Project, which will eliminate any shadow effect on these residences.

#### Conclusion

As demonstrated above, the Applicant respectfully submits the proposed Special Land Use Permits requested in connection with this Project fully meet the review and approval criteria established by the City. Accordingly, on behalf of the Applicant, I respectfully request the approval of the accompanying DRI Special Land Use Permit and the General Building Build-to Zone Special Land Use Permit. I appreciate your thoughtful consideration of this request, I would be happy to answer any questions you may have, and I look forward to our continued work together on this exciting and important redevelopment project.

Yours very truly,

David C. Kirk

/dck Attachments





## **Community Development**

4800 Ashford Dunwoody Road | Dunwoody, GA 30338 Phone: (678) 382-6800 | Fax: (770) 396-4828

* Applicant Information:
Company Name: Grubb Properties, Inc.
Contact Name: David C. Kirk (Attorney for Applicant)
Address: Troutman Sanders LLP, 600 Peachtree Street, Suite 3000, Atlanta, GA 30308
Phone: 404-885-3415 Fax: 404-962-6794 Email: david.kirk@troutman.com
Pre-application conference date (required):
<b>★ Owner Information:</b> □ Check here if same as applicant
Owner's Name: PCE Atlanta Office, LLC
Owner's Address:c/o Grubb Properties, 4601 Park Road, Suite 450, Charlotte, NC 28209
Phone: 704-372-5616 Fax: N/A Email: poshaughnessy@grubbproperties.com
* Property Information:
Property Address: 41, 47, 53 Perimeter Center East Parcel ID: 18 347 03 009 18 347 03 009
Zoning Classification: O-l (Rezoning Application submitted to change to PC-2)
Requested Use of the Property: Mixed-Use Development (office, residential, active street-level uses, structured
parking, and park / greenspace)  Applicant Affidavit:
I hereby certify that to the best of my knowledge, this special land use application form is correct and complete. If additional materials are determined to be necessary, I understand that I am responsible for filing additional materials as specified by the City of Dunwoody Zoning Ordinance. I certify that I, the applicant (if different), am authorized to act on the owner's behalf, pursuant to this application and associated actions.  Applicant's Name: David C. Kirk, as Attorney for Grubb Properties, Inc. and PCE Atlanta Office, LLC
Applicant's Signature: Date: 831 2018
* Notary:
Sworn to and subscribed before me this 31 St  Notary Public: Day of Ougust, 2018  Signature: H MAR  My Commission Expires: 3 3 2080
* Owner Affidavit:
I hereby certify that to the best of my knowledge, this special land use application form is correst and complete. If additional materials are determined to be necessary, I understand that I am responsible for additional materials as specified by the City of Dunwoody Zoning Ordinance. I certify that the applicant(s) (if different) are authorized to the control of
Property Owner's Name: Dan Schumacher - EVP, Grubb Management Inc. an behalf of PCE Atlanta Office LLC
Property Owner's Signature:
<b>★</b> Notary:
Sworn to and subscribed before me this 29 Day of August, 2018
Notary Public: Becky C. Alcione
Signature: Becky C. Alcione Notary Public Mecklenburg County
My Commission Expires: 2 12 22 North Carolina My Commission Expires 2/12/2022

# Additional Property Owner(s) Notarized Certification



## **Community Development**

Notarized Certification 4800 Ashford Dunwoody Road | Dunwoody, GA 30338 Phone: (678) 382-6800 | Fax: (770) 396-4828

I hereby certify that to the best of my knowledge, this special land use application form is correct and complete. If additional materials are determined to be necessary, I understand that I am responsible for filing additional materials as specified by the City of Dunwoody Zoning Ordinance. I certify that the applicant(s) (if different) are authorized to act on my behalf, pursuant to this application and associated actions.

Property Owner (If Applicable):	:	
Owner Name:	,	
Address:		
Phone:Fax:	Email:	
Sworn to and subscribed before me	this Day of	, 20
Notary Public:		
Property Owner (If Applicable):	:	
Owner Name:		
Address:		
	Email:	
	this Day of	
Notary Public:		
*		
Property Owner (If Applicable)	:	
Owner Name:		
Address:		
	Email:	
	this Day of	
Notary Public:		

# **Additional Applicant Notarized Certification**



## **Community Development**

4800 Ashford Dunwoody Road | Dunwoody, GA 30338 Phone: (678) 382-6800 | Fax: (770) 396-4828

I hereby certify that to the best of my knowledge, this application form is correct and complete. If additional materials are determined to be necessary, I understand that I am responsible for filing additional materials as specified by the City of Dunwoody Zoning Ordinance. I certify that I, the applicant (if different), am authorized to act on the owner's behalf, pursuant to this application and associated actions.

Applicant:					
Applicant Name:Signature:					
Address:					
Phone:Fa					
Sworn to and subscribed before m					
Notary Public:					
*					
*					
* Applicant:			X		2 -1-
Applicant Name:					1.
Signature:					
Address:				0 0	2.7
Phone:Fax:	-1	Email:	) T		50 44
Sworn to and subscribed before m					
Notary Public:					
		* -			
* Applicant:			- (n		
Applicant Name:				-	88.
Signature:				4 5 4	
Address:				<u>.</u> -1	
Phone:Fax:					
Sworn to and subscribed before m					
Notary Public:					

# Campaign Disclosure Ordinance



## **Community Development**

4800 Ashford Dunwoody Road | Dunwoody, GA 30338 Phone: (678) 382-6800 | Fax: (770) 396-4828

Campaign Disclosure Ordinance

Please read the law and complete the Campaign Disclosure Statement on the following page if you are requesting a Rezoning, Concurrent Variance, or Conditional Use.

GA Citation/Title
GA Code 36-67A-3, Disclosure of campaign contributions
\*38069 Code, 36-67A-3

CODE OF GEORGIA TITLE 36. LOCAL GOVERNMENT PROVISIONS APPLICABLE TO COUNTIES AND MUNICIPAL CORPORATIONS CHAPTER 67A. CONFLICT OF INTEREST IN ZONING ACTIONS (Current through 2000 General Assembly)

36-67A-3 Disclosure of campaign contributions.

- a) When any applicant for rezoning action has made, within two years immediately preceding the filing of that applicant's application for the rezoning action, campaign contributions aggregating \$250.00 or more to a local government official who will consider the application, it shall be the duty of the applicant to file a disclosure report with the governing authority of the respective local government showing:
  - 1) The name and official position of the local government official to whom the campaign contribution was made; and
  - 2) The dollar amount and description of each campaign contribution made by the applicant to the local government official during the two years immediately preceding the filing of the application for the rezoning action and the date of each such contribution.
- b) The disclosures required by subsection (a) of this Code section shall be filed within ten days after the application for the rezoning action is first filed.
- c) When any opponent of a rezoning action has made, within two years immediately preceding the filing of the rezoning action being opposed, campaign contributions aggregating \$250.00 or more to a local government official of the local government which will consider the application, it shall be the duty of the opponent to file a disclosure with the governing authority respective local government showing:
  - 1) The name and official position of the local government official to whom the campaign contribution was made; and
  - 2) The dollar amount and description of each campaign contribution made by the opponent to the local government official during the two years immediately preceding the filing of the application for the rezoning action and the date of each such contribution.
- d) The disclosure required by subsection ( c) of this Code section shall be filed at least five calendar days prior to the

first hearing by the local government of any of its agencies on the rezoning application.

(Code 1981, 36-67A-3, enacted by Ga. L. 1986, p. 1269, 1; Ga. L. 1991, p. 1365, 1; Ga. L. 1993, p. 91, 36.)

Official Code of Georgia Annotated Copyright 1982 – 2000 State of Georgia.

# Campaign Disclosure Statement

Applicant / Owner:

|Signature:



## **Community Development**

4800 Ashford Dunwoody Road | Dunwoody, GA 30338 Phone: (678) 382-6800 | Fax: (770) 396-4828

Have you, within the two years immediately preceding the filing of
this application, made campaign contributions aggregating \$250.00
or more to a member of the City of Dunwoody City Council or a
member of the City of Dunwoody Planning Commission?

☐ YES ☐ NO

Date:

Date Government Official Official Position Description	If the answer above is yes, please complete the following section:						
	е	Government Official	Official Position	Description	Amount		
		1					

Dan Schumacher - EVP, Grubb Management Inc. on behalf of PCE Atlanta Office LLC

# **Campaign Disclosure Statement**



## **Community Development**

4800 Ashford Dunwoody Road | Dunwoody, GA 30338 Phone: (678) 382-6800 | Fax: (770) 396-4828

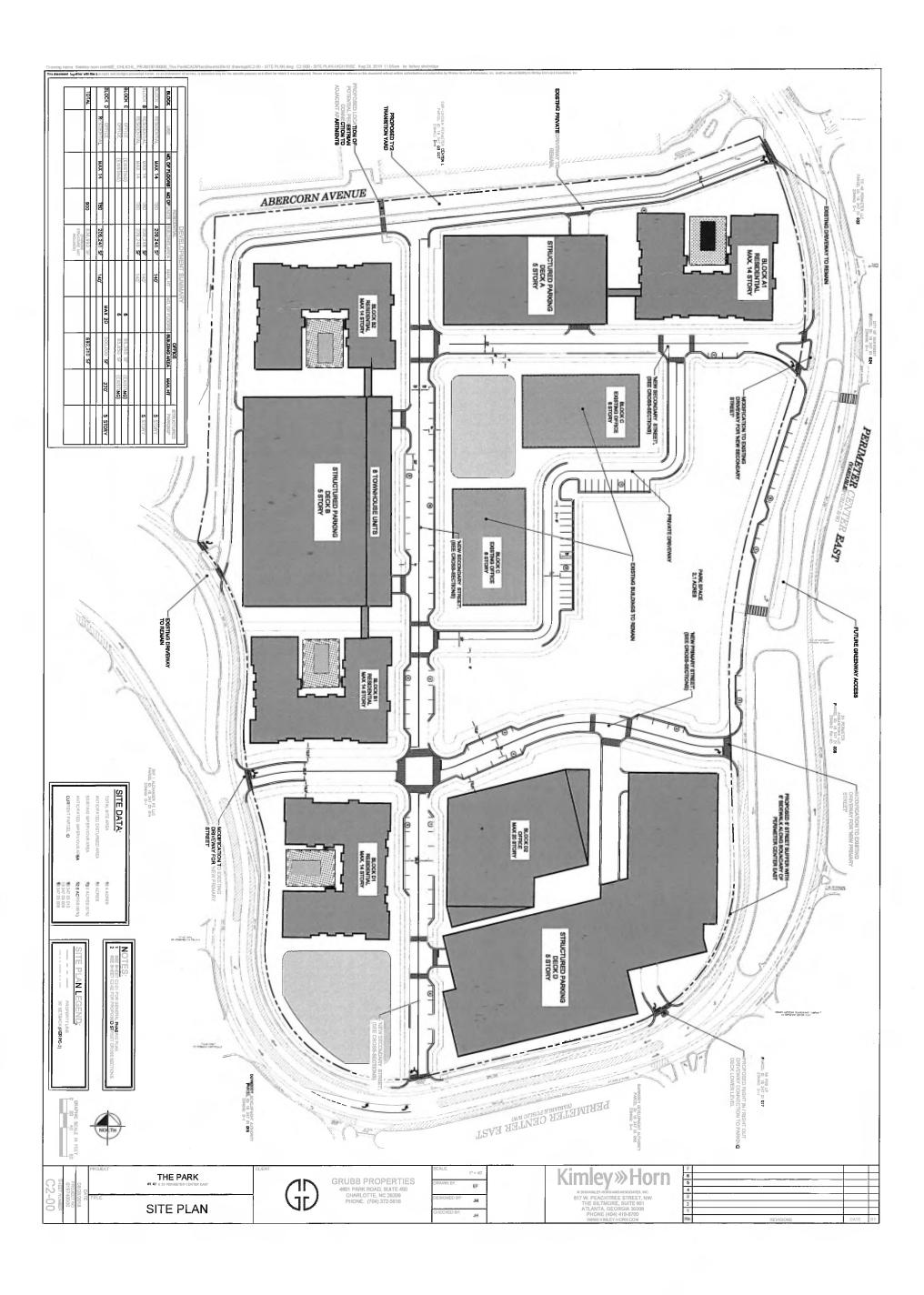
have you, within the two years immediately preceding the filing of		
this application, made campaign contributions aggregating \$250.00 or more to a member of the City of Dunwoody City Council or a		
or more to a member of the City of Dunwoody City Council or a		
member of the City of Dunwoody Planning Commission?		
	- +	•
* Applicant / Owner: David C. Kirk Attorney for Applicant	rang	
Signature: Date: 8	1311	2018
	+	<del></del>
Address: 600 Prachtnee Street NE, Suite 3000, Atlanta Ge	201951	× 30308

If the answer above is yes, please complete the following section:

Date	Government Official	Official Position	Description	Amount
:				

# Exhibit A

# Conceptual Site Plan



# Exhibit B

Conceptual Landscape Plan



# Exhibit C

# Neighbor Communications Summary Report

## Neighbor Communications Summary Report

This summary report is provided in accordance with the City of Dunwoody's requirement that an applicant for a Zoning Amendment or Special Land Use Permit ("SLUP") conducts and documents neighbor communications prior to the submittal of an application for rezoning/SLUP when the subject property of the Zoning Amendment/SLUP application is within 500 feet of property zoned for residential purposes. In the case of the current proposal, property located directly across Perimeter Center East from the Subject Property is within 500 feet and is zoned RM-85 (Multi-Dwelling Residential-85). This property currently is under development as a townhome community. Following is the information required by the City in connection with this neighbor communication effort.

## 1. Efforts to notify neighbors about the proposal.

As noted above, property located within 500 feet of the Subject Property is zoned for residential purposes. As such, the Applicant was required to hold an "Applicant-Initiated Meeting" to provide an opportunity for interested citizens to learn more about the proposal and offer comments and concerns to the Applicant. To accomplish this, the Applicant scheduled the meeting for Tuesday, July 31, 2018. The Applicant then identified all residentially-zoned property within 1,000 feet of the subject property and sent a Letter to the property owner of record for each such parcel inviting them to the meeting. Attachment "C - 1" lists such properties and owners while Attachment "C - 2" provides a copy of the Letter mailed to such individuals on July 11, 2018. As required, a copy of the letter was provided to the Dunwoody Planner. In addition, a Public Notice was placed in the Dunwoody *Crier* newspaper on July 18, 2018 inviting the public at large to the Applicant-Initiated Meeting. A copy of the Public Notice published in the *Crier* is attached as Attachment "C - 3" to this summary report.

## 2. How information about the proposal was shared with neighbors.

The primary way in which information about the proposal was shared was through the Applicant-Initiated meeting held on July 31, 2018 at the Applicant's offices on the subject property. At this meeting, documentation was made available for inspection, including the proposed site plan and landscape plan, as well as projections of conceptual project renderings. Team members were available to share detailed information about the project scope, project phasing, and to answer attendees' questions. While not part of the required neighbor communication process, in addition to the formal Applicant-Initiated Meeting, members of the development team attended a meeting of the Dunwoody Homeowner's Association on August 5, 2018, made a presentation about the proposal, and answered attendees' questions.

## 3. Who was involved in the discussions?

At the Applicant-Initiated Meeting held on July 31, 2018, Applicant representatives included two representatives of the Property Owner/Applicant, two civil engineers working on the project, two of the project's architects, and the project's land use attorney. The meeting was attended by numerous community members and neighbors, including representatives of the Dunwoody Homeowners' Association, an employee of the DeKalb School Board, a member of

the local press, and several interested neighbors and residents. A sign-in sheet indicating the names of those in attendance is attached as Attachment "C - 4" to this summary report.

## 4. Suggestions and concerns raised by neighbors.

Following a presentation by a representative of Grubb Properties at the Applicant-Initiated Meeting, questions were raised about the timing of project implementation, the absence of residential units along the frontage of the parking structure facing the new north-south secondary street ("Deck B"), the absence of physical links between the parking structures and the residential buildings, the scale and mass of the southernmost deck ("Deck D"), and the potential for activating roof areas, in particular, those of the parking decks.

# 5. What specific changes to the proposal were considered and/or made as a result of the communications?

- (a) The Applicant's representative explained that the elimination of the previously proposed rental residential component of the development will require the presale of approximately fifty percent (50%) of the units before a lender is likely to provide financing for that residential building. As such, the timing of project implementation is tied to factors not under the Applicant's control (i.e., market demand and financing institutions) and, unfortunately, no reasonable security can be offered as to a start date as it is not under the Applicant's control. Applicant stated that its goal is to build out the residential component of the Project as expeditiously as possible under existing market conditions.
- (b) Regarding the concerns concerning the proposed elimination of residential units along the frontage of Deck B, the proposal has been modified to add up to eight (8) residential units (townhomes) along this frontage, to be built concurrently with the parking structure. The total number of units requested will remain at 900 units.
- (c) Regarding the concerns expressed about the physical links between the parking structures and the residential buildings they serve, the project's design team has added such connections to accommodate residents.
- (d) Regarding the concerns expressed regarding scale of Deck D, it was explained that the footprint shown is the maximum footprint based on a full buildout of 500,000 square feet of office. Should the envisioned anchor tenant require less square footage, the deck would shrink accordingly. Note that the illustration provided at the meeting was conceptual in nature and indicated the absolute maximum size of the deck whereas, in reality, it should ultimately have a smaller footprint. Much of the final scale and design of the deck will be dependent on the design preferences and parking needs of the future office building tenant, and there are options for reducing this footprint once the needs of the tenant are identified.
- (e) Regarding the activation of roofs, the applicant explained at the meeting that green roofs would not be an option for the residential buildings due to various concerns, including water infiltration. The revised rendering shows the potential for covered parking using solar panels on the parking deck in response to the concern raised.

# Attachment C – 1

Balasubramanian Madivanan Chitralekha Madivanan 4487 Village Springs Run Dunwoody, GA 30338 William S. Bulpitt Judith H. Martin 4491 Village Springs Run Dunwoody, GA 30338

Igor Lapayeva Marina Lapayeva 4495 Village Springs Run Dunwoody, GA 30338 Michael Rosen 4017 Townsend Lane Dunwoody, GA 30346

Ajay Rachmalla Swapna Pothedar 4009 Townsend Lane Dunwoody, GA 30346

Shengchun Liu 4013 Townsend Lane Dunwoody, GA 30346

Malcolm Farokh Elavia Manissha Malcolm Elavia 4467 Village Springs Run Dunwoody, GA 30338 Dineshkumar Patel 4481 Village Springs Run Dunwoody, GA 30338

James H. Cowart PO Box 88243 Atlanta, GA 30356

Robert Ledford Lona Ledford 4373 Old Georgetown Trail Dunwoody, GA 30338 Emerald Capital Investments 4060 Peachtree Road NE Atlanta, GA 30319 Dickie L Slack Ladonna Cherie Porter 4516 Timberlake LN Kingsport, TN 37664

Jonathan Waldman Ashley Waldman 4404 Old Georgetown Trail Dunwoody, GA 30338 David R. Jones Jamie Jones 4412 Old Georgetown Trail Dunwoody, GA 30338

Jose A. Lopez-Zeno Nora V. Sandoval 4420 Old Georgetown Trail Atlanta, GA 30338 Katie E. Gangell 4361 Old Georgetown Trail Dunwoody, GA 30338

Aaron Baird Samantha Nowak 4351 Old Georgetown Trail Dunwoody, GA 30338 Shelley Noble 4341 Old Georgetown Trail Dunwoody, GA 30338 Melissa A. Stavropoulos 1463 Old Spring House Lane Dunwoody, GA 30338 Kenneth R. Odom, Jr. Christine S. Odom 1475 Old Spring House Lane Dunwoody, GA 30338

Beverly Mack 1470 Old Spring House Lane Dunwoody, GA 30338 Regina Hauck Hennessy 4362 Congress Court Dunwoody, GA 30338

Judy Rivera Velazquez Roman Modesto 4370 Congress Court Dunwoody, GA 30338

Seth Morris Lindsay Morris 1506 Congress Circle Dunwoody, GA 30338

Shirley M. Thompson 1494 Congress Circle Dunwoody, GA 30338 54 Perimeter Acquisitions LLC 1100 Peachtree Street NE Atlanta, GA 30309

# Attachment C – 2

Wednesday, July 11, 2018

### VIA FIRST CLASS U.S. MAIL

Invitation to Community Meeting – Applications for Rezoning and Special Land Use Permits: 41, 47, and 53 Perimeter Center East

Dear Property Owner,

Grubb Properties, the owner of the property referenced above, is preparing an application seeking to rezone the property, which currently contains only office uses and surface parking lots, to allow for its redevelopment as a mixed-use project including office, active street-level uses, and residential uses, along with structured parking and substantial greenspace. The property is currently zoned O-I (Office – Institutional) and the requested zoning will be PC-2 (Perimeter Center, Subarea 2). In addition, we will be requesting approval of two Special Land Use Permits related to the project.

As part of the process, we are holding a community meeting to help inform you about the proposed project, inform ourselves about your interests and concerns regarding the project, provide an opportunity for you to ask questions, and create a forum through which we can begin efforts to resolve any concerns. You have received this invitation because DeKalb County's tax records show you as the owner of residentially-zoned property within 1,000 feet of the property.

The details of the meeting are as follows:

Date:

Tuesday, July 31, 2018

Time:

6:00 p.m. - 7:00 p.m.

Location:

**Grubb Properties Atlanta Office** 

47 Perimeter Center East, Suite 530

Dunwoody, Georgia 30346

Thank you for your time and consideration. I look forward to seeing you on July 31.

Sincerely,

Paul O'Shaughnessy

Senior Associate - Development

Charlotte | Cary | Lexington

4601 Park Road, Suite 450, Charlotte, NC 28209 | 704.372.5616 phone | 704.372.9882 fax | grubbproperties.com

# Attachment C – 3

# Mark your calendars

Ernst's monthly town hall for July will focus on the city of Brookhaven's Zoning Ordinance Rewrite.

The town hall takes place Thursday, July 19, from 6-8 p.m. at Briarwood Recreation Center, 2235 Briarwood Way. The event serves as the fourth public meeting for the Zoning Ordinance Rewrite draft.

The meeting will begin with remarks from Mayor Ernst, and then

Brookhaven Mayor John a presentation by the project managers. The public will have a chance to give input and ask questions about the process.

> The purpose of the Zoning Ordinance Rewrite is to provide regulations to implement the land use policies identified in the City's Comprehensive Plan, Character Area Study and other planning and policy documents. The document is the result of months-long work by a steering committee that was comprised

of community residents and husiness owners appointed by the mayor and city council.

Two meetings to present the draft were previously held in June. In addition to the July 19 evening meeting, an additional meeting will take place earlier that day from 9 to 11 a.m. at City Hall, 4362 Peachtree

The Zoning Ordinance Rewrite draft is now available through the city website and through the project website. Comments can be submitted online by creating an account and annotating the document directly through the consultant's Civic-Comment site.

Join the city of Dunwoody and ABC Easel, on Saturday, July 21, from 10 a.m. to 2 p.m. in creating a special keepsake with some help from your furry friends. Participants will design a beautiful Paw Print Keepsake on mat board using oil pastels, drawing pencils and design tools. Provided: Non-toxic paint, stencils, stamps, colored pencils, oil

pastels, a variety of design tools and mat board. Activities usually take 30 minutes to an hour, so registrants are welcome to come at their leisure during hours.

\$15 - Prior registration via City of Dunwoody Parks and Recreation.

For more information contact: abceasel@gmail.com or 678-478-3002. 4770 North Peachtree Road, Dunwoody, Georgia 30338.

football - youth leagues, basketball - youth leagues, dance - ballet, jazz, tap, and hip-hop, gymnastics - competition teams, boys' gymnastics, tumbling, and cheerleading classes, tennis - league play, private or group lessons, and clinics and aquatics - private and group lessons, as well as the Zaban Sharks vear-round swim team.

The Dunwoody Nature Center Summer Concert Series sponsored by the city of Dunwoody last concert will feature Honeyboy and Boots, a melodic strings to folk and blues band

The concert will be held July 21, from 7-9 p.m., with seating available on a first-come, first-served basis.

For adult concertgoers, the Dunwoody Nature Center will feature a rotating selection of craft beers chosen specifically for the evening's show. We will also have cold waters and other beverages available.

As always, the concerts are free to member families. Admission is \$5 for non-member adults, \$3 for nonmember students, and free for children 3 and under. Bring your family and friends and your picnic dinner for a night full of live music, local craft beers, and great times! To view the concert band line up please check the event page, 5343 Roberts Drive, Dunwoody, Georgia

The 2018 Recreational Summer Camp at Pernoshal Park will be held July 23-26, 9 a.m. to 12 p.m. The camp is for players aged 4-12 (players born 2006-2013) and is focused on developing basic ball skills and a love of the game. The players will be split by both age and skill level. Cost for the camp is \$100. For more information and register, please www.chiefsfc.org, 4575 North Shallowford Road, Dunwoody, Georgia 30338.

The Marcus Jewish Community Center of Atlanta (MJCCA) announces open registration for all Fall Youth Sports, including soccer, flag football, basketball, dance, gymnastics, tennis, and aquatics, for children from Pre-K to 8th grade. The MJCCA is located at 5342 Till Mill Road, Dunwoody.

register, atlantajcc.org/youthsports or call 678-812-4060. Fall Youth Sports Include: soccer - youth leagues, flag

A Novel Idea, a monthly literary evening featuring local and regional authors, will return Tuesday, Aug. 7 at Crema Espresso Gourmet with a night of love and romance

Six romance novelists will discuss their books and read excerpts at the free event from 6:30 to 8:30 p.m. This month's featured authors are KG Fletcher, Iris Ray, Sherrie Morgan, Anna Schachner, Ricki Schultz and Anne Armistead.

Door prizes are awarded throughout the night. Food, beverages, beer and wine are available for purchase.

Typically held on the first Tuesday of each month, the event features a different genre each month, with Scary Stories/Southern Gothic scheuled Sept. 4 and Nonfictio/Memoir on Oct. 2.

For more informatio, call Kathy Florence at 404-680-9604.

# **DWC Home Tour** sets October date

Save the date for the Dunwoody Woman's Club's 46th Annual Dunwoody Home Tour that will be held on Wednesday,

Oct. 3, from 9:30 a.m. - 3 p.m. Four outstanding private homes in Dunwoody and nearby Sandy Springs along with the beautiful and historic Donaldson-Bannister Farm will be on this year's home tour.

Tickets will be available beginning August 16 from any member of the Dunwoody Woman's Club and at the following Dunwoody merchants: Blooms of Dunwoody, Camelot Jewelers, Consigning Women, Donaldson-Bannister Farm. Lauderhills Fine Jewelry, LookinGood Hair Design, Pied-Jewelry, mont Bank, Southern Comfort Consignments, and Under the Pecan Tree.

Tickets are \$30 in advance and \$35 on the day of the tour. All profits of the Home Tour are used to implement the club's charitable initiatives.

# **Public Notice**

Grubb Properties will hold a Community Meeting regarding an application to rezone property located at 41, 47, and 53 Perimeter Center East in the City of Dunwoody from the current O-I (Office - Institutional) zoning district to the PC-2 (Perimeter Center, Subarea 2) zoning district for the purposes of redeveloping the property as a mixed-use project including office, streetlevel active uses, and residential uses, along with structured parking and substantial greenspace. Grubb Properties will also seek approval of two Special Land Use Permits related to the proposed redevelopment project. The meeting will be held from 6:00 - 7:00 p.m. on Tuesday, July 31, 2018, at 47 Perimeter Center East, Suite 530, Dunwoody, Georgia 30346,

**Local Matters** Matter Dunwoody's source for local news Delivering weekly local news and sports to 23,000 homes and businesses in the Dunwoody. Sandy Springs, Chamblee and Brookhaven areas Serving Dunwoody Since 1976 770-451-4147 www.thecrier.net

Because

# Attachment C – 4

# APPLICANT-INITIATED MEETING SIGN-IN SHEET TUESDAY, JULY 31, 2018

NAMF	ADDRESS/EMAIL
Actie 0's will van	3 Ravinia Kosullivan Oprefottice. Com
Sue Starton	Munusudy (rier
Robert Lodford	4373 CKU GEORGE/COUNTY
ROBELT WITTENSTEIN	1146 Borden COURT DUNUSOBY, GA 30338
Abreme Nonca	D#4

# APPLICANT-INITIATED MEETING SIGN-IN SHEET TUESDAY, JULY 31, 2018

ADDRESS/EMAIL 4483 Kellogg Circle Dunnardy, GA 30338 Sellet @ gmail.com	5901 PELCHREE DULINCED PA ATLANTA CIA 30328 PADA À, STEADO	downd-s-yoke @ dekalbschowlaga.org		
NAME Steve Ellet	Res Trexal	DAVED YOKE	*	

# GENERAL BUILDING BUILD-TO ZONE

# SPECIAL LAND USE PERMIT APPLICATION



## **Community Development**

Packet page:...

4800 Ashford Dunwoody Road | Dunwoody, GA 30338 Phone: (678) 382-6800 | Fax: (770) 396-4828

* Applicant Information:	8) 382-6800   Fax: (770) 396-4828
Company Name: Grubb Properties, Inc.	
Contact Name: David C. Kirk (Attorney for Applicant)	# D
Address: Troutman Sanders LLP, 600 Peachtree Street, Suite 3000, Atlanta	a, GA 30308
Phone: 404-885-3415 Fax: 404-962-6794 Em	ail: david.kirk@troutman.com
Pre-application conference date (required):July 31, 2018	
<b>* Owner Information:</b> ☐ Check here if same as applicant	
Owner's Name: PCE Atlanta Office, LLC	
Owner's Address:c/o Grubb Properties, 4601 Park Road, Suite 450, Charlo	otte, NC 28209
Phone:	poshaughnessy@grubbproperties.com
* Property Information:	18 347 03 010
Property Address: 41, 47, 53 Perimeter Center East	Parcel ID: 18 347 03 009
Zoning Classification: O-I (Rezoning Application submitted to change to PC	
Requested Use of the Property: Mixed-Use Development (office, resident	ial, active street-level uses, structured
parking, and park / greenspace)  Applicant Affidavit:	
I hereby certify that to the best of my knowledge, this special land use applicatio are determined to be necessary, I understand that I am responsible for filing additional control of the control of th	litional materials as specified by the City of Dunwoody
Applicant's Name: David C. Kirk, as Atterney for Grubb Properties, Inc. a	nd PCE Atlanta Office, LLC
Applicant's Signature:	Date: 8 31 7018
* Notary:	
Sworn to and subscribed before me this 3 St Day of Notary Public: Stail H. Warting  Signature: H. Warting	Lugust, 20 18
My Commission Expires: 3 37 8020	dimission et a
* Owner Affidavit:	
I hereby certify that to the best of my knowledge, this special land use application are determined to be necessary, I understand that I am responsible for filing Zoning Ordinance. I certify that the applicant(s) (if different) are authorized associated actions.	n for this correct me complete. If additional materials the particular application and the city of Dunwoody and Dunwoody a
Property Owner's Name: Dan Schumacher - EVP, Grubb Management Inc	on behalf of PCE Atlanta Office LLC
Property Owner's Signature:	Date: 8/29/18
* Notary:	
Sworn to and subscribed before me this 29 Day of 2	August , 2018
Notary Public: Becky C. Algione	U
Signature: Bedy C. Hion	My Commission Expires 2/12/2022
My Commission Expires: 2 12 22	Mecklenburg County  Mecklenburg County

# **Additional Applicant Notarized Certification**



## **Community Development**

4800 Ashford Dunwoody Road | Dunwoody, GA 30338 Phone: (678) 382-6800 | Fax: (770) 396-4828

I hereby certify that to the best of my knowledge, this application form is correct and complete. If additional materials are determined to be necessary, I understand that I am responsible for filing additional materials as specified by the City of Dunwoody Zoning Ordinance. I certify that I, the applicant (if different), am authorized to act on the owner's behalf, pursuant to this application and associated actions.

Applicant: Applicant Name:	
Signature:	
Address:	
Phone: Fax:	Email:
	Day of
Notary Public:	
1	
* Applicant:	
Applicant Name:	
	Date:
Address:	
Phone:Fax:	Email:
	, Day of, 20
Notary Public:	
<b>1</b>	
	·
Applicant Name:	
Signature:	
Address:	
	Email:
	Day of
Notary Public:	
*	

# Additional Property Owner(s) Notarized Certification



## **Community Development**

4800 Ashford Dunwoody Road | Dunwoody, GA 30338 Phone: (678) 382-6800 | Fax: (770) 396-4828

I hereby certify that to the best of my knowledge, this special land use application form is correct and complete. If additional materials are determined to be necessary, I understand that I am responsible for filing additional materials as specified by the City of Dunwoody Zoning Ordinance. I certify that the applicant(s) (if different) are authorized to act on my behalf, pursuant to this application and associated actions.

Owner Name:			
Signature:			
Address:			
Phone:Fax:	Email:		
Sworn to and subscribed before me this			
Notary Public:			
Property Owner (If Applicable):			
Owner Name:	· · · · · · · · · · · · · · · · · · ·		
Signature:	<u> </u>	Date:	
Address:			
Phone:Fax:	Email:		
Sworn to and subscribed before me this			
Notary Public:			
Property Owner (If Applicable):			
Owner Name:			
Signature:		Date:	<u> </u>
Address:			
Phone:Fax:	Email:		
Sworn to and subscribed before me this	Day of		, 20
Notary Public:			

# Campaign Disclosure Ordinance



## **Community Development**

4800 Ashford Dunwoody Road | Dunwoody, GA 30338 Phone: (678) 382-6800 | Fax: (770) 396-4828

Campaign Disclosure Ordinance

Please read the law and complete the Campaign Disclosure Statement on the following page if you are requesting a Rezoning, Concurrent Variance, or Conditional Use.

GA Citation/Title
GA Code 36-67A-3, Disclosure of campaign contributions
\*38069 Code, 36-67A-3

CODE OF GEORGIA TITLE 36. LOCAL GOVERNMENT PROVISIONS APPLICABLE TO COUNTIES AND MUNICIPAL CORPORATIONS CHAPTER 67A. CONFLICT OF INTEREST IN ZONING ACTIONS (Current through 2000 General Assembly)

36-67A-3 Disclosure of campaign contributions.

- a) When any applicant for rezoning action has made, within two years immediately preceding the filing of that applicant's application for the rezoning action, campaign contributions aggregating \$250.00 or more to a local government official who will consider the application, it shall be the duty of the applicant to file a disclosure report with the governing authority of the respective local government showing:
  - 1) The name and official position of the local government official to whom the campaign contribution was made; and
  - 2) The dollar amount and description of each campaign contribution made by the applicant to the local government official during the two years immediately preceding the filing of the application for the rezoning action and the date of each such contribution.
- b) The disclosures required by subsection (a) of this Code section shall be filed within ten days after the application for the rezoning action is first filed.
- c) When any opponent of a rezoning action has made, within two years immediately preceding the filing of the rezoning action being opposed, campaign contributions aggregating \$250.00 or more to a local government official of the local government which will consider the application, it shall be the duty of the opponent to file a disclosure with the governing authority respective local government showing:
  - 1) The name and official position of the local government official to whom the campaign contribution was made; and
  - 2) The dollar amount and description of each campaign contribution made by the opponent to the local government official during the two years immediately preceding the filing of the application for the rezoning action and the date of each such contribution.
- d) The disclosure required by subsection ( c) of this Code section shall be filed at least five calendar days prior to the

first hearing by the local government of any of its agencies on the rezoning application.

(Code 1981, 36-67A-3, enacted by Ga. L. 1986, p. 1269, 1; Ga. L. 1991, p. 1365, 1; Ga. L. 1993, p. 91, 36.)

Official Code of Georgia Annotated Copyright 1982 – 2000 State of Georgia.

# Campaign Disclosure Statement

Address: c/o Grubb Properties, 4601 Park Road, Suite 450, Charlotte, NC 28209



## **Community Development**

4800 Ashford Dunwoody Road | Dunwoody, GA 30338 Phone: (678) 382-6800 | Fax: (770) 396-4828

Have you, within the two	years immediately preceding the filing of		
this application, made car	npaign contributions aggregating \$250.00	□ YES EXNO	
	he City of Dunwoody City Council or a	LI YES LINO	
member of the City of Du	nwoody Planning Commission?		
* Applicant / Owner:	Dan Schumacher - EVP, Grubb Management Inc. or	n behalf of PCE Atlanta Office LLC	
	( ) (	alsalis	_

If the answer above is yes, please complete the following section:

Date	Government Official	Official Position	Description	Amount
			-	
		*	4	· ·
		*		
	* * *			

# **Campaign Disclosure Statement**



## **Community Development**

4800 Ashford Dunwoody Road | Dunwoody, GA 30338 Phone: (678) 382-6800 | Fax: (770) 396-4828

Have you, within the two years immediately preceding the filing of
this application, made campaign contributions aggregating \$250.00
or more to a member of the City of Dunwoody City Council or a
member of the City of Dunwoody Planning Commission?

O YES TONO

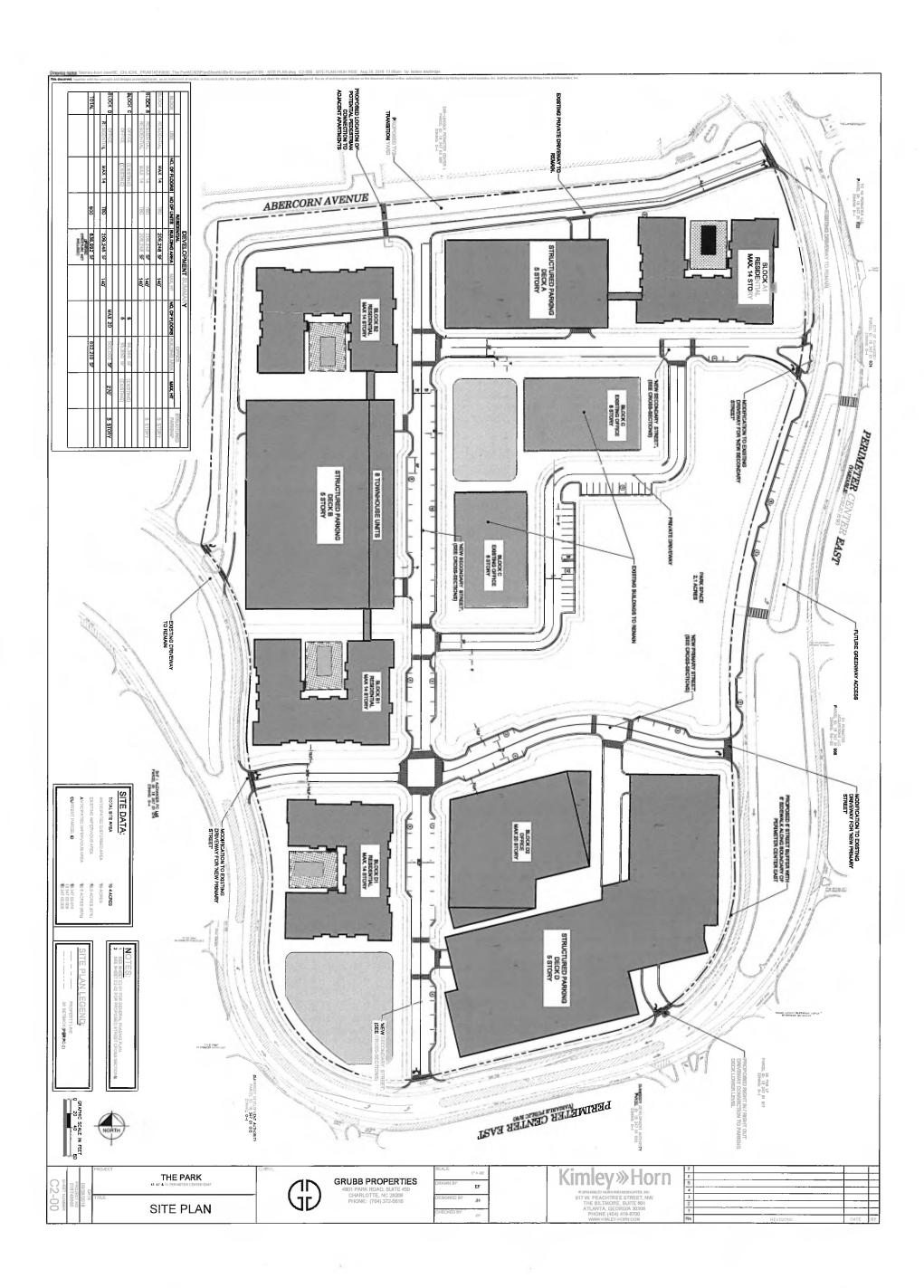
Applicant / O	wner: Da	id C. Kink	Attorney for	Applica	x .		,
Signature:	+ Jeans	C. King		Date:	8	31	2018
Address: 600	Penchtnee	Street, NE	, Suite 3000	Atlant	ه, <i>ز</i>	ن مح	rgia 30308

If the answer above is yes, please complete the following section:

Government Official	Official Position	Description	Amount
	_		,
			1 4
			-
	Government Official	Government Official Official Position	Government Official Official Position Description

# Exhibit A

# Conceptual Site Plan



# Exhibit B

# Conceptual Landscape Plan



# Exhibit C

# Neighbor Communications Summary Report

## Neighbor Communications Summary Report

This summary report is provided in accordance with the City of Dunwoody's requirement that an applicant for a Zoning Amendment or Special Land Use Permit ("SLUP") conducts and documents neighbor communications prior to the submittal of an application for rezoning/SLUP when the subject property of the Zoning Amendment/SLUP application is within 500 feet of property zoned for residential purposes. In the case of the current proposal, property located directly across Perimeter Center East from the Subject Property is within 500 feet and is zoned RM-85 (Multi-Dwelling Residential-85). This property currently is under development as a townhome community. Following is the information required by the City in connection with this neighbor communication effort.

## 1. Efforts to notify neighbors about the proposal.

As noted above, property located within 500 feet of the Subject Property is zoned for residential purposes. As such, the Applicant was required to hold an "Applicant-Initiated Meeting" to provide an opportunity for interested citizens to learn more about the proposal and offer comments and concerns to the Applicant. To accomplish this, the Applicant scheduled the meeting for Tuesday, July 31, 2018. The Applicant then identified all residentially-zoned property within 1,000 feet of the subject property and sent a Letter to the property owner of record for each such parcel inviting them to the meeting. Attachment "C - 1" lists such properties and owners while Attachment "C - 2" provides a copy of the Letter mailed to such individuals on July 11, 2018. As required, a copy of the letter was provided to the Dunwoody Planner. In addition, a Public Notice was placed in the Dunwoody *Crier* newspaper on July 18, 2018 inviting the public at large to the Applicant-Initiated Meeting. A copy of the Public Notice published in the *Crier* is attached as Attachment "C - 3" to this summary report.

## 2. How information about the proposal was shared with neighbors.

The primary way in which information about the proposal was shared was through the Applicant-Initiated meeting held on July 31, 2018 at the Applicant's offices on the subject property. At this meeting, documentation was made available for inspection, including the proposed site plan and landscape plan, as well as projections of conceptual project renderings. Team members were available to share detailed information about the project scope, project phasing, and to answer attendees' questions. While not part of the required neighbor communication process, in addition to the formal Applicant-Initiated Meeting, members of the development team attended a meeting of the Dunwoody Homeowner's Association on August 5, 2018, made a presentation about the proposal, and answered attendees' questions.

### 3. Who was involved in the discussions?

At the Applicant-Initiated Meeting held on July 31, 2018, Applicant representatives included two representatives of the Property Owner/Applicant, two civil engineers working on the project, two of the project's architects, and the project's land use attorney. The meeting was attended by numerous community members and neighbors, including representatives of the Dunwoody Homeowners' Association, an employee of the DeKalb School Board, a member of

the local press, and several interested neighbors and residents. A sign-in sheet indicating the names of those in attendance is attached as Attachment "C - 4" to this summary report.

#### 4. Suggestions and concerns raised by neighbors.

Following a presentation by a representative of Grubb Properties at the Applicant-Initiated Meeting, questions were raised about the timing of project implementation, the absence of residential units along the frontage of the parking structure facing the new north-south secondary street ("Deck B"), the absence of physical links between the parking structures and the residential buildings, the scale and mass of the southernmost deck ("Deck D"), and the potential for activating roof areas, in particular, those of the parking decks.

# 5. What specific changes to the proposal were considered and/or made as a result of the communications?

- (a) The Applicant's representative explained that the elimination of the previously proposed rental residential component of the development will require the presale of approximately fifty percent (50%) of the units before a lender is likely to provide financing for that residential building. As such, the timing of project implementation is tied to factors not under the Applicant's control (i.e., market demand and financing institutions) and, unfortunately, no reasonable security can be offered as to a start date as it is not under the Applicant's control. Applicant stated that its goal is to build out the residential component of the Project as expeditiously as possible under existing market conditions.
- (b) Regarding the concerns concerning the proposed elimination of residential units along the frontage of Deck B, the proposal has been modified to add up to eight (8) residential units (townhomes) along this frontage, to be built concurrently with the parking structure. The total number of units requested will remain at 900 units.
- (c) Regarding the concerns expressed about the physical links between the parking structures and the residential buildings they serve, the project's design team has added such connections to accommodate residents.
- (d) Regarding the concerns expressed regarding scale of Deck D, it was explained that the footprint shown is the maximum footprint based on a full buildout of 500,000 square feet of office. Should the envisioned anchor tenant require less square footage, the deck would shrink accordingly. Note that the illustration provided at the meeting was conceptual in nature and indicated the absolute maximum size of the deck whereas, in reality, it should ultimately have a smaller footprint. Much of the final scale and design of the deck will be dependent on the design preferences and parking needs of the future office building tenant, and there are options for reducing this footprint once the needs of the tenant are identified.
- (e) Regarding the activation of roofs, the applicant explained at the meeting that green roofs would not be an option for the residential buildings due to various concerns, including water infiltration. The revised rendering shows the potential for covered parking using solar panels on the parking deck in response to the concern raised.

#### Attachment C – 1

Balasubramanian Madivanan Chitralekha Madivanan 4487 Village Springs Run Dunwoody, GA 30338 William S. Bulpitt Judith H. Martin 4491 Village Springs Run Dunwoody, GA 30338

Igor Lapayeva Marina Lapayeva 4495 Village Springs Run Dunwoody, GA 30338 Michael Rosen 4017 Townsend Lane Dunwoody, GA 30346

Ajay Rachmalla Swapna Pothedar 4009 Townsend Lane Dunwoody, GA 30346

Shengchun Liu 4013 Townsend Lane Dunwoody, GA 30346

Malcolm Farokh Elavia Manissha Malcolm Elavia 4467 Village Springs Run Dunwoody, GA 30338 Dineshkumar Patel 4481 Village Springs Run Dunwoody, GA 30338

James H. Cowart PO Box 88243 Atlanta, GA 30356

Robert Ledford Lona Ledford 4373 Old Georgetown Trail Dunwoody, GA 30338 Emerald Capital Investments 4060 Peachtree Road NE Atlanta, GA 30319 Dickie L Slack Ladonna Cherie Porter 4516 Timberlake LN Kingsport, TN 37664

Jonathan Waldman Ashley Waldman 4404 Old Georgetown Trail Dunwoody, GA 30338 David R. Jones Jamie Jones 4412 Old Georgetown Trail Dunwoody, GA 30338

Jose A. Lopez-Zeno Nora V. Sandoval 4420 Old Georgetown Trail Atlanta, GA 30338

Katie E. Gangell 4361 Old Georgetown Trail Dunwoody, GA 30338

Aaron Baird Samantha Nowak 4351 Old Georgetown Trail Dunwoody, GA 30338 Shelley Noble 4341 Old Georgetown Trail Dunwoody, GA 30338 Melissa A. Stavropoulos 1463 Old Spring House Lane Dunwoody, GA 30338 Kenneth R. Odom, Jr. Christine S. Odom 1475 Old Spring House Lane Dunwoody, GA 30338

Beverly Mack 1470 Old Spring House Lane Dunwoody, GA 30338 Regina Hauck Hennessy 4362 Congress Court Dunwoody, GA 30338

Judy Rivera Velazquez Roman Modesto 4370 Congress Court Dunwoody, GA 30338 Seth Morris Lindsay Morris 1506 Congress Circle Dunwoody, GA 30338

Shirley M. Thompson 1494 Congress Circle Dunwoody, GA 30338 54 Perimeter Acquisitions LLC 1100 Peachtree Street NE Atlanta, GA 30309

### Attachment C – 2

Wednesday, July 11, 2018

#### VIA FIRST CLASS U.S. MAIL

Invitation to Community Meeting – Applications for Rezoning and Special Land Use Permits: 41, 47, and 53 Perimeter Center East

Dear Property Owner,

Grubb Properties, the owner of the property referenced above, is preparing an application seeking to rezone the property, which currently contains only office uses and surface parking lots, to allow for its redevelopment as a mixed-use project including office, active street-level uses, and residential uses, along with structured parking and substantial greenspace. The property is currently zoned O-I (Office – Institutional) and the requested zoning will be PC-2 (Perimeter Center, Subarea 2). In addition, we will be requesting approval of two Special Land Use Permits related to the project.

As part of the process, we are holding a community meeting to help inform you about the proposed project, inform ourselves about your interests and concerns regarding the project, provide an opportunity for you to ask questions, and create a forum through which we can begin efforts to resolve any concerns. You have received this invitation because DeKalb County's tax records show you as the owner of residentially-zoned property within 1,000 feet of the property.

The details of the meeting are as follows:

Date:

Tuesday, July 31, 2018

Time:

6:00 p.m. - 7:00 p.m.

Location:

Grubb Properties Atlanta Office

47 Perimeter Center East, Suite 530

Dunwoody, Georgia 30346

Thank you for your time and consideration. I look forward to seeing you on July 31.

Sincerely,

Paul O'Shaughnessy

Senior Associate - Development

Charlotte | Cary | Lexington

4601 Park Road, Suite 450, Charlotte, NC 28209 | 704.372.5616 phone | 704.372.9882 fax | grubbproperties.com

#### Attachment C – 3

# **UPCOMING** Mark your calendars

Brookhaven Mayor John Ernst's monthly town hall for July will focus on the city of Brookhaven's Zoning Ordinance Rewrite.

The town hall takes place Thursday, July 19, from 6-8 p.m. at Briarwood Recreation Center, 2235 Briarwood Way. The event serves as the fourth public meeting for the Zoning Ordinance Rewrite draft.

The meeting will begin with remarks from Mayor Ernst, and then

**Public Notice** 

Grubb Properties will hold a Community Meeting regarding an

application to rezone property located at 41, 47, and 53 Perime-

ter Center East in the City of Dunwoody from the current O-I

(Office - Institutional) zoning district to the PC-2 (Perimeter

Center, Subarea 2) zoning district for the purposes of redevelop-

ing the property as a mixed-use project including office, street-

level active uses, and residential uses, along with structured

parking and substantial greenspace. Grubb Properties will also

seek approval of two Special Land Use Permits related to the pro-

posed redevelopment project. The meeting will be held from

6:00 - 7:00 p.m. on Tuesday, July 31, 2018, at 47 Perimeter Cen-

ter East, Suite 530, Dunwoody, Georgia 30346.

a presentation by the project managers. The public will have a chance to give input and ask questions about the process.

The purpose of the Zoning Ordinance Rewrite is to provide regulations to implement the land use policies identified in the City's Comprehensive Plan, Character Area Study and other planning and policy documents. The document is the result of months-long work by a steering committee that was comprised

of community residents and business owners appointed by the mayor and city council.

Two meetings to present the draft were previously held in June. In addition to the July 19 evening meeting, an additional meeting will take place earlier that day from 9 to 11 a.m. at City Hall, 4362 Peachtree Road.

The Zoning Ordinance Rewrite draft is now available through the city website and through the project website. Comments can be submitted online by creating an account and annotating the document directly through the consultant's Civic-Comment site.

Join the city of Dunwoody and ABC Easel, on Saturday, July 21, from 10 a.m. to 2 p.m. in creating a special keepsake with some help from your furry friends. Participants will design a beautiful Paw Print Keepsake on mat board using oil pastels, drawing pencils and design tools. Provided: Non-toxic paint, stencils, stamps, colored pencils, oil

pastels, a variety of design tools and mat board. Activities usually take 30 minutes to an hour, so registrants are welcome to come at their leisure during hours.

\$15 - Prior registration via City of Dunwoody Parks and Recreation.

For more information contact: abceasel@gmail.com or 678-478-3002. 4770 North Peachtree Road, Dunwoody, Georgia 30338.

football – youth leagues, basketball – youth leagues, dance - ballet, jazz, tap, and hip-hop, gymnastics – competition teams, boys' gymnastics, tumbling, and cheerleading classes, tennis - league play, private or group lessons, and clinics and aquatics – private and group lessons, as well as the Zaban Sharks year-round swim team.

The Dunwoody Nature Center Summer Concert Series sponsored by the city of Dunwoody last concert will feature Honeyboy and Boots, a melodic strings to folk and blues band.

The concert will be held July 21, from 7-9 p.m., with seating available on a first-come, first-served basis.

For adult concertgoers, the Dunwoody Nature Center will feature a rotating selection of craft beers chosen specifically for the evening's show. We will also have cold waters and other beverages available.

As always, the concerts are free to member families. Admission is \$5 for non-member adults, \$3 for non-member students, and free for children 3 and under. Bring your family and friends and your picnic dinner for a night full of live music, local craft beers, and great times! To view the concert band line up please check the event page. 5343 Roberts Drive, Dunwoody, Georgia 30338

The 2018 Recreational Summer Camp at Pernoshal Park will be held July 23-26, 9 a.m. to 12 p.m. The camp is for players aged 4-12 (players born 2006-2013) and is focused on developing basic ball skills and a love of the game. The players will be split by both age and skill fevel. Cost for the camp is \$100. For more information and to register, please visit www.chiefsfc.org. 4575 North Shallowford Road, Dunwoody, Georgia 30338.

The Marcus Jewish Community Center of Atlanta (MJCCA) announces open registration for all Fall Youth Sports, including soccer, flag football, basketball, dance, gymnastics, tennis, and aquatics, for children from Pre-K to 8th grade. The MJCCA is located at 5342 Till Mill Road, Dunwoody.

To register visit attantajcc.org/youthsports or call 678-812-4060. Fall Youth Sports Include: soccer – youth leagues, flag

A Novel Idea, a monthly literary evening featuring local and regional authors, will return Tuesday, Aug. 7 at Crema Espresso Gourmet with a night of love and romance.

Six romance novelists will discuss their books and read excerpts at the free event from 6:30 to 8:30 p.m. This month's featured authors are KG Fletcher, Iris Ray, Sherrie Morgan, Anna Schachner, Ricki Schultz and Anna Armistead.

Door prizes are awarded throughout the night. Food, beverages, beer and wine are available for purchase.

Typically held on the first Tuesday of each month, the event features a different genre each month, with Scary Stories/Southern Gothic scheuled Sept. 4 and Nonfictio/Memoir on Oct. 2.

For more informatio, call Kathy Florence at 404-680-9604

# DWC Home Tour sets October date

Save the date for the Dunwoody Woman's Club's 46th Annual Dunwoody Home Tour that will be held on Wednesday, Oct. 3, from 9:30 a.m. — 3 p.m.

Oct. 3, from 9:30 a.m. – 3 p.m.

Four outstanding private homes in Dunwoody and nearby Sandy Springs along with the beautiful and historic Donaldson-Bannister Farm will be on this year's home tour.

Tickets will be available beginning August 16 from any member of the Dunwoody Woman's Club and at the following Dunwoody merchants: Blooms of Dunwoody, Camelot Jewelers, Consigning Women, Donaldson-Bannister Farm, Lauderhills Fine Jewelry, LookinGood Hair Design, Piedmont Bank, Southern Comfort Consignments, and Under the Pecan Tree.

Tickets are \$30 in advance and \$35 on the day of the tour. All profits of the Home Tour are used to implement the club's charitable initiatives.

# Because Local Matters Matter



#### Attachment C – 4

# PARK AT PERIMETER CENTER EAST APPLICANT-INITIATED MEETING SIGN-IN SHEET TUESDAY, JULY 31, 2018

Abtie O'Sullivan 3Ravinia Kosullivan Oprefoffice.com  Sue Stanton  Robert Ledford)  Robert Litterstein  Robert Litterstein  Robert Litterstein  Robert Sosss	Abreme Ninear
--	---------------

# APPLICANT-INITIATED MEETING SIGN-IN SHEET TUESDAY, JULY 31, 2018

ADDRESS/EMAIL	4483 Kellogg Circle Dunnachy, GA 20338 Sellet @ gmail.com	FROI PELCHINEE DUXLUCERY RA HILANTA CLA 30328 PEDGA/STEANO	david-s-your Odekalbschoologn.org	
NAME	Stre Ellet	ROB HZEXLEY	DAVID YOKE	





Troutman Sanders LLP 600 Peachtree Street NE, Suite 5200 Atlanta, GA 30308-2216

troutman.com



David C. Kirk david.kirk@troutman.com

September 4, 2018

#### **VIA HAND DELIVERY**

Mr. John Olson, AICP, Planning Manager Department of Community Development City of Dunwoody 41 Perimeter Center East, Suite 250 Dunwoody, Georgia 30346

Re: Special Land Use Permit Applications for 41, 47, & 53 Perimeter Center East ("The Park at Perimeter Center East")

Dear Mr. Olson:

On behalf of the property owner PCE Atlanta Office, LLC, a Delaware limited liability company (the "Owner") and Grubb Properties, Inc. (the "Applicant"), and in connection with an application to rezone the above-referenced property (the "Subject Property") from its current O-I (Office-Institutional) zoning classification to the PC-2 (Perimeter Center District, Subarea 2) zoning classification, I am pleased to provide for review by the City of Dunwoody the two attached Special Land Use Permit ("SLUP") applications. These SLUP applications are submitted because: (1) the project qualifies as a Development of Regional Impact ("DRI"), so a SLUP is required by Section 27-104(f)(2) of the Zoning Ordinance, and (2) in order to create the desired urban character for the project, a SLUP is required to adjust the "Build-to Zone" for a General Building from 10' - 30' as set forth in the Table contained in Section 27-105(b)(2)b. of the Zoning Ordinance to 0' - 30' to accommodate the desired design. The requested rezoning and related SLUPs will provide for the redevelopment of the Subject Property, which currently contains three low-rise office buildings and an extensive surface parking field with limited pedestrian amenities, into a vibrant mixed-use development providing an attractive, sustainable, functional and pedestrian-friendly environment; a mix of Class A office, owner-occupied residential, and active streetfront uses; along with adequate structured and on-street parking. and including significant associated green space, the centerpiece of which will be a new 2-acre park space.

Included with this letter are two completed Special Land Use Permit Applications (one each for the DRI and the Build-to Zone adjustment) bearing all necessary notarized signatures of the Owner and Applicant. Also attached to this letter is a check payable to the City of Dunwoody for the Special Land Use Permit application fee of \$500, and for the sign fee of \$270.



Attached to each application are the following supplemental materials required by the City of Dunwoody:

- A Conceptual Site Plan containing all information required by Section 27-87(c)(2) of the Zoning Ordinance, (Exhibit "A");
- A Conceptual Landscape Plan (Exhibit "B"); and
- A Neighbor Communications Summary Report (Exhibit "C").

As you know, the design documents presented during a zoning proceeding such as this are conceptual in nature. Further revisions and additional changes to some of these documents may occur as a result of review and comment by staff, members of the Planning Commission, citizens, and elected officials during the continued public review process, as well as from ongoing coordination with other agencies having review authority over various aspects of the redevelopment project. It is also possible changes may occur due to further design refinements by the Applicant and its design team. Should such changes occur we will provide additional supplemental information and documentation as needed.

#### **Description of the Proposed Project**

The proposed project (the "Project") consists of the redevelopment of a 19.4-acre tract that currently contains three multi-story office towers and associated surface parking into a unified and vibrant mixed-use development. Two of the existing buildings, comprising 191,852 square feet of office space, will remain. One existing 92,686 square foot office building eventually will be demolished. New development will consist of a new office building containing up to 500,000 square feet of Class A office space; 4 new residential buildings; along with associated active streetfront space, structured parking (including one parking structure incorporating townhome units along its street frontage), streetscape, landscape, green space, and bicycle/pedestrian improvements. In total, the project is proposed to include up to 900 residential units, all of which will be "for sale" units. As indicated on the Phasing Plan submitted in connection with the requested rezoning, the Project will be developed in phases. If approved by the Mayor and Council, it is anticipated construction will begin in 2020 and Project build-out will be achieved in approximately ten years, depending on the availability of financing for the residential units and other market conditions.

The Subject Property currently is zoned O-I (Office-Institutional), which places undesirable limitations on site design and development. In order to redevelop the Subject Property in the proposed unified manner and provide the flexibility for the Project to reflect the emerging vision of the Perimeter Center area as a pedestrian-friendly, mixed-use environment with connectivity to other destinations in the area, the Applicant has separately submitted a request to rezone the Subject Property to the PC-2 (Perimeter Center District, Subarea 2) zoning classification in addition to its request for the Special Land Use Permits described herein.



#### **Description of Requested Special Land Use Permits**

Because the proposed project is of sufficient scale to warrant a Development of Regional Impact ("DRI") review, the Applicant is required to submit a Special Land Use Permit ("SLUP") application for the DRI, as required by Section 27-104(f)(2) of the Zoning Ordinance. Additionally, in order to create the desired urban character for the project, a SLUP application is included to adjust the "Build-to Zone" for a General Building from 10' - 30' as set forth in the Table contained in Section 27-105(b)(2)b. of the Zoning Ordinance to 0' - 30' to accommodate the desired design.

#### Special Land Use Permit Review and Approval Criteria

As set forth in Section 27-359 of the Zoning Ordinance, proposed Special Land Use Permits are evaluated in light of the following review and approval criteria.

#### a. Whether the proposed use is consistent with the policies of the comprehensive plan.

The proposed Project conforms to the vision, goals, and policies of City of Dunwoody's 2015 – 2035 Comprehensive Plan (the "Plan") and, in particular, a number of the Plan's overarching goals and the portions of the Plan addressing the Perimeter Center Character Area.

The proposed Project supports the vision of the Plan to help make Dunwoody a "dynamic, innovative community, where individuals, families, and businesses can thrive through all stages of life and career" through the creation of a mixed-use, pedestrian-friendly development containing first-class office, residential, and active streetfront space in an attractive, sustainable, walkable environment with easy access to other transportation modes. These elements of the Project support the Plan's overarching goals to "nurture Dunwoody as a place to locate and grow business" to "increase connectivity and enhance transportation options for all forms of travel" and to "maintain a commitment to sustainable practices." The current extensive field of surface parking on the Subject Property will be eliminated as part of the redevelopment, thus satisfying another stated goal of the Plan, to "transform target redevelopment areas," such as the Perimeter Center area. The residential component, the Project's green space, and other Project amenities will support the Plan's goal of "making aging in place a more achievable reality."

The design of the proposed Project will foster bicycle and pedestrian movements both internally and from the Subject Property to nearby transit, retail, restaurant, and housing opportunities, while providing easily accessible and safe off-street parking for automobile commuters and visitors. As shown in the project renderings submitted with the rezoning application, and as required by the Perimeter Center Overlay District's regulations, the proposed Project also will support the Plan's call for high-quality design and materials. The Plan's vision for the addition of public gathering spaces and pocket parks will be satisfied through the



creation of a mix of landscaped and hardscaped plazas, parkways, and outdoor spaces within the Project that will provide pedestrian linkages to existing and proposed civic and green space in the surrounding area. The centerpiece of the Project, a 2-acre park space, will offer much-needed green space to occupants of the Project, visitors, and the public at large, thus supporting the goal of the Plan to "expand the City's parks and greenspace."

In addition to its conformity with the Plan's policy and intent, the proposed Project also satisfies several of the goals and objectives of the Perimeter Center Livable Centers Initiative Study (the "LCI Study") and updates performed by the City in cooperation with the DeKalb Perimeter Community Improvement District ("DPCID"). The proposed Project will provide internal pedestrian connectivity between the office, residential, and park components of the development. In addition, pedestrian improvements will enhance pedestrian and green space connectivity external to the Project to other nearby developments, the MARTA bus and rail system, and the emerging network of parks in the area, including the City's future "Perimeter Center East Park" located just to the east of the Project. Replacement of the extensive surface parking lot on the Subject Property with a vibrant, integrated, mixed-use development will stand as a model for retrofitting sites developed using outdated suburban models that favored singleoccupant vehicle traffic and ignored the potential benefits of a vibrant pedestrian environment. The proposed Project will provide a sense of place for both workers and visitors to the development through plazas, walkways, green space, and an active pedestrian environment. Overall, the proposed Project intends to transform the Subject Property from an under-utilized suburban office model to a vibrant urban environment that takes advantage of and enhances both internal and external connections to transit, housing, and other nearby developments.

# b. Whether the proposed use complies with the requirements of the City of Dunwoody's Zoning Ordinance.

The proposed use of the Subject Property as a high-quality mixed-use development is consistent with the intent and requirements of the newly-adopted PC-2 zoning district which are intended to foster "employment uses, residential buildings, and limited shopfront retail and services." As noted on the development summary table on the Conceptual Site Plan (Exhibit "A"), the proposed development generally conforms to the use mix, height requirements, street and block configuration, site coverage, and open space requirements of the PC-2 District. To the extent the proposed height for the proposed new office building in the Project exceeds the maximum permitted height by right, the Applicant has respectfully requested additional height be granted to that specific building through a zoning condition.

# c. Whether the proposed site provides adequate land area for the proposed use, including provision of all required open space, off-street parking and other applicable requirements of the subject zoning district.

The 19.4-acre Subject Property is currently underutilized and devotes far too much space to paved surface parking. The reconfigured site will utilize structured parking to meet off-



street parking needs, will provide for a significant increase in green space - including the creation of a 2-acre park - through the conversion of surface parking, and provide a mix of residential, office, and active streetfront uses, all of which can easily be accommodated on the Subject Property.

#### d. Whether the proposed use is compatible with adjacent properties and land uses.

The proposed use of the Property is not only suitable considering the use and development of adjacent and nearby properties but is compatible with and supportive of the use and development of such properties. Adjacent and nearby properties currently are developed or under development to include primarily a mix of office buildings, multi-family residential buildings, and town homes. The proposed use of the Subject Property as a high-quality mixed-use development will provide job opportunities for those living in nearby residential developments, recreational opportunities for nearby residents and workers alike, and enhanced pedestrian and bicycle connectivity within the Project itself and to nearby developments and nearby transit.

# e. Whether the proposed use will create adverse impacts upon any adjoining land use by reason of noise, smoke, odor, dust or vibration generated by the proposed development.

The proposed use will not create any such adverse impacts upon any adjoining land uses as the proposed uses in the Project will not generate excessive noise, smoke, odor, dust or vibration. Furthermore, adjacent and nearby properties currently are developed to include a similar, and thus compatible, mix of office buildings and multi-family residential buildings.

# f. Whether the proposed use will create adverse impacts upon any adjoining land use by reason of the hours of operation of the proposed use.

The proposed use will not create any such adverse impacts upon any adjoining land uses as adjacent and nearby properties currently are developed to include a similar mix of office buildings and multi-family residential buildings, with similar hours of operation.

# g. Whether the proposed use will create adverse impacts upon any adjoining land use by reason of the manner of operation of the proposed use.

The proposed use will not create any such adverse impacts upon any adjoining land uses as adjacent and nearby properties currently are developed to include a similar mix of office buildings and multi-family residential buildings, which have similar operational characteristics to the proposed use of the Property.

h. Whether the proposed use will create adverse impacts upon any adjoining land use by reason of the character of the vehicles or volume of traffic generated by the proposed use.



The proposed use is not anticipated to create any such adverse impacts upon any adjoining land uses as adjacent and nearby properties. The Development of Regional Impact ("DRI") Analysis and Review previously prepared for this project fully describes and evaluates the traffic impacts of the proposed development and recommends steps and strategies for minimizing any impact on the surrounding road network. The Applicant respectfully submits that the Project's mix of uses will create a live-work environment where car travel may not be necessary for residents who also work on site or nearby. Likewise, the inclusion of convenient pedestrian and bicycle facilities will promote the use of alternative transportation modes and help to minimize vehicular trips.

# i. Whether the size, scale and massing of proposed buildings are appropriate in relation to the size, scale and massing of adjacent and nearby lots and buildings.

The size, scale and massing of the buildings in the proposed Project are appropriate in relation to the size, scale, and massing of adjacent and nearby properties. Adjacent and nearby properties currently are developed or under development to include primarily a mix of office buildings, multi-family residential buildings, and town homes. The massing and height of the buildings on the Project site generally are similar to those of adjacent properties, with the new buildings on the site proposed to be located away from the single-family residentially zoned areas located at least 700 feet from the nearest property line, and closer to the more intense core of the Perimeter Center area. With regard to the townhome development underway across Perimeter Center East from the Property, the Project's central 2-acre green space lies directly across from such townhomes, offering an attractive green space.

# j. Whether the proposed plan will adversely affect historic buildings, sites, districts, or archeological resources.

There are no known historic buildings, sites, districts or archeological resources on or adjacent to the Subject Property. Accordingly, the proposed Project will have no adverse effect on any such historic or archeological resources.

# k. Whether public services, public facilities and utilities – including motorized and non-motorized transportation facilities – are adequate to serve the proposed use.

Public services, public facilities, and utilities – including motorized and non-motorized transportation facilities - are adequate to serve the proposed use. In fact, as part of the proposed Project, non-motorized public facilities will be substantially enhanced through the provision of new multi-use paths and bike lanes on Project drives. In addition, the Project is proposed to create badly-needed green space through the creation of a 2-acre park space as the centerpiece of the development. As part of the zoning review process for a virtually identical project previously proposed by the Applicant in 2017, the impact of the proposed development on surrounding transportation facilities was evaluated under the Development of Regional Impact Review process. As demonstrated through documentation submitted with the rezoning application, the Atlanta Regional Commission has confirmed the initial DRI Review (DRI #2691)



and conclusions remain valid. In addition, a supplemental traffic analysis memorandum submitted with the rezoning application concludes the currently proposed densities will reduce project trips by approximately 15% compared to the previous proposal. Enhancements to the pedestrian and bicycle network provided in connection with the Project will allow workers and visitors alike to walk and use non-motorized transportation to and from nearby residential and commercial developments. Utilities such as water, sewer, natural gas, electricity and telecommunications are readily available in the area and should have sufficient capacity to serve the proposed development.

I. Whether adequate means of ingress and egress are proposed, with particular reference to non-motorized and motorized traffic safety and convenience, traffic flow and control and emergency vehicle access.

Careful site design has assured that adequate means of ingress and egress will be provided for non-motorized vehicles, motorized vehicles, pedestrians, and emergency vehicles. In fact, the adjustment in the Build-to Zone aligns more closely with the requirements for emergency fire equipment access than the existing Build-to Zone. As noted above, as part of the proposed Project, enhancements to the pedestrian and bicycle network provided in connection with the Project, such as new bikes lanes and a multi-use path, will allow workers and visitors alike to walk and use non-motorized transportation within the development as well as to and from nearby residential and commercial developments. In addition, pedestrian facilities along Perimeter Center East will be provided where none exist today. New private streets within the Project will enhance the street network in a manner consistent with the locations and street types set forth in the Perimeter Center Overlay. Finally, the project engineer has worked closely with the appropriate authorities to ensure the site is designed to provide adequate emergency vehicle access throughout the Project.

#### m. Whether adequate provision has been made for refuse and service areas.

Adequate provisions have been made for refuse and service areas serving each of the buildings on the site. As shown on the Site Plan, the proposed new buildings will have refuse and service areas incorporated into the parking decks serving such buildings. The existing buildings that are proposed to remain will continue to be served generally in the manner they are currently served with functional enhancements and improvements made as the Project is constructed. Within the pedestrian realm, adequate refuse containers will be provided with any refuse collected on a regular basis.

# n. Whether the proposed building as a result of its proposed height will create a negative shadow effect on any adjoining lot or building.

The proposed buildings should not create any negative shadow effects on any adjoining lots or buildings. The proposed residential buildings within the Project are not proposed to exceed the permitted height of the PC-2 district. The only building proposed to exceed the current maximum height, thus giving rise to the Applicant's request for a condition of zoning



allowing this slight height increase, is the proposed new office building located on the southern portion of the project near similarly-scaled buildings on nearby parcels located across Perimeter Center East. This building is proposed to not exceed 20 stories in height. This careful site design is intended to eliminate shadow effects on the single-family residential neighborhoods located well to the east of the Subject Property. In addition, the townhome development currently under construction across Perimeter Center East directly to the east of the Subject Property will benefit from the proximity to the new 2-acre park space within the Project, which will eliminate any shadow effect on these residences.

#### Conclusion

As demonstrated above, the Applicant respectfully submits the proposed Special Land Use Permits requested in connection with this Project fully meet the review and approval criteria established by the City. Accordingly, on behalf of the Applicant, I respectfully request the approval of the accompanying DRI Special Land Use Permit and the General Building Build-to Zone Special Land Use Permit. I appreciate your thoughtful consideration of this request, I would be happy to answer any questions you may have, and I look forward to our continued work together on this exciting and important redevelopment project.

Yours very truly,

David C. Kirk

/dck Attachments





#### **Community Development**

4800 Ashford Dunwoody Road | Dunwoody, GA 30338 Phone: (678) 382-6800 | Fax: (770) 396-4828

Applicant Information	ation:	Filolie. (676) 382-0800   Fax: (770) 396-4828
Company Name:	Grubb Properties, Inc.	
Contact Name:	David C. Kirk (Attorney for Applicant)	× (4)
Address: Troutman	Sanders LLP, 600 Peachtree Street, S	Suite 3000, Atlanta, GA 30308
Phone: 404-885-3415	Fax: 404-962-6794	Email: david.kirk@troutman.com
Pre-application conference	ence date (required):July	<sup>,</sup> 31, 2018
* Owner Information	on:   Check here if same as a	pplicant
Owner's Name:P	CE Atlanta Office, LLC	
Owner's Address:c/	o Grubb Properties, 4601 Park Road,	Suite 450, Charlotte, NC 28209
Phone: 704-372-5616	Fax:N/A	Email: poshaughnessy@grubbproperties.com
Property Informa	ition:	18 347 03 010
Property Address:41	, 47, 53 Perimeter Center East	Parcel ID: 18 347 03 009 
Zoning Classification:	O-I (Rezoning Application submitte	
Requested Use of the	Property: Mixed-Use Developmer	nt (office, residential, active street-level uses, structured
* Applicant Affidav	parking, and park / gree	nspace)
are determined to be neces Zoning Ordinance. I certify and associated actions.	ssary, I understand that I am respons , that I, the applicant (if different), a	nd use application form is correct and complete. If additional materials sible for filing additional materials as specified by the City of Dunwoody im authorized to act on the owner's behalf, pursuant to this application
Applicant's Name:		Properties, Inc. and PCE Atlanta Office, LLC
Applicant's Signature:	Down!	ul Date: 8 31 2018
* Notary:		
Sworn to and subscrib Notary Public: 50 Signature:	ned before me this 31 st ail H. Martin H. Mattin	Day of Quoyot , 2018
My Commission Expire	es: 3/27/2080	Second Services Control of the Contr
* Owner Affidavit:	1.	O LOTAR, W.
associated actions.	ry that the applicant(s) (if different)	nd use an Heation form is core; and complete. If additional materials sible for an additional materials as specified by the City of Dunwoody are authorized to this application and
Property Owner's Nam	ie: Dan Schumacher - EVP, Grubb	Management Inc. on benefit of PCE Atlanta Office LLC
Property Owner's Sign	ature:	Date: 8/29/18
* Notary:		
Sworn to and subscrib	ed before me this 29	Day of <u>August</u> , 2018
Notary Public: Be	cky C. Alcione	Postu C Alice
Signature: Decl	y C. Alcione	Becky C. Alcione Notary Public Mecklephura County
My Commission Expire	es: 2·12·22	Mecklenburg County North Carolina My Commission Expires 2/12/2022

# Additional Property Owner(s) Notarized Certification



#### **Community Development**

Notarized Certification 4800 Ashford Dunwoody Road | Dunwoody, GA 30338 Phone: (678) 382-6800 | Fax: (770) 396-4828

I hereby certify that to the best of my knowledge, this special land use application form is correct and complete. If additional materials are determined to be necessary, I understand that I am responsible for filing additional materials as specified by the City of Dunwoody Zoning Ordinance. I certify that the applicant(s) (if different) are authorized to act on my behalf, pursuant to this application and associated actions.

Property Owner (If Applicable):	:	
Owner Name:	,	
Address:		
Phone:Fax:	Email:	
Sworn to and subscribed before me	this Day of	, 20
Notary Public:		
·		
Property Owner (If Applicable)	:	
Owner Name:		
Address:		
	Email:	
	this Day of	
Notary Public:		
*		
Property Owner (If Applicable)	:	
Owner Name:		
Address:		
	Email:	
	this Day of	
Notary Public:		

# **Additional Applicant Notarized Certification**



#### **Community Development**

4800 Ashford Dunwoody Road | Dunwoody, GA 30338 Phone: (678) 382-6800 | Fax: (770) 396-4828

I hereby certify that to the best of my knowledge, this application form is correct and complete. If additional materials are determined to be necessary, I understand that I am responsible for filing additional materials as specified by the City of Dunwoody Zoning Ordinance. I certify that I, the applicant (if different), am authorized to act on the owner's behalf, pursuant to this application and associated actions.

Applicant:	
Applicant Name:Signature:	Date:
Address:	
	Email:
	s, 20
Notary Public:	
Applicant:	
	Date:
Phone:Fax:	Email:
	s, 20
Notary Public:	
10 1 1 1 1 1 1 1 1 1 1 1 1 1 1 1 1 1 1	
* Applicant:	
Applicant Name:	
	Date:
Address:	
	Email:
	s, 20
Notary Public:	

# Campaign Disclosure Ordinance



#### **Community Development**

4800 Ashford Dunwoody Road | Dunwoody, GA 30338 Phone: (678) 382-6800 | Fax: (770) 396-4828

Campaign Disclosure Ordinance

Please read the law and complete the Campaign Disclosure Statement on the following page if you are requesting a Rezoning, Concurrent Variance, or Conditional Use.

GA Citation/Title
GA Code 36-67A-3, Disclosure of campaign contributions
\*38069 Code, 36-67A-3

CODE OF GEORGIA TITLE 36. LOCAL GOVERNMENT PROVISIONS APPLICABLE TO COUNTIES AND MUNICIPAL CORPORATIONS CHAPTER 67A. CONFLICT OF INTEREST IN ZONING ACTIONS (Current through 2000 General Assembly)

36-67A-3 Disclosure of campaign contributions.

- a) When any applicant for rezoning action has made, within two years immediately preceding the filing of that applicant's application for the rezoning action, campaign contributions aggregating \$250.00 or more to a local government official who will consider the application, it shall be the duty of the applicant to file a disclosure report with the governing authority of the respective local government showing:
  - 1) The name and official position of the local government official to whom the campaign contribution was made; and
  - 2) The dollar amount and description of each campaign contribution made by the applicant to the local government official during the two years immediately preceding the filing of the application for the rezoning action and the date of each such contribution.
- b) The disclosures required by subsection (a) of this Code section shall be filed within ten days after the application for the rezoning action is first filed.
- c) When any opponent of a rezoning action has made, within two years immediately preceding the filing of the rezoning action being opposed, campaign contributions aggregating \$250.00 or more to a local government official of the local government which will consider the application, it shall be the duty of the opponent to file a disclosure with the governing authority respective local government showing:
  - 1) The name and official position of the local government official to whom the campaign contribution was made; and
  - 2) The dollar amount and description of each campaign contribution made by the opponent to the local government official during the two years immediately preceding the filing of the application for the rezoning action and the date of each such contribution.
- d) The disclosure required by subsection ( c) of this Code section shall be filed at least five calendar days prior to the

first hearing by the local government of any of its agencies on the rezoning application.

(Code 1981, 36-67A-3, enacted by Ga. L. 1986, p. 1269, 1; Ga. L. 1991, p. 1365, 1; Ga. L. 1993, p. 91, 36.)

Official Code of Georgia Annotated Copyright 1982 – 2000 State of Georgia.

# Campaign Disclosure Statement

Applicant / Owner:

|Signature:



#### **Community Development**

4800 Ashford Dunwoody Road | Dunwoody, GA 30338 Phone: (678) 382-6800 | Fax: (770) 396-4828

Have you, within the two years immediately preceding the filing of
this application, made campaign contributions aggregating \$250.00
or more to a member of the City of Dunwoody City Council or a
member of the City of Dunwoody Planning Commission?

☐ YES ☐ NO

Date:

	If the answer abo	ve is yes, please complete the	following section:	
Date	Government Official	Official Position	Description	Amount
	,			
_				

Dan Schumacher - EVP, Grubb Management Inc. on behalf of PCE Atlanta Office LLC

# **Campaign Disclosure Statement**



#### **Community Development**

4800 Ashford Dunwoody Road | Dunwoody, GA 30338 Phone: (678) 382-6800 | Fax: (770) 396-4828


nave you, within the two years immediately preceding the filing of	
this application, made campaign contributions aggregating \$250.00 or more to a member of the City of Dunwoody City Council or a	
or more to a member of the City of Dunwoody City Council or a	
member of the City of Dunwoody Planning Commission?	
	<i>+</i>
* Applicant/Owner: David C. Kirk Attorney for Applica	all
Signature: Date: 8	31/2018
Address: 600 Prachtnee Street, NE, Suite 3000, Atlanta, Ge	eorgia 30308

If the answer above is yes, please complete the following section:

Date	Government Official	Official Position	Description	Amount
:				-

# Exhibit A

# Conceptual Site Plan



# Exhibit B

Conceptual Landscape Plan



# Exhibit C

# Neighbor Communications Summary Report

#### Neighbor Communications Summary Report

This summary report is provided in accordance with the City of Dunwoody's requirement that an applicant for a Zoning Amendment or Special Land Use Permit ("SLUP") conducts and documents neighbor communications prior to the submittal of an application for rezoning/SLUP when the subject property of the Zoning Amendment/SLUP application is within 500 feet of property zoned for residential purposes. In the case of the current proposal, property located directly across Perimeter Center East from the Subject Property is within 500 feet and is zoned RM-85 (Multi-Dwelling Residential-85). This property currently is under development as a townhome community. Following is the information required by the City in connection with this neighbor communication effort.

#### 1. Efforts to notify neighbors about the proposal.

As noted above, property located within 500 feet of the Subject Property is zoned for residential purposes. As such, the Applicant was required to hold an "Applicant-Initiated Meeting" to provide an opportunity for interested citizens to learn more about the proposal and offer comments and concerns to the Applicant. To accomplish this, the Applicant scheduled the meeting for Tuesday, July 31, 2018. The Applicant then identified all residentially-zoned property within 1,000 feet of the subject property and sent a Letter to the property owner of record for each such parcel inviting them to the meeting. Attachment "C - 1" lists such properties and owners while Attachment "C - 2" provides a copy of the Letter mailed to such individuals on July 11, 2018. As required, a copy of the letter was provided to the Dunwoody Planner. In addition, a Public Notice was placed in the Dunwoody *Crier* newspaper on July 18, 2018 inviting the public at large to the Applicant-Initiated Meeting. A copy of the Public Notice published in the *Crier* is attached as Attachment "C - 3" to this summary report.

#### 2. How information about the proposal was shared with neighbors.

The primary way in which information about the proposal was shared was through the Applicant-Initiated meeting held on July 31, 2018 at the Applicant's offices on the subject property. At this meeting, documentation was made available for inspection, including the proposed site plan and landscape plan, as well as projections of conceptual project renderings. Team members were available to share detailed information about the project scope, project phasing, and to answer attendees' questions. While not part of the required neighbor communication process, in addition to the formal Applicant-Initiated Meeting, members of the development team attended a meeting of the Dunwoody Homeowner's Association on August 5, 2018, made a presentation about the proposal, and answered attendees' questions.

#### 3. Who was involved in the discussions?

At the Applicant-Initiated Meeting held on July 31, 2018, Applicant representatives included two representatives of the Property Owner/Applicant, two civil engineers working on the project, two of the project's architects, and the project's land use attorney. The meeting was attended by numerous community members and neighbors, including representatives of the Dunwoody Homeowners' Association, an employee of the DeKalb School Board, a member of

the local press, and several interested neighbors and residents. A sign-in sheet indicating the names of those in attendance is attached as Attachment "C - 4" to this summary report.

#### 4. Suggestions and concerns raised by neighbors.

Following a presentation by a representative of Grubb Properties at the Applicant-Initiated Meeting, questions were raised about the timing of project implementation, the absence of residential units along the frontage of the parking structure facing the new north-south secondary street ("Deck B"), the absence of physical links between the parking structures and the residential buildings, the scale and mass of the southernmost deck ("Deck D"), and the potential for activating roof areas, in particular, those of the parking decks.

# 5. What specific changes to the proposal were considered and/or made as a result of the communications?

- (a) The Applicant's representative explained that the elimination of the previously proposed rental residential component of the development will require the presale of approximately fifty percent (50%) of the units before a lender is likely to provide financing for that residential building. As such, the timing of project implementation is tied to factors not under the Applicant's control (i.e., market demand and financing institutions) and, unfortunately, no reasonable security can be offered as to a start date as it is not under the Applicant's control. Applicant stated that its goal is to build out the residential component of the Project as expeditiously as possible under existing market conditions.
- (b) Regarding the concerns concerning the proposed elimination of residential units along the frontage of Deck B, the proposal has been modified to add up to eight (8) residential units (townhomes) along this frontage, to be built concurrently with the parking structure. The total number of units requested will remain at 900 units.
- (c) Regarding the concerns expressed about the physical links between the parking structures and the residential buildings they serve, the project's design team has added such connections to accommodate residents.
- (d) Regarding the concerns expressed regarding scale of Deck D, it was explained that the footprint shown is the maximum footprint based on a full buildout of 500,000 square feet of office. Should the envisioned anchor tenant require less square footage, the deck would shrink accordingly. Note that the illustration provided at the meeting was conceptual in nature and indicated the absolute maximum size of the deck whereas, in reality, it should ultimately have a smaller footprint. Much of the final scale and design of the deck will be dependent on the design preferences and parking needs of the future office building tenant, and there are options for reducing this footprint once the needs of the tenant are identified.
- (e) Regarding the activation of roofs, the applicant explained at the meeting that green roofs would not be an option for the residential buildings due to various concerns, including water infiltration. The revised rendering shows the potential for covered parking using solar panels on the parking deck in response to the concern raised.

## Attachment C – 1

Balasubramanian Madivanan Chitralekha Madivanan 4487 Village Springs Run Dunwoody, GA 30338 William S. Bulpitt Judith H. Martin 4491 Village Springs Run Dunwoody, GA 30338

Igor Lapayeva Marina Lapayeva 4495 Village Springs Run Dunwoody, GA 30338 Michael Rosen 4017 Townsend Lane Dunwoody, GA 30346

Ajay Rachmalla Swapna Pothedar 4009 Townsend Lane Dunwoody, GA 30346

Shengchun Liu 4013 Townsend Lane Dunwoody, GA 30346

Malcolm Farokh Elavia Manissha Malcolm Elavia 4467 Village Springs Run Dunwoody, GA 30338 Dineshkumar Patel 4481 Village Springs Run Dunwoody, GA 30338

James H. Cowart PO Box 88243 Atlanta, GA 30356

Robert Ledford Lona Ledford 4373 Old Georgetown Trail Dunwoody, GA 30338 Emerald Capital Investments 4060 Peachtree Road NE Atlanta, GA 30319 Dickie L Slack Ladonna Cherie Porter 4516 Timberlake LN Kingsport, TN 37664

Jonathan Waldman Ashley Waldman 4404 Old Georgetown Trail Dunwoody, GA 30338 David R. Jones Jamie Jones 4412 Old Georgetown Trail Dunwoody, GA 30338

Jose A. Lopez-Zeno Nora V. Sandoval 4420 Old Georgetown Trail Atlanta, GA 30338 Katie E. Gangell 4361 Old Georgetown Trail Dunwoody, GA 30338

Aaron Baird Samantha Nowak 4351 Old Georgetown Trail Dunwoody, GA 30338 Shelley Noble 4341 Old Georgetown Trail Dunwoody, GA 30338 Melissa A. Stavropoulos 1463 Old Spring House Lane Dunwoody, GA 30338 Kenneth R. Odom, Jr. Christine S. Odom 1475 Old Spring House Lane Dunwoody, GA 30338

Beverly Mack 1470 Old Spring House Lane Dunwoody, GA 30338 Regina Hauck Hennessy 4362 Congress Court Dunwoody, GA 30338

Judy Rivera Velazquez Roman Modesto 4370 Congress Court Dunwoody, GA 30338

Seth Morris Lindsay Morris 1506 Congress Circle Dunwoody, GA 30338

Shirley M. Thompson 1494 Congress Circle Dunwoody, GA 30338 54 Perimeter Acquisitions LLC 1100 Peachtree Street NE Atlanta, GA 30309

Wednesday, July 11, 2018

### VIA FIRST CLASS U.S. MAIL

Invitation to Community Meeting – Applications for Rezoning and Special Land Use Permits: 41, 47, and 53 Perimeter Center East

Dear Property Owner,

Grubb Properties, the owner of the property referenced above, is preparing an application seeking to rezone the property, which currently contains only office uses and surface parking lots, to allow for its redevelopment as a mixed-use project including office, active street-level uses, and residential uses, along with structured parking and substantial greenspace. The property is currently zoned O-I (Office – Institutional) and the requested zoning will be PC-2 (Perimeter Center, Subarea 2). In addition, we will be requesting approval of two Special Land Use Permits related to the project.

As part of the process, we are holding a community meeting to help inform you about the proposed project, inform ourselves about your interests and concerns regarding the project, provide an opportunity for you to ask questions, and create a forum through which we can begin efforts to resolve any concerns. You have received this invitation because DeKalb County's tax records show you as the owner of residentially-zoned property within 1,000 feet of the property.

The details of the meeting are as follows:

Date:

Tuesday, July 31, 2018

Time:

6:00 p.m. - 7:00 p.m.

Location:

**Grubb Properties Atlanta Office** 

47 Perimeter Center East, Suite 530

Dunwoody, Georgia 30346

Thank you for your time and consideration. I look forward to seeing you on July 31.

Sincerely,

Paul O'Shaughnessy

Senior Associate - Development

Charlotte | Cary | Lexington

4601 Park Road, Suite 450, Charlotte, NC 28209 | 704.372.5616 phone | 704.372.9882 fax | grubbproperties.com

### Mark your calendars

Ernst's monthly town hall for July will focus on the city of Brookhaven's Zoning Ordinance Rewrite.

The town hall takes place Thursday, July 19, from 6-8 p.m. at Briarwood Recreation Center, 2235 Briarwood Way. The event serves as the fourth public meeting for the Zoning Ordinance Rewrite draft.

The meeting will begin with remarks from Mayor Ernst, and then

Brookhaven Mayor John a presentation by the project managers. The public will have a chance to give input and ask questions about the process.

> The purpose of the Zoning Ordinance Rewrite is to provide regulations to implement the land use policies identified in the City's Comprehensive Plan, Character Area Study and other planning and policy documents. The document is the result of months-long work by a steering committee that was comprised

of community residents and husiness owners appointed by the mayor and city council.

Two meetings to present the draft were previously held in June. In addition to the July 19 evening meeting, an additional meeting will take place earlier that day from 9 to 11 a.m. at City Hall, 4362 Peachtree

The Zoning Ordinance Rewrite draft is now available through the city website and through the project website. Comments can be submitted online by creating an account and annotating the document directly through the consultant's Civic-Comment site.

Join the city of Dunwoody and ABC Easel, on Saturday, July 21, from 10 a.m. to 2 p.m. in creating a special keepsake with some help from your furry friends. Participants will design a beautiful Paw Print Keepsake on mat board using oil pastels, drawing pencils and design tools. Provided: Non-toxic paint, stencils, stamps, colored pencils, oil

pastels, a variety of design tools and mat board. Activities usually take 30 minutes to an hour, so registrants are welcome to come at their leisure during hours.

\$15 - Prior registration via City of Dunwoody Parks and Recreation.

For more information contact: abceasel@gmail.com or 678-478-3002. 4770 North Peachtree Road, Dunwoody, Georgia 30338.

football - youth leagues, basketball - youth leagues, dance - ballet, jazz, tap, and hip-hop, gymnastics - competition teams, boys' gymnastics, tumbling, and cheerleading classes, tennis - league play, private or group lessons, and clinics and aquatics - private and group lessons, as well as the Zaban Sharks vear-round swim team.

The Dunwoody Nature Center Summer Concert Series sponsored by the city of Dunwoody last concert will feature Honeyboy and Boots, a melodic strings to folk and blues band

The concert will be held July 21, from 7-9 p.m., with seating available on a first-come, first-served basis.

For adult concertgoers, the Dunwoody Nature Center will feature a rotating selection of craft beers chosen specifically for the evening's show. We will also have cold waters and other beverages available.

As always, the concerts are free to member families. Admission is \$5 for non-member adults, \$3 for nonmember students, and free for children 3 and under. Bring your family and friends and your picnic dinner for a night full of live music, local craft beers, and great times! To view the concert band line up please check the event page, 5343 Roberts Drive, Dunwoody, Georgia

The 2018 Recreational Summer Camp at Pernoshal Park will be held July 23-26, 9 a.m. to 12 p.m. The camp is for players aged 4-12 (players born 2006-2013) and is focused on developing basic ball skills and a love of the game. The players will be split by both age and skill level. Cost for the camp is \$100. For more information and register, please www.chiefsfc.org, 4575 North Shallowford Road, Dunwoody, Georgia 30338.

The Marcus Jewish Community Center of Atlanta (MJCCA) announces open registration for all Fall Youth Sports, including soccer, flag football, basketball, dance, gymnastics, tennis, and aquatics, for children from Pre-K to 8th grade. The MJCCA is located at 5342 Till Mill Road, Dunwoody.

register, atlantajcc.org/youthsports or call 678-812-4060. Fall Youth Sports Include: soccer - youth leagues, flag

A Novel Idea, a monthly literary evening featuring local and regional authors, will return Tuesday, Aug. 7 at Crema Espresso Gourmet with a night of love and romance

Six romance novelists will discuss their books and read excerpts at the free event from 6:30 to 8:30 p.m. This month's featured authors are KG Fletcher, Iris Ray, Sherrie Morgan, Anna Schachner, Ricki Schultz and Anne Armistead.

Door prizes are awarded throughout the night. Food, beverages, beer and wine are available for purchase.

Typically held on the first Tuesday of each month, the event features a different genre each month, with Scary Stories/Southern Gothic scheuled Sept. 4 and Nonfictio/Memoir on Oct. 2.

For more informatio, call Kathy Florence at 404-680-9604.

### **DWC Home Tour** sets October date

Save the date for the Dunwoody Woman's Club's 46th Annual Dunwoody Home Tour that will be held on Wednesday,

Oct. 3, from 9:30 a.m. - 3 p.m. Four outstanding private homes in Dunwoody and nearby Sandy Springs along with the beautiful and historic Donaldson-Bannister Farm will be on this year's home tour.

Tickets will be available beginning August 16 from any member of the Dunwoody Woman's Club and at the following Dunwoody merchants: Blooms of Dunwoody, Camelot Jewelers, Consigning Women, Donaldson-Bannister Farm. Lauderhills Fine Jewelry, LookinGood Hair Design, Pied-Jewelry, mont Bank, Southern Comfort Consignments, and Under the Pecan Tree.

Tickets are \$30 in advance and \$35 on the day of the tour. All profits of the Home Tour are used to implement the club's charitable initiatives.

### **Public Notice**

Grubb Properties will hold a Community Meeting regarding an application to rezone property located at 41, 47, and 53 Perimeter Center East in the City of Dunwoody from the current O-I (Office - Institutional) zoning district to the PC-2 (Perimeter Center, Subarea 2) zoning district for the purposes of redeveloping the property as a mixed-use project including office, streetlevel active uses, and residential uses, along with structured parking and substantial greenspace. Grubb Properties will also seek approval of two Special Land Use Permits related to the proposed redevelopment project. The meeting will be held from 6:00 - 7:00 p.m. on Tuesday, July 31, 2018, at 47 Perimeter Center East, Suite 530, Dunwoody, Georgia 30346,

**Local Matters** Matter Dunwoody's source for local news Delivering weekly local news and sports to 23,000 homes and businesses in the Dunwoody. Sandy Springs, Chamblee and Brookhaven areas Serving Dunwoody Since 1976 770-451-4147 www.thecrier.net

Because

# APPLICANT-INITIATED MEETING SIGN-IN SHEET TUESDAY, JULY 31, 2018

Matie O's willivan Sue Stanton Robert Ledford)	ADDRESS/EMAIL  SRAVINIA KOSULLIVAN Oprefoffice. Gm.  Bunwoody (rier  DUWDOD) GA 30338  UHG BORDGEN CURT  DUNDOD, GA 30338
Alberne Newson	D#4

# APPLICANT-INITIATED MEETING SIGN-IN SHEET TUESDAY, JULY 31, 2018

ADDRESS/EMAIL 4483 Kellogg Circle Dunnardy, GA 30338 Sellet @ gmail.com	5901 PELCHREE DULINCED PA ATLANTA CIA 30328 PADA À, STEADO	downd-s-yoke @ dekalbschowlaga.org		
NAME Steve Ellet	Res Trexal	DAVED YOKE	*	

### GENERAL BUILDING BUILD-TO ZONE

# SPECIAL LAND USE PERMIT APPLICATION



### **Community Development**

Packet page:...

4800 Ashford Dunwoody Road | Dunwoody, GA 30338 Phone: (678) 382-6800 | Fax: (770) 396-4828

* Applicant Information:	8) 382-6800   Fax: (770) 396-4828
Company Name: Grubb Properties, Inc.	
Contact Name: David C. Kirk (Attorney for Applicant)	- W
Address: Troutman Sanders LLP, 600 Peachtree Street, Suite 3000, Atlanta	a, GA 30308
Phone: 404-885-3415 Fax: 404-962-6794 Em	ail: david.kirk@troutman.com
Pre-application conference date (required):July 31, 2018	
<b>* Owner Information:</b> ☐ Check here if same as applicant	
Owner's Name: PCE Atlanta Office, LLC	
Owner's Address:c/o Grubb Properties, 4601 Park Road, Suite 450, Charlo	otte, NC 28209
Phone:	poshaughnessy@grubbproperties.com
* Property Information:	18 347 03 010
Property Address: 41, 47, 53 Perimeter Center East	Parcel ID: 18 347 03 009
Zoning Classification: O-I (Rezoning Application submitted to change to PC	
Requested Use of the Property: Mixed-Use Development (office, resident	ial, active street-level uses, structured
parking, and park / greenspace)  Applicant Affidavit:	
I hereby certify that to the best of my knowledge, this special land use applicatio are determined to be necessary, I understand that I am responsible for filing additional control of the special control of	litional materials as specified by the City of Dunwoody
Applicant's Name: David C. Kirk, as Atterney for Grubb Properties, Inc. a	nd PCE Atlanta Office, LLC
Applicant's Signature:	Date: 8 31 7018
* Notary:	
Sworn to and subscribed before me this 3 St Day of Notary Public: Stail H. Warting  Signature: H. Warting	Lugust, 20 18
My Commission Expires: 3 37 8020	dimission et a
* Owner Affidavit:	
I hereby certify that to the best of my knowledge, this special land use application are determined to be necessary, I understand that I am responsible for filing Zoning Ordinance. I certify that the applicant(s) (if different) are authorized associated actions.	n for this correct me complete. If additional materials the particular application and the city of Dunwoody and Dunwoody a
Property Owner's Name: Dan Schumacher - EVP, Grubb Management Inc	on behalf of PCE Atlanta Office LLC
Property Owner's Signature:	Date: 8/29/18
* Notary:	
Sworn to and subscribed before me this 29 Day of 2	August , 2018
Notary Public: Becky C. Algione	U
Signature: Bedy C. Hion	My Commission Expires 2/12/2022
My Commission Expires: 2 12 22	Mecklenburg County  Mecklenburg County

## **Additional Applicant Notarized Certification**



### **Community Development**

4800 Ashford Dunwoody Road | Dunwoody, GA 30338 Phone: (678) 382-6800 | Fax: (770) 396-4828

I hereby certify that to the best of my knowledge, this application form is correct and complete. If additional materials are determined to be necessary, I understand that I am responsible for filing additional materials as specified by the City of Dunwoody Zoning Ordinance. I certify that I, the applicant (if different), am authorized to act on the owner's behalf, pursuant to this application and associated actions.

Applicant: Applicant Name:	
Signature:	
Address:	
Phone: Fax:	Email:
	Day of
Notary Public:	
1	
* Applicant:	
Applicant Name:	
	Date:
Address:	
Phone:Fax:	Email:
	, Day of, 20
Notary Public:	
<b>1</b>	
	·
Applicant Name:	
Signature:	
Address:	
	Email:
	Day of
Notary Public:	
*	

# Additional Property Owner(s) Notarized Certification



### **Community Development**

4800 Ashford Dunwoody Road | Dunwoody, GA 30338 Phone: (678) 382-6800 | Fax: (770) 396-4828

I hereby certify that to the best of my knowledge, this special land use application form is correct and complete. If additional materials are determined to be necessary, I understand that I am responsible for filing additional materials as specified by the City of Dunwoody Zoning Ordinance. I certify that the applicant(s) (if different) are authorized to act on my behalf, pursuant to this application and associated actions.

Owner Name:			
Signature:			
Address:			
Phone:Fax:	Email:		
Sworn to and subscribed before me this			
Notary Public:			
Property Owner (If Applicable):			
Owner Name:	· · · · · · · · · · · · · · · · · · ·		
Signature:	<u> </u>	Date:	
Address:			
Phone:Fax:	Email:		
Sworn to and subscribed before me this			
Notary Public:			
Property Owner (If Applicable):			
Owner Name:			
Signature:		Date:	<u> </u>
Address:			
Phone:Fax:	Email:		
Sworn to and subscribed before me this	Day of		, 20
Notary Public:			

## Campaign Disclosure Ordinance



### **Community Development**

4800 Ashford Dunwoody Road | Dunwoody, GA 30338 Phone: (678) 382-6800 | Fax: (770) 396-4828

Campaign Disclosure Ordinance

Please read the law and complete the Campaign Disclosure Statement on the following page if you are requesting a Rezoning, Concurrent Variance, or Conditional Use.

GA Citation/Title
GA Code 36-67A-3, Disclosure of campaign contributions
\*38069 Code, 36-67A-3

CODE OF GEORGIA TITLE 36. LOCAL GOVERNMENT PROVISIONS APPLICABLE TO COUNTIES AND MUNICIPAL CORPORATIONS CHAPTER 67A. CONFLICT OF INTEREST IN ZONING ACTIONS (Current through 2000 General Assembly)

36-67A-3 Disclosure of campaign contributions.

- a) When any applicant for rezoning action has made, within two years immediately preceding the filing of that applicant's application for the rezoning action, campaign contributions aggregating \$250.00 or more to a local government official who will consider the application, it shall be the duty of the applicant to file a disclosure report with the governing authority of the respective local government showing:
  - 1) The name and official position of the local government official to whom the campaign contribution was made; and
  - 2) The dollar amount and description of each campaign contribution made by the applicant to the local government official during the two years immediately preceding the filing of the application for the rezoning action and the date of each such contribution.
- b) The disclosures required by subsection (a) of this Code section shall be filed within ten days after the application for the rezoning action is first filed.
- c) When any opponent of a rezoning action has made, within two years immediately preceding the filing of the rezoning action being opposed, campaign contributions aggregating \$250.00 or more to a local government official of the local government which will consider the application, it shall be the duty of the opponent to file a disclosure with the governing authority respective local government showing:
  - 1) The name and official position of the local government official to whom the campaign contribution was made; and
  - 2) The dollar amount and description of each campaign contribution made by the opponent to the local government official during the two years immediately preceding the filing of the application for the rezoning action and the date of each such contribution.
- d) The disclosure required by subsection ( c) of this Code section shall be filed at least five calendar days prior to the

first hearing by the local government of any of its agencies on the rezoning application.

(Code 1981, 36-67A-3, enacted by Ga. L. 1986, p. 1269, 1; Ga. L. 1991, p. 1365, 1; Ga. L. 1993, p. 91, 36.)

Official Code of Georgia Annotated Copyright 1982 – 2000 State of Georgia.

## Campaign Disclosure Statement

Address: c/o Grubb Properties, 4601 Park Road, Suite 450, Charlotte, NC 28209



### **Community Development**

4800 Ashford Dunwoody Road | Dunwoody, GA 30338 Phone: (678) 382-6800 | Fax: (770) 396-4828

Have you, within the two	years immediately preceding the filing of		
this application, made can	npaign contributions aggregating \$250.00	□ YES IX NO	
	he City of Dunwoody City Council or a	d tes d'ino	
member of the City of Du	nwoody Planning Commission?		
* Applicant / Owner:	Dan Schumacher - EVP, Grubb Management Inc. or	n behalf of PCE Atlanta Office LLC	
	( <u> </u>	abalia	_

If the answer above is yes, please complete the following section:

Date	Government Official	Official Position	Description	Amount
			-	
		*	4	· ·
		*		
		,	-	
	* * *			

# **Campaign Disclosure Statement**



### **Community Development**

4800 Ashford Dunwoody Road | Dunwoody, GA 30338 Phone: (678) 382-6800 | Fax: (770) 396-4828

Have you, within the two years immediately preceding the filing of
this application, made campaign contributions aggregating \$250.00
or more to a member of the City of Dunwoody City Council or a
member of the City of Dunwoody Planning Commission?

O YES TONO


Applicant / C	wner: Da	id C. Kink	Attorney for	Applica	x .		,
Signature:	+ Jeans	C. King		Date:	8	31	7018
Address: 600	Penchtnee	Street, NE	, Suite 3000	Atlant	ه, <i>ز</i>	ن مح	rgia 30308

If the answer above is yes, please complete the following section:

Government Official	Official Position	Description	Amount
·			
	_		,
			1 4
			-
	Government Official	Government Official Official Position	Government Official Official Position Description

### Exhibit A

### Conceptual Site Plan



### Exhibit B

### Conceptual Landscape Plan



### Exhibit C

### Neighbor Communications Summary Report

### Neighbor Communications Summary Report

This summary report is provided in accordance with the City of Dunwoody's requirement that an applicant for a Zoning Amendment or Special Land Use Permit ("SLUP") conducts and documents neighbor communications prior to the submittal of an application for rezoning/SLUP when the subject property of the Zoning Amendment/SLUP application is within 500 feet of property zoned for residential purposes. In the case of the current proposal, property located directly across Perimeter Center East from the Subject Property is within 500 feet and is zoned RM-85 (Multi-Dwelling Residential-85). This property currently is under development as a townhome community. Following is the information required by the City in connection with this neighbor communication effort.

### 1. Efforts to notify neighbors about the proposal.

As noted above, property located within 500 feet of the Subject Property is zoned for residential purposes. As such, the Applicant was required to hold an "Applicant-Initiated Meeting" to provide an opportunity for interested citizens to learn more about the proposal and offer comments and concerns to the Applicant. To accomplish this, the Applicant scheduled the meeting for Tuesday, July 31, 2018. The Applicant then identified all residentially-zoned property within 1,000 feet of the subject property and sent a Letter to the property owner of record for each such parcel inviting them to the meeting. Attachment "C - 1" lists such properties and owners while Attachment "C - 2" provides a copy of the Letter mailed to such individuals on July 11, 2018. As required, a copy of the letter was provided to the Dunwoody Planner. In addition, a Public Notice was placed in the Dunwoody *Crier* newspaper on July 18, 2018 inviting the public at large to the Applicant-Initiated Meeting. A copy of the Public Notice published in the *Crier* is attached as Attachment "C - 3" to this summary report.

### 2. How information about the proposal was shared with neighbors.

The primary way in which information about the proposal was shared was through the Applicant-Initiated meeting held on July 31, 2018 at the Applicant's offices on the subject property. At this meeting, documentation was made available for inspection, including the proposed site plan and landscape plan, as well as projections of conceptual project renderings. Team members were available to share detailed information about the project scope, project phasing, and to answer attendees' questions. While not part of the required neighbor communication process, in addition to the formal Applicant-Initiated Meeting, members of the development team attended a meeting of the Dunwoody Homeowner's Association on August 5, 2018, made a presentation about the proposal, and answered attendees' questions.

### 3. Who was involved in the discussions?

At the Applicant-Initiated Meeting held on July 31, 2018, Applicant representatives included two representatives of the Property Owner/Applicant, two civil engineers working on the project, two of the project's architects, and the project's land use attorney. The meeting was attended by numerous community members and neighbors, including representatives of the Dunwoody Homeowners' Association, an employee of the DeKalb School Board, a member of

the local press, and several interested neighbors and residents. A sign-in sheet indicating the names of those in attendance is attached as Attachment "C - 4" to this summary report.

### 4. Suggestions and concerns raised by neighbors.

Following a presentation by a representative of Grubb Properties at the Applicant-Initiated Meeting, questions were raised about the timing of project implementation, the absence of residential units along the frontage of the parking structure facing the new north-south secondary street ("Deck B"), the absence of physical links between the parking structures and the residential buildings, the scale and mass of the southernmost deck ("Deck D"), and the potential for activating roof areas, in particular, those of the parking decks.

### 5. What specific changes to the proposal were considered and/or made as a result of the communications?

- (a) The Applicant's representative explained that the elimination of the previously proposed rental residential component of the development will require the presale of approximately fifty percent (50%) of the units before a lender is likely to provide financing for that residential building. As such, the timing of project implementation is tied to factors not under the Applicant's control (i.e., market demand and financing institutions) and, unfortunately, no reasonable security can be offered as to a start date as it is not under the Applicant's control. Applicant stated that its goal is to build out the residential component of the Project as expeditiously as possible under existing market conditions.
- (b) Regarding the concerns concerning the proposed elimination of residential units along the frontage of Deck B, the proposal has been modified to add up to eight (8) residential units (townhomes) along this frontage, to be built concurrently with the parking structure. The total number of units requested will remain at 900 units.
- (c) Regarding the concerns expressed about the physical links between the parking structures and the residential buildings they serve, the project's design team has added such connections to accommodate residents.
- (d) Regarding the concerns expressed regarding scale of Deck D, it was explained that the footprint shown is the maximum footprint based on a full buildout of 500,000 square feet of office. Should the envisioned anchor tenant require less square footage, the deck would shrink accordingly. Note that the illustration provided at the meeting was conceptual in nature and indicated the absolute maximum size of the deck whereas, in reality, it should ultimately have a smaller footprint. Much of the final scale and design of the deck will be dependent on the design preferences and parking needs of the future office building tenant, and there are options for reducing this footprint once the needs of the tenant are identified.
- (e) Regarding the activation of roofs, the applicant explained at the meeting that green roofs would not be an option for the residential buildings due to various concerns, including water infiltration. The revised rendering shows the potential for covered parking using solar panels on the parking deck in response to the concern raised.

Balasubramanian Madivanan Chitralekha Madivanan 4487 Village Springs Run Dunwoody, GA 30338 William S. Bulpitt Judith H. Martin 4491 Village Springs Run Dunwoody, GA 30338

Igor Lapayeva Marina Lapayeva 4495 Village Springs Run Dunwoody, GA 30338 Michael Rosen 4017 Townsend Lane Dunwoody, GA 30346

Ajay Rachmalla Swapna Pothedar 4009 Townsend Lane Dunwoody, GA 30346 Shengchun Liu 4013 Townsend Lane Dunwoody, GA 30346

Malcolm Farokh Elavia Manissha Malcolm Elavia 4467 Village Springs Run Dunwoody, GA 30338 Dineshkumar Patel 4481 Village Springs Run Dunwoody, GA 30338

James H. Cowart PO Box 88243 Atlanta, GA 30356

Robert Ledford Lona Ledford 4373 Old Georgetown Trail Dunwoody, GA 30338 Emerald Capital Investments 4060 Peachtree Road NE Atlanta, GA 30319 Dickie L Slack Ladonna Cherie Porter 4516 Timberlake LN Kingsport, TN 37664

Jonathan Waldman Ashley Waldman 4404 Old Georgetown Trail Dunwoody, GA 30338 David R. Jones Jamie Jones 4412 Old Georgetown Trail Dunwoody, GA 30338

Jose A. Lopez-Zeno Nora V. Sandoval 4420 Old Georgetown Trail Atlanta, GA 30338

Katie E. Gangell 4361 Old Georgetown Trail Dunwoody, GA 30338

Aaron Baird Samantha Nowak 4351 Old Georgetown Trail Dunwoody, GA 30338 Shelley Noble 4341 Old Georgetown Trail Dunwoody, GA 30338 Melissa A. Stavropoulos 1463 Old Spring House Lane Dunwoody, GA 30338 Kenneth R. Odom, Jr. Christine S. Odom 1475 Old Spring House Lane Dunwoody, GA 30338

Beverly Mack 1470 Old Spring House Lane Dunwoody, GA 30338 Regina Hauck Hennessy 4362 Congress Court Dunwoody, GA 30338

Judy Rivera Velazquez Roman Modesto 4370 Congress Court Dunwoody, GA 30338 Seth Morris Lindsay Morris 1506 Congress Circle Dunwoody, GA 30338

Shirley M. Thompson 1494 Congress Circle Dunwoody, GA 30338 54 Perimeter Acquisitions LLC 1100 Peachtree Street NE Atlanta, GA 30309

Wednesday, July 11, 2018

### VIA FIRST CLASS U.S. MAIL

Invitation to Community Meeting – Applications for Rezoning and Special Land Use Permits: 41, 47, and 53 Perimeter Center East

Dear Property Owner,

Grubb Properties, the owner of the property referenced above, is preparing an application seeking to rezone the property, which currently contains only office uses and surface parking lots, to allow for its redevelopment as a mixed-use project including office, active street-level uses, and residential uses, along with structured parking and substantial greenspace. The property is currently zoned O-I (Office – Institutional) and the requested zoning will be PC-2 (Perimeter Center, Subarea 2). In addition, we will be requesting approval of two Special Land Use Permits related to the project.

As part of the process, we are holding a community meeting to help inform you about the proposed project, inform ourselves about your interests and concerns regarding the project, provide an opportunity for you to ask questions, and create a forum through which we can begin efforts to resolve any concerns. You have received this invitation because DeKalb County's tax records show you as the owner of residentially-zoned property within 1,000 feet of the property.

The details of the meeting are as follows:

Date:

Tuesday, July 31, 2018

Time:

6:00 p.m. - 7:00 p.m.

Location:

Grubb Properties Atlanta Office

47 Perimeter Center East, Suite 530

Dunwoody, Georgia 30346

Thank you for your time and consideration. I look forward to seeing you on July 31.

Sincerely,

Paul O'Shaughnessy

Senior Associate - Development

Charlotte | Cary | Lexington

4601 Park Road, Suite 450, Charlotte, NC 28209 | 704.372.5616 phone | 704.372.9882 fax | grubbproperties.com

### **UPCOMING** Mark your calendars

Brookhaven Mayor John Ernst's monthly town hall for July will focus on the city of Brookhaven's Zoning Ordinance Rewrite.

The town hall takes place Thursday, July 19, from 6-8 p.m. at Briarwood Recreation Center, 2235 Briarwood Way. The event serves as the fourth public meeting for the Zoning Ordinance Rewrite draft.

The meeting will begin with remarks from Mayor Ernst, and then

**Public Notice** 

Grubb Properties will hold a Community Meeting regarding an

application to rezone property located at 41, 47, and 53 Perime-

ter Center East in the City of Dunwoody from the current O-I

(Office - Institutional) zoning district to the PC-2 (Perimeter

Center, Subarea 2) zoning district for the purposes of redevelop-

ing the property as a mixed-use project including office, street-

level active uses, and residential uses, along with structured

parking and substantial greenspace. Grubb Properties will also

seek approval of two Special Land Use Permits related to the pro-

posed redevelopment project. The meeting will be held from

6:00 - 7:00 p.m. on Tuesday, July 31, 2018, at 47 Perimeter Cen-

ter East, Suite 530, Dunwoody, Georgia 30346.

a presentation by the project managers. The public will have a chance to give input and ask questions about the process.

The purpose of the Zoning Ordinance Rewrite is to provide regulations to implement the land use policies identified in the City's Comprehensive Plan, Character Area Study and other planning and policy documents. The document is the result of months-long work by a steering committee that was comprised

of community residents and business owners appointed by the mayor and city council.

Two meetings to present the draft were previously held in June. In addition to the July 19 evening meeting, an additional meeting will take place earlier that day from 9 to 11 a.m. at City Hall, 4362 Peachtree Road.

The Zoning Ordinance Rewrite draft is now available through the city website and through the project website. Comments can be submitted online by creating an account and annotating the document directly through the consultant's Civic-Comment site.

Join the city of Dunwoody and ABC Easel, on Saturday, July 21, from 10 a.m. to 2 p.m. in creating a special keepsake with some help from your furry friends. Participants will design a beautiful Paw Print Keepsake on mat board using oil pastels, drawing pencils and design tools. Provided: Non-toxic paint, stencils, stamps, colored pencils, oil

pastels, a variety of design tools and mat board. Activities usually take 30 minutes to an hour, so registrants are welcome to come at their leisure during hours.

\$15 - Prior registration via City of Dunwoody Parks and Recreation.

For more information contact: abceasel@gmail.com or 678-478-3002. 4770 North Peachtree Road, Dunwoody, Georgia 30338.

football – youth leagues, basketball – youth leagues, dance - ballet, jazz, tap, and hip-hop, gymnastics – competition teams, boys' gymnastics, tumbling, and cheerleading classes, tennis - league play, private or group lessons, and clinics and aquatics – private and group lessons, as well as the Zaban Sharks year-round swim team.

The Dunwoody Nature Center Summer Concert Series sponsored by the city of Dunwoody last concert will feature Honeyboy and Boots, a melodic strings to folk and blues band.

The concert will be held July 21, from 7-9 p.m., with seating available on a first-come, first-served basis.

For adult concertgoers, the Dunwoody Nature Center will feature a rotating selection of craft beers chosen specifically for the evening's show. We will also have cold waters and other beverages available.

As always, the concerts are free to member families. Admission is \$5 for non-member adults, \$3 for non-member students, and free for children 3 and under. Bring your family and friends and your picnic dinner for a night full of live music, local craft beers, and great times! To view the concert band line up please check the event page. 5343 Roberts Drive, Dunwoody, Georgia 30338

The 2018 Recreational Summer Camp at Pernoshal Park will be held July 23-26, 9 a.m. to 12 p.m. The camp is for players aged 4-12 (players born 2006-2013) and is focused on developing basic ball skills and a love of the game. The players will be split by both age and skill fevel. Cost for the camp is \$100. For more information and to register, please visit www.chiefsfc.org. 4575 North Shallowford Road, Dunwoody, Georgia 30338.

The Marcus Jewish Community Center of Atlanta (MJCCA) announces open registration for all Fall Youth Sports, including soccer, flag football, basketball, dance, gymnastics, tennis, and aquatics, for children from Pre-K to 8th grade. The MJCCA is located at 5342 Till Mill Road, Dunwoody.

To register visit attantajcc.org/youthsports or call 678-812-4060. Fall Youth Sports Include: soccer – youth leagues, flag

A Novel Idea, a monthly literary evening featuring local and regional authors, will return Tuesday, Aug. 7 at Crema Espresso Gourmet with a night of love and romance.

Six romance novelists will discuss their books and read excerpts at the free event from 6:30 to 8:30 p.m. This month's featured authors are KG Fletcher, Iris Ray, Sherrie Morgan, Anna Schachner, Ricki Schultz and Anna Armistead.

Door prizes are awarded throughout the night. Food, beverages, beer and wine are available for purchase.

Typically held on the first Tuesday of each month, the event features a different genre each month, with Scary Stories/Southern Gothic scheuled Sept. 4 and Nonfictio/Memoir on Oct. 2.

For more informatio, call Kathy Florence at 404-680-9604

# DWC Home Tour sets October date

Save the date for the Dunwoody Woman's Club's 46th Annual Dunwoody Home Tour that will be held on Wednesday, Oct. 3, from 9:30 a.m. — 3 p.m.

Oct. 3, from 9:30 a.m. – 3 p.m.

Four outstanding private homes in Dunwoody and nearby Sandy Springs along with the beautiful and historic Donaldson-Bannister Farm will be on this year's home tour.

Tickets will be available beginning August 16 from any member of the Dunwoody Woman's Club and at the following Dunwoody merchants: Blooms of Dunwoody, Camelot Jewelers, Consigning Women, Donaldson-Bannister Farm, Lauderhills Fine Jewelry, LookinGood Hair Design, Piedmont Bank, Southern Comfort Consignments, and Under the Pecan Tree.

Tickets are \$30 in advance and \$35 on the day of the tour. All profits of the Home Tour are used to implement the club's charitable initiatives.

# Because Local Matters Matter



# PARK AT PERIMETER CENTER EAST APPLICANT-INITIATED MEETING SIGN-IN SHEET TUESDAY, JULY 31, 2018

Actie O'Sullivan 3Ravinia Kosullivan Oprefoffice.com  Sue Starton  Robert Ledford)  Robert Litterstein  Robert Litterstein  Robert Litterstein  Dunusing, Gr 30338	Abreme Ninear
--	---------------

# APPLICANT-INITIATED MEETING SIGN-IN SHEET TUESDAY, JULY 31, 2018

ADDRESS/EMAIL	4483 Kellogg Circle Dunnoody, GA 20338 Sellet egmail.com	FROI PELCHINEE DUXLUCERY RA HILANTA CLA 30328 PEDGA/STEANO	david-s-your Odekalbschoologn.org	
NAME	Stre Ellet	ROB HZEXLEY	DAVID YOKE	

Troutman Sanders LLP 600 Peachtree Street NE, Suite 3000 Atlanta, GA 30308-2216

troutman.com



David C. Kirk david.kirk@troutman.com

September 4, 2018

### **VIA HAND DELIVERY**

Mr. John Olson, AICP, Planning Manager Department of Community Development City of Dunwoody 4800 Ashford Dunwoody Road Dunwoody, Georgia 30338

Re: Rezoning Application for 41, 47 & 53 Perimeter Center East ("The Park at Perimeter Center East")

Dear Mr. Olson:

On behalf of the property owner PCE Atlanta Office, LLC, a Delaware limited liability company (the "Owner"), and Grubb Properties (the "Applicant"), I am pleased to provide for review by the City of Dunwoody an application to rezone the above-referenced property (the "Subject Property") from its current O-I (Office-Institutional) zoning classification to the PC-2 (Perimeter Center District, Subarea 2) zoning classification, pursuant to Section 27-87 of the City of Dunwoody Zoning Ordinance (the "Zoning Ordinance"). In addition, because the proposed project is of sufficient scale to warrant a Development of Regional Impact ("DRI") review, I also am submitting under separate cover a Special Land Use Permit ("SLUP") application for the DRI, as required by Section 27-104(f)(2) of the Zoning Ordinance. Finally, in order to create the desired urban character for the project, a SLUP application is included to adjust the "Build-to Zone" for a General Building from 10' - 30' as set forth in the Table contained in Section 27-105(b)(2)b. of the Zoning Ordinance to 0' - 30' to accommodate the desired design. This rezoning and related SLUPs will provide for the redevelopment of the Subject Property, which currently contains three low-rise office buildings and an extensive surface parking field with limited pedestrian amenities, into a vibrant mixed-use development providing an attractive, sustainable, functional and bicycle/pedestrian-friendly environment; a mix of Class A office, residential, and active streetfront uses; along with adequate structured and on-street parking, and including significant associated green space, the centerpiece of which will be a new 2-acre park.

As you know, Grubb Properties submitted a similar application approximately a year ago but withdrew it in light of concerns expressed regarding both the scale of the project and its modest rental housing component. This application both reduces the scale of the proposed project and eliminates the rental housing element, while retaining the many community amenities included as part of the original proposal.

Mr. John Olson, AICP September 4, 2018 Page 2



Included with this letter are a completed Rezoning Application bearing all necessary notarized signatures and affidavits of the Owner and Applicant as well as the following materials required by the City of Dunwoody.

- A Conceptual Site Plan and a preliminary Conceptual Landscape Plan containing all information required by Section 27-87(c)(2) of the City of Dunwoody's Zoning Ordinance, (Exhibit "A");
- A Survey (including a Tree Survey) and Legal Descriptions of the Subject Property (Exhibit "B");
- A Proposed Project Phasing Plan showing the anticipated sequence of Project construction (Exhibit "C");
- A Neighbor Communications Summary Report (Exhibit "D");
- A Completed Environmental Site Analysis Form (Exhibit "E");
- A Pedestrian Circulation Plan (Exhibit "F");
- A Conceptual Project Rendering and Elevation Drawing (Exhibit "G");
- Road Section Drawings (Exhibit "H");
- A Preliminary List of Sustainability Measures Proposed to be Employed by the Project (Exhibit "I");
- A Trip Generation Comparison Memorandum prepared by Kimley-Horn and a letter from Andrew Smith of the Atlanta Regional Commission confirming the DRI Review performed for the previous proposal (DRI #2691) remains valid for the current proposal (Exhibit "J");
- An updated Public School Impact Analysis commissioned by the Applicant and prepared by Bleakly Advisory Group (Exhibit "K"); and
- A check payable to the City of Dunwoody for the rezoning fee of \$2,000, along with the sign fee of \$270.

As is the case with any proposal of this nature, the Owner and Applicant acknowledge changes are likely to be made to the conceptual site plan for the proposed redevelopment, both through interaction with staff, City officials, and the community, as well as from ongoing internal reviews and coordination with other agencies having review authority over various aspects of the redevelopment project.



#### **Description of the Proposed Project**

The proposed project (the "Project") consists of the redevelopment of a 19.4-acre tract that currently contains three multi-story office towers and associated surface parking into a unified and vibrant mixed-use development. Two of the existing buildings, comprising 191,852 square feet of office space, will remain. One existing 92,686 square foot office building eventually will be demolished. New development will consist of a new office building containing up to 500,000 square feet of Class A office space; 4 new residential buildings; along with associated active streetfront space, structured parking (including one parking structure incorporating townhome units along its street frontage), streetscape, landscape, green space, and bicycle/pedestrian improvements. In total, the project is proposed to include up to 900 residential units, all of which will be "for sale" units. As shown in Exhibit "C," the Project will be developed in phases. Elimination of the previously proposed rental residential component of the development will require the presale of approximately fifty percent (50%) of the units in a building before a lender is likely to provide financing for that residential building. As such, the timing of project implementation is tied to factors not under the Applicant's control (i.e., market demand and financing institutions) and, unfortunately, no reasonable security can be offered as to a start date as it is not under the Applicant's control. Once construction begins, it is anticipated Project build-out will be achieved in approximately ten years, depending on the ongoing availability of financing for the residential units and other market conditions.

The Subject Property currently is zoned O-I (Office-Institutional), which places undesirable limitations on site design and development. In order to redevelop the Subject Property in the proposed unified manner and provide the flexibility for the Project to reflect the emerging vision of the Perimeter Center area as a pedestrian-friendly, mixed-use environment with connectivity to other destinations in the area, the Applicant respectfully requests the Subject Property be rezoned to the PC-2 (Perimeter Center District, Subarea 2) zoning classification.

#### **Zoning Map Amendment Review and Approval Criteria**

As set forth in Section 27-335(b) of the Zoning Ordinance, proposed Zoning Map Amendments are evaluated in light of the following review and approval criteria.

## a. Whether the zoning proposal is in conformity with the policy and intent of the comprehensive plan.

The proposed Project conforms to the vision, goals, and intent of the City of Dunwoody's 2015 – 2035 Comprehensive Plan (the "Plan") and, in particular, a number of the Plan's overarching goals and portions of the Plan addressing the Perimeter Center Character Area. The proposed Project supports the vision of the Plan to help make Dunwoody a "dynamic, innovative community, where individuals, families, and businesses can thrive through all stages of life and career" through the creation of a mixed-use, pedestrian-friendly development containing first-class office, residential, and active streetfront space in an attractive, sustainable, walkable environment with easy access to other transportation modes. These elements of the Project support the Plan's overarching goals to "nurture Dunwoody as a place to locate and grow business," to "increase connectivity and enhance transportation options for all forms of travel," and to "maintain a commitment to sustainable practices." The current extensive field of



surface parking on the Subject Property will be eliminated as part of the redevelopment, thus satisfying another stated goal of the Plan, to "transform target redevelopment areas," such as the Perimeter Center area. The residential component, the Project's green space, other Project amenities, and proximity to the Perimeter Center core area will support the Plan's goal of "making aging in place a more achievable reality."

The design of the proposed Project will foster pedestrian and bicycle movements both internally and through the Subject Property to nearby transit, retail, restaurant, and housing opportunities, while providing easily accessible and safe off-street parking for automobile commuters and visitors. As shown in the project renderings attached as Exhibit "G" and as required by the Perimeter Center Overlay District's regulations, the proposed Project also will support the Plan's call for high-quality design and materials. The Plan's vision for the addition of public gathering spaces and green space will be satisfied through the creation of a mix of landscaped and hardscaped plazas, outdoor spaces, as well as new landscaped private streets including bike lanes and multi-use paths within the Project that will provide pedestrian linkages to existing and proposed civic and green space in the surrounding area. The centerpiece of the Project, a 2-acre park space, will offer much-needed green space to occupants of the Project, visitors, and the public at large, thus supporting the goal of the Plan to "expand the City's parks and green space."

In addition to its conformity with the Plan's policy and intent, the proposed Project also satisfies a number of the goals and objectives of the Perimeter Center Livable Centers Initiative Study (the "LCI Study") and updates performed by the City in cooperation with the DeKalb Perimeter Community Improvement District ("DPCID"). The proposed Project will provide internal pedestrian connectivity between the office, residential, and other components of the development. In addition, pedestrian improvements will enhance pedestrian and green space connectivity external to the Project to other nearby developments, the MARTA rail and bus transit system, and the emerging network of parks in the area, including the future "Perimeter Center East Park" located just to the east of the Project.

Replacement of the extensive surface parking lot on the Subject Property with a vibrant, integrated, mixed-use development will stand as a model for retrofitting sites developed using outdated suburban models that favored single-occupant vehicle traffic and ignored the potential benefits of a vibrant pedestrian environment and adequate green space. The proposed Project will provide a sense of place for workers, residents, and visitors to the development through plazas, walkways, multi-use trails, green space, and an active pedestrian environment. Overall, the proposed Project intends to transform the Subject Property from an under-utilized suburban office model to a vibrant urban environment that takes advantage of and enhances both internal and external connections to transit and other nearby developments.

# b. Whether the zoning proposal will permit a use that is suitable in view of the use and development of adjacent and nearby properties.

The zoning proposal will allow for uses that are not only suitable in light of the use and development of adjacent and nearby properties but also compatible with and supportive of the use and development of such properties. Adjacent and nearby properties currently are developed to include primarily a mix of office buildings and multi-family residential buildings. A town home development located directly across Perimeter Center East from the proposed park



space is currently under construction as well. The proposed use of the Subject Property as a high-quality mixed-use development will provide job opportunities for those living in nearby residential developments; recreational opportunities for nearby residents and workers alike; and enhanced pedestrian and bicycle connectivity within the Project itself and to nearby developments and transit services.

# c. Whether the property to be affected by the zoning proposal has a reasonable economic use as currently zoned.

While the Subject Property has some economic use as currently zoned in the O-I classification, such current zoning unnecessarily limits the Owner's and Applicant's ability to create the type of development proposed herein that will support and help achieve the City's goals as expressed in the Plan and benefit the City and its residents as a whole, in addition to the Owner.

# d. Whether the zoning proposal will adversely affect the existing use or usability of adjacent or nearby property.

The zoning proposal will have no adverse impact on adjacent or nearby properties and, in fact, will enhance the use, usability, and value of such properties by allowing for the creation of a high-quality mixed-use development that will provide job opportunities, accessible housing, increased green space, and enhanced pedestrian and bicycle connections to points within the Project, to surrounding developments in the Perimeter Center Character Area, and to nearby transit.

# e. Whether there are other existing or changing conditions affecting the use and development of the property that provide supporting grounds for either approval or disapproval of the zoning proposal.

As the Perimeter Center area has evolved into the premier business location in the Atlanta region, the density of development has increased and a more urban development form has emerged, both through the natural progression of development and through the guiding hand of a regulatory environment that encourages mixed-use development and greater pedestrian connectivity.

In addition, the regulatory environment has evolved, with the City, the DeKalb Perimeter Community Improvement District and stakeholders in the area developing new zoning regulations, including both the PC-2 regulations and the Perimeter Center Overlay District regulations, intended to transform the Perimeter Center area into a vibrant activity center that is livable and pedestrian-friendly. This Project supports the City's goals of attractive building design, enhanced residential and employment opportunities, and active street-level and pedestrian amenities in the Perimeter Center area. The Owner and Applicant respectfully submit the proposed Project is consistent with these regulatory changes and supports the vision such policies and regulations are intended to achieve.



f. Whether the zoning proposal will adversely affect historic buildings, sites, districts, or archeological resources.

There are no known historic buildings, sites, districts or archeological resources on or adjacent to the Subject Property. Accordingly, the zoning proposal will have no adverse effect on any such historic or archeological resources.

g. Whether the zoning proposal will result in a use that will or could cause an excessive or burdensome use of existing streets, transportation facilities, utilities, or schools.

The zoning proposal will not result in a use that overburdens surrounding streets, transportation facilities, utilities, or schools. In connection with the previously submitted application, the impact of the proposed development on surrounding transportation facilities was thoroughly evaluated under the Development of Regional Impact ("DRI") Review process. The results of the DRI Review were previously provided to the City and remain valid, according to the Atlanta Regional Commission (please see Exhibit "J"). Enhancements to the pedestrian and bicycle network provided in connection with the Project will allow workers and visitors alike to walk or bike to and from nearby residential and commercial developments. Utilities such as water, sewer, natural gas, electricity, and telecommunications are available in the area and are believed to have sufficient capacity to serve the proposed development.

With regard to the anticipated impact on area schools, the applicant commissioned an independent analysis of the Project's impact on nearby public schools. A document containing the results of that analysis is attached hereto as Exhibit "K" and reports the conclusion that, among other things, the Project will add only 110 students over a ten-year period and will have a "very substantial net positive fiscal impact" on the DeKalb County school system.

As demonstrated above and through the accompanying documentation, the Applicant respectfully submits the proposed Zoning Map Amendment requested in connection with this Project fully meets the review and approval criteria established by the City. Should you believe any additional information would be helpful to your review of this application, please do not hesitate to let me know and I will work with our team to respond in a timely manner.

#### Conclusion

Accordingly, on behalf of the Applicant and Property Owner, I respectfully request the approval of this request to rezone the Property from its current O-I classification to the proposed PC-2 classification, as well as the approval of the accompanying Special Land Use Permit applications. I appreciate your thoughtful consideration of this request, I would be happy to answer any questions you may have, and I look forward to working with you on this exciting and important redevelopment project.

Yours very truly,

David C. Kirk

Attachments

# **AMENDMENT APPLICATION**



#### **Community Development**

4800 Ashford Dunwoody Road | Dunwoody, GA 30338 Phone: (678) 382-6800 | Fax: (770) 396-4828

Address:Troutman Sanders LLP, 600 Peachtree Street, Suite 3000, Atlanta, GA 30308  Phone:404-885-3415
Address: Troutman Sanders LLP, 600 Peachtree Street, Suite 3000, Atlanta, GA 30308  Phone: 404-885-3415 Fax: 404-962-6794 Email: david.kirk@troutman.com  Pre-application conference date (required): July 31, 2018  * Owner Information: □ Check here if same as applicant  Owner's Name: PCE Atlanta Office, LLC  Owner's Address: c/o Grubb Properties, 4601 Park Road, Suite 450, Charlotte, NC 28209  Phone: 704-372-5616 Fax: N/A Email: poshaughnessy@grubbproperties.com  * Property Information:  Property Address: 41, 47, 53 Perimeter Center East Parcel ID: 18 347 03 010  Current Zoning Classification: O-I  Requested Zoning Classification: PC-2  * Applicant Affidavit:  I hereby certify that to the best of my knowledge, this amendment application form is correct and complete. If additional material
Phone:404-885-3415
Pre-application conference date (required):July 31, 2018  ** Owner Information: □ Check here if same as applicant  Owner's Name:PCE Atlanta Office, LLC  Owner's Address:c/o Grubb Properties, 4601 Park Road, Suite 450, Charlotte, NC 28209  Phone:704-372-5616
★ Owner Information: □ Check here if same as applicant   Owner's Name: PCE Atlanta Office, LLC   Owner's Address: c/o Grubb Properties, 4601 Park Road, Suite 450, Charlotte, NC 28209   Phone: 704-372-5616 Fax: N/A Email: poshaughnessy@grubbproperties.com   ★ Property Information: 18 347 03 010   Property Address: 41, 47, 53 Perimeter Center East Parcel ID: 18 347 03 009   Current Zoning Classification: O-I   Requested Zoning Classification: PC-2   ★ Applicant Affidavit:   I hereby certify that to the best of my knowledge, this amendment application form is correct and complete. If additional material
Owner's Name:
Owner's Address:
Phone: 704-372-5616 Fax: N/A Email: poshaughnessy@grubbproperties.com  ** Property Information:  Property Address: 41, 47, 53 Perimeter Center East Parcel ID: 18 347 03 010  Current Zoning Classification: O-I  Requested Zoning Classification: PC-2  ** Applicant Affidavit:  I hereby certify that to the best of my knowledge, this amendment application form is correct and complete. If additional material
★ Property Information:       18 347 03 010         Property Address:       41, 47, 53 Perimeter Center East       Parcel ID:       18 347 03 009         Current Zoning Classification:       O-I         Requested Zoning Classification:       PC-2         ★ Applicant Affidavit:         I hereby certify that to the best of my knowledge, this amendment application form is correct and complete. If additional material
Property Address: 41, 47, 53 Perimeter Center East Parcel ID: 18 347 03 009
Property Address: 41, 47, 53 Perimeter Center East Parcel ID: 18 347 03 009  Current Zoning Classification: O-I  Requested Zoning Classification: PC-2  Applicant Affidavit:  I hereby certify that to the best of my knowledge, this amendment application form is correct and complete. If additional material
Current Zoning Classification:  Requested Zoning Classification:  PC-2  Applicant Affidavit:  I hereby certify that to the best of my knowledge, this amendment application form is correct and complete. If additional materia
* Applicant Affidavit:  I hereby certify that to the best of my knowledge, this amendment application form is correct and complete. If additional materia
I hereby certify that to the best of my knowledge, this amendment application form is correct and complete. If additional materia
I hereby certify that to the best of my knowledge, this amendment application form is correct and complete. If additional materia
Zoning Ordinance. I certify that I, the applicant (if different), am authorized to act on the owner's behalf, pursuant to this appliand associated actions.
Applicant's Name: David C. Kirk (Attorney for Applicant), Troutman Sanders LLP
Applicant's Signature: Date: 831 2018
<b>★</b> Notary:
Sworn to and subscribed before me this 315t Day of Quart , 20 18  Notary Public Sail H. QCTIN  Signature: A Maximum  My Commission Expires: 3 87 8080  The subscribed before me this 315t Day of Quart    The subs

# Additional Property Owner(s) Notarized Certification



#### **Community Development**

4800 Ashford Dunwoody Road | Dunwoody, GA 30338 Phone: (678) 382-6800 | Fax: (770) 396-4828

I hereby certify that to the best of my knowledge, this amendment form is correct and complete. If additional materials are determined to be necessary, I understand that I am responsible for filing additional materials as specified by the City of Dunwoody Zoning Ordinance. I certify that the applicant(s) (if different) are authorized to act on my behalf, pursuant to this application and associated actions.

Property Owner (	If Applicable):	- X	
Owner Name: PCE	Atlanta Office LLC		
Signature:		Date	: 8/29/18
Address: _ c/o Grubb Pro	perties, 4601 Park Road, Suite 450, Ch		
Phone: 704-372-5616	Fax: N/A	Email: poshaughnessy	y@grubbproperties.com
Sworn to and subscrib	ed before me this 29	Day of Allqust	20 18
Notary Public: Bec	lay C. Alcione	Notary	Alcione Public Programmer Strong County Carolina Expires 2/12/2022
Property Owner (	(If Applicable):		
Owner Name:			
			:
	Fax:		
Sworn to and subscrib	ed before me this	Day of	, 20
Notary Public:			
Property Owner (	(If Applicable):		
Owner Name:			
			: <u> </u>
Address:			
Phone:	Fax:	Email:	
Sworn to and subscrib	ed before me this	Day of	, 20
Notary Public:			



# **Additional Applicant Notarized Certification**

#### **Community Development**

4800 Ashford Dunwoody Road | Dunwoody, GA 30338 Phone: (678) 382-6800 | Fax: (770) 396-4828

I hereby certify that to the best of my knowledge, this application form is correct and complete. If additional materials are determined to be necessary, I understand that I am responsible for filing additional materials as specified by the City of Dunwoody Zoning Ordinance. I certify that I, the applicant (if different), am authorized to act on the owner's behalf, pursuant to this application and associated actions.

	e:
Email:	
Day of	, 20
	)ate:
Day of	, 20
Day of	20
	Email:

#### Campaign Disclosure Ordinance



#### **Community Development**

4800 Ashford Dunwoody Road | Dunwoody, GA 30338 Phone: (678) 382-6800 | Fax: (770) 396-4828

Campaign Disclosure Ordinance

Please read the law and complete the Campaign Disclosure Statement on the following page if you are requesting an amendment.

GA Citation/Title
GA Code 36-67A-3, Disclosure of campaign contributions
\*38069 Code, 36-67A-3

CODE OF GEORGIA TITLE 36. LOCAL GOVERNMENT PROVISIONS APPLICABLE TO COUNTIES AND MUNICIPAL CORPORATIONS CHAPTER 67A. CONFLICT OF INTEREST IN ZONING ACTIONS (Current through 2000 General Assembly)

36-67A-3 Disclosure of campaign contributions.

- a) When any applicant for rezoning action has made, within two years immediately preceding the filing of that applicant's application for the rezoning action, campaign contributions aggregating \$250.00 or more to a local government official who will consider the application, it shall be the duty of the applicant to file a disclosure report with the governing authority of the respective local government showing:
  - 1) The name and official position of the local government official to whom the campaign contribution was made; and
  - 2) The dollar amount and description of each campaign contribution made by the applicant to the local government official during the two years immediately preceding the filing of the application for the rezoning action and the date of each such contribution.
- b) The disclosures required by subsection (a) of this Code section shall be filed within ten days after the application for the rezoning action is first filed.
- c) When any opponent of a rezoning action has made, within two years immediately preceding the filing of the rezoning action being opposed, campaign contributions aggregating \$250.00 or more to a local government official of the local government which will consider the application, it shall be the duty of the opponent to file a disclosure with the governing authority respective local government showing:
  - 1) The name and official position of the local government official to whom the campaign contribution was made; and
  - 2) The dollar amount and description of each campaign contribution made by the opponent to the local government official during the two years immediately preceding the filing of the application for the rezoning action and the date of each such contribution.
- d) The disclosure required by subsection ( c) of this Code section shall be filed at least five calendar days prior to the

first hearing by the local government of any of its agencies on the rezoning application.

(Code 1981, 36-67A-3, enacted by Ga. L. 1986, p. 1269, 1; Ga. L. 1991, p. 1365, 1; Ga. L. 1993, p. 91, 36.)

Official Code of Georgia Annotated Copyright 1982 - 2000 State of Georgia.

# Campaign Disclosure Statement

Applicant / Qwner:

Signature:

Address:



#### **Community Development**

4800 Ashford Dunwoody Road | Dunwoody, GA 30338 Phone: (678) 382-6800 | Fax: (770) 396-4828

Have you, within the two years immediately preceding the filing of
this application, made campaign contributions aggregating \$250.00
or more to a member of the City of Dunwoody City Council or a
member of the City of Dunwoody Planning Commission?

c/o Grubb Properties, 4601 Park Road, Suite 450, Charlotte, NC 28209

□ YES NO

Date:

	If the answer abo	ove is yes, please complete the	following section:	
Date	Government Official	Official Position	Description	Amount
				%
				-
				****

Dan Schumacher, on behalf of PCE Atlanta Office, LLC

# Campaign Disclosure Statement



#### **Community Development**

4800 Ashford Dunwoody Road | Dunwoody, GA 30338 Phone: (678) 382-6800 | Fax: (770) 396-4828

Have you, within the two years immediately preceding the filing of
this application, made campaign contributions aggregating \$250.00
or more to a member of the City of Dunwoody City Council or a
member of the City of Dunwoody Planning Commission?

TYES NO

* Applicant	/ Owner:	David 1	C. Kirk	Attorne	ry for	Ace	licant	
Signature:	Du	JC. K	ili	•		Date:_	8/31/	2018
Address: 600	Peacht.	nee Street	NE, S.	1te 300	00, A	Hanta	L, George	in 30308

If the answer above is yes, please complete the following section:

Date	Government Official	Official Position	Description	Amount
		74.81.		
			**	
			-	
	· · · · · · · · · · · · · · · · · · ·			
1				

# Thresholds for Additional Studies, Reports, & Forms



#### **Community Development**

4800 Ashford Dunwoody Road | Dunwoody, GA 30338 Phone: (678) 382-6800 | Fax: (770) 396-4828

**Traffic Impact Study:** When a project equals or exceeds the thresholds listed below, a Traffic Impact Study must be submitted. The Traffic Impact Study shall be prepared by a qualified traffic engineer or transportation planner in accordance with professional practices.

Th	resholds for Traffic Impact Study
Use	Size
Single family residential	500 units
Multi-family residential	700 units
Office	300,000 square feet
Hospital	375 beds
Commercial	175,000 square feet
Hotel / Motel	600 rooms
Industrial	500,000 square feet
Any mixed-use development that exceeds 500	peak hours trips as based on the standards of the Institute of Transportation
Engineers (ITE) Handbook.	•

**Development of Regional Impact (DRI):** The Department of Community Affairs (DCA) has formulated development thresholds as listed on the next page. When a development meets or exceeds the thresholds, the Atlanta Regional Commission (ARC) and the Georgia Regional Transportation Authority (GRTA) shall review the project concurrently. Applicants shall first file the rezoning/use permit request with the City of Dunwoody. After the ARC/GRTA findings are complete, the rezoning/use permit request will be placed on the next available appropriate agenda. It is the applicant's responsibility to contact and follow all ARC and GRTA review procedures. For details, contact the ARC at <a href="www.georgiaplanning.com/planners/dri/">www.georgiaplanning.com/planners/dri/</a> and GRTA at <a href="www.grta.org/dri/home/htm">www.grta.org/dri/home/htm</a> or at 404-463-3000.

Develop	ment of Regional Impact – Tiers and Development Thresholds
Type of Development	Metropolitan Region
Office	Greater than 400,000 square feet
Commercial	Greater than 300,000 square feet
Wholesale & Distribution	Greater than 500,000 square feet
Hospitals and Health Care Facilities	Greater than 300 new beds; or generating more than 375 peak hour vehicle trips per day
Housing	Greater than 400 new lots or units
Industrial	Greater than 500,000 gross square feet; or employing more than 1,600 workers; or covering more than 400 acres
Hotel	Greater than 400 rooms
Mixed Use	Gross square feet greater than 400,000 (with residential units calculated at 1,800 sq. ft. per unit toward the total gross sq. ft.); or covering more than 120 acres; or if any of the individual uses meet or exceed a threshold as identified herein
Airports	All new airports, runways and runway extensions
Attractions and Recreational Facilities	Greater than 1,500 parking spaces or a seating capacity of more than 6,000
Post Secondary Schools	New school with a capacity of more than 2,400 students; or expansion by at least 25% of capacity
Waste Handling Facilities	New facility or expansion of use of existing facility by 50% or more
Quarries, Asphalt and Cement Plants	New facility or expansion of existing facility by 50%
Wastewater Treatment Facilities	New facility or expansion of existing facility by 50%
Petroleum Storage Facilities	Storage greater than 50,000 barrels if within 1,000 feet of any water supply; otherwise storage capacity greater than 200,000 barrels
Water Supply Intakes/Reservoirs	New facilities
Intermodal Terminals	New facilities
Truck Stops	A new facility with more than three diesel fuel pumps; or containing a half acre of truck parking or 10 truck parking spaces
Any other development types not identified above (includes parking facilities)	1,000 parking spaces

**Environmental Impact Report:** Projects having any appreciable impact on the environment --either on site or in the region-- as a result of this proposed action may be required to submit an Environmental Impact Report detailing the impact as a result of the proposed project, and the attenuation measures (Erosion/Sediment Control Plan, water quality devices, noise & lighting barricades, etc.) proposed.

# **Environmental Site Analysis (ESA) Form**



#### **Community Development**

4800 Ashford Dunwoody Road | Dunwoody, GA 30338 Phone: (678) 382-6800 | Fax: (770) 396-4828

Analyze the impact of the proposed rezoning and provide a written point-by-point response to Points 1 through 3:

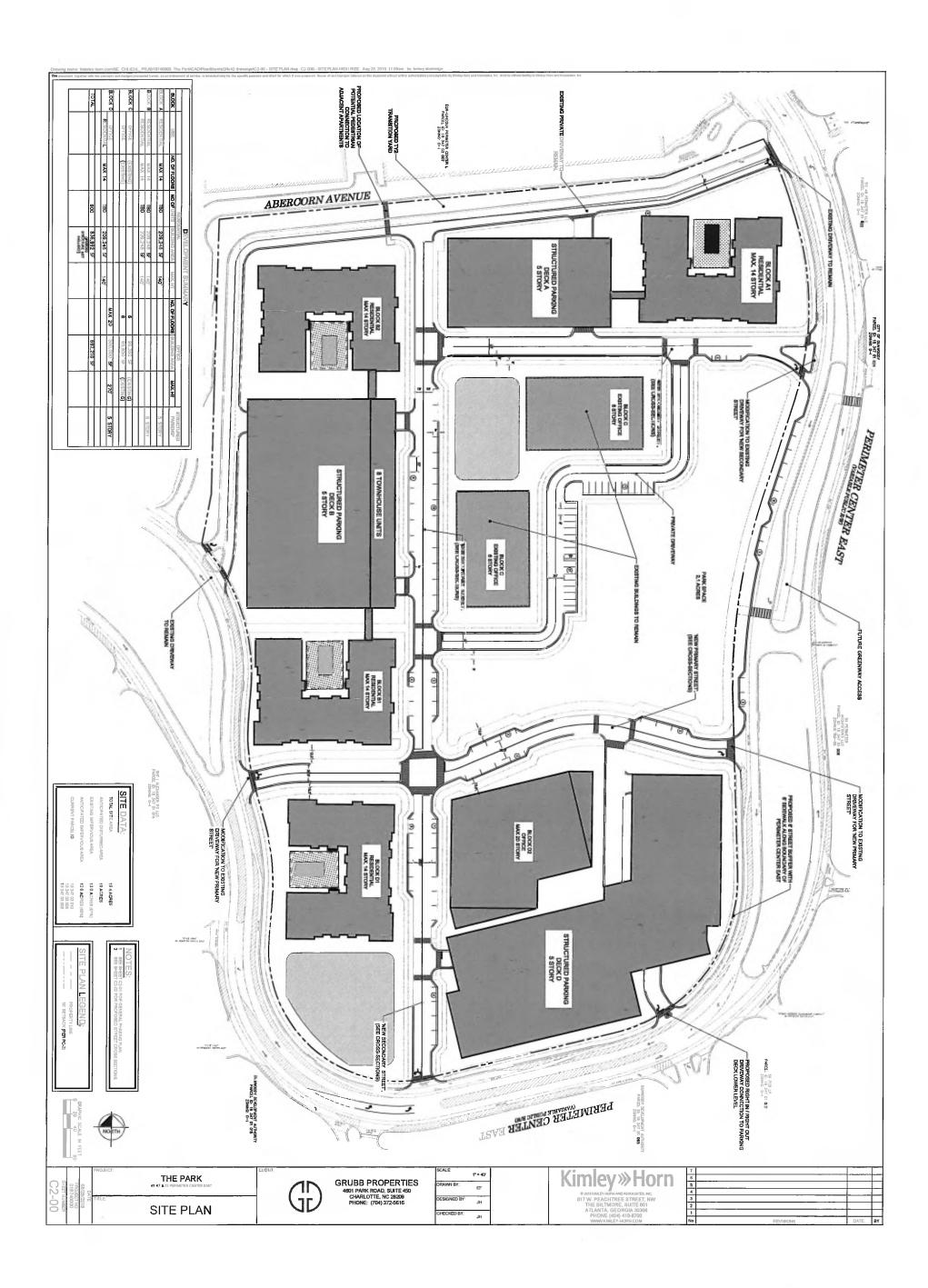
1. <u>CONFORMANCE WITH THE COMPREHENSIVE PLAN</u>. Describe the proposed project and the existing environmental conditions on the site. Describe adjacent properties. Include a site plan that depicts the proposed project.

Describe how the project conforms to the Comprehensive Land Use Plan. Include the portion of the Comprehensive Plan Land Use Map which supports the project's conformity to the Plan. Evaluate the proposed project with respect to the land use suggestion of the Comprehensive Plan as well as any pertinent Plan policies.

- 2. **ENVIRONMENTAL IMPACTS OF THE PROPOSED PROJECT**. For each environmental site feature listed below, indicate the presence or absence of that feature on the property. Describe how the proposed project may encroach or adversely affect an environmental site feature. Information on environmental site features may be obtained from the indicated source(s).
  - a. Wetlands
    - U. S. Fish and Wildlife Service, National Wetlands Inventory (http://wetlands.fws.gov/downloads.htm)
    - Georgia Geologic Survey (404-656-3214)
    - Field observation and subsequent wetlands delineation/survey if applicable
  - b. Floodplain
    - Federal Emergency Management Agency (<a href="http://www.fema.org">http://www.fema.org</a>)
    - Field observation and verification
  - c. Streams/stream buffers
    - Field observation and verification
  - d. Slopes exceeding 25 percent over a 10-foot rise in elevation
    - United States Geologic Survey Topographic Quadrangle Map
    - Field observation and verification
  - e. Vegetation
    - United States Department of Agriculture, Nature Resource Conservation Service
      - Field observation
  - f. Wildlife Species (including fish)
    - United States Fish and Wildlife Service
    - Georgia Department of Natural Services, Wildlife Resources Division, Natural Heritage Program
    - Field observation
  - g. Archeological/Historical Sites
    - Historic Resources Survey
    - Georgia Department of Natural Resources, Historic Preservation Division
    - Field observation and verification
- 3. **PROJECT IMPLEMENTATION MEASURES**. Describe how the project implements each of the measures listed below as applicable. Indicate specific implementation measures required to protect environmental site feature(s) that may be impacted.
  - a. Protection of environmentally sensitive areas, i.e., floodplain, slopes exceeding 25 percent, river corridors.
  - b. Protection of water quality
  - c. Minimization of negative impacts on existing infrastructure
  - d. Minimization on archeological/historically significant areas
  - e. Minimization of negative impacts on environmentally stressed communities where environmentally stressed communities are defined as communities exposed to a minimum of two environmentally adverse conditions resulting from public and private municipal (e.g., solid waste and wastewater treatment facilities, utilities, airports, and railroads) and industrial (e.g., landfills, quarries and manufacturing facilities) uses.
  - f. Creation and preservation of green space and open space
  - g. Protection of citizens from the negative impacts of noise and lighting
  - h. Protection of parks and recreational green space
  - i. Minimization of impacts to wildlife habitats

## Exhibit A

Conceptual Site Plan and Conceptual Landscape Plan





## Exhibit B

Survey (including Tree Survey) and Legal Descriptions Tract 1 Building 41

ALL THAT TRACT or parcel of land lying and being in Land Lot 347 of the 18th District of DeKalb County, Georgia and being more particularly described as follows:

COMMENCING at a point the intersection formed by the Southerly right of way of the North leg of Perimeter Center East (variable right of way) and the Easterly right of way of Ashford-Dunwoody Road (120 foot right of way);

Thence proceed Easterly and Southeasterly along the Southerly and Southwesterly right of way of the North leg of Perimeter Center East (variable right of way) for a distance of 2112.32 feet to 1/2" rebar found and the true POINT OF BEGINNING of the parcel herein described;

Thence by the next four courses continuing along said Perimeter Center East right-of-way line, on a curve to the right having a radius of 369.327 feet on arc distance of 85.90 feet (said arc having a chord distance of 85.71 feet on a bearing of South 24 degrees 25 minutes 45 seconds East and a central angle of 13 degrees 19 minutes 36 seconds) to on iron pin set;

Thence South 17 degrees 45 minutes 58 seconds East a distance of 33.01 feet to an Iron pin set: Thence on a curve to the right having a radius of 417.658 feet on arc distance of 255.10 feet (said arc having a chord distance of 251.15 feet on a bearing of South 00 degrees 19 minutes 08 seconds East and a central angle of 34 degrees 59 minutes 42 seconds) to a 1/2" rebar found;

Thence South 17 degrees 13 minutes 42 seconds West a distance of 91.97 feet to a 1/26 rebar found at the northeasterly comer of lands now or formerly of RB 41/47 PCE LLC;

Thence by the next five courses along said RB 41/47 PCE LLC lands, South 88 degrees 51 minutes 29 seconds West a distance of 463.26 feet to an iron pin set;

Thence North 01 degrees 09 minutes 30 seconds West a distance of 79.45 feet to a MAG nail found; Thence South 89 degrees 00 minutes 27 seconds West a distance of 88.51 feet to a MAG nail found; Thence North 00 degrees 59 minutes 59 seconds West a distance of 30.49 feet to a MAG nail found; Thence South 88 degrees 59 minutes 04 seconds West a distance of 218.65 feet to a 1/2" rebar found on the easterly line of lands now or formerly of EQR-Lincoln Perimeter Center LLC:

Thence by the next three courses along said EQR-Lincoln Perimeter Center LLC lands, North 00 degrees 55 minutes 02 seconds East a distance of 235.31 feet to a 1/2" rebar found; Thence North 84 degrees 05 minutes 32 seconds East a distance of 614.68 feet to a 1/2M rebar found Thence North 68 degrees 20 minutes 27 seconds East a distance of 148.01 feet to the POINT OF BEGINNING and containing within said bounds 6.3226 acres of land,

Being the same property conveyed to RB 41/47 OCE LLC, a Delaware limited liability company, by Limited Warranty Deed from GA-Perimeter Center LLC, a Delaware limited liability company, of record in Deed Book 19631, Page 67, Clerk of Superior Court for DeKalb County, Georgia, dated February 2, 2007.

Tract 2 Building 47

ALL THAT TRACT or parcel of land lying and being in Land Lot 347 of the 18th District of DeKalb County, Georgia and being more particularly described as follows:

COMMENCING at a point the intersection formed by the Southerly right of way of the North leg of Perimeter Center East (variable right of way) and the Easterly right of way of Ashford-Dunwoody Road (120 foot right of way);

Thence proceed Easterly, Southeasterly and Southerly along the Southerly, Southwesterly and Westerly right of way of the North leg of Perimeter Center East (variable right of way) for a distance of 2578.29 feet to a 1/2" iron pin found and the true POINT OF BEGINNING of the parcel herein described; Thence by the next three courses along said Perimeter Center East (North Leg) right-of-way line, South 17 degrees 13 minutes 42 seconds West a distance of 52.80 feet to an iron pin set;

Thence on a curve to the left having a radius of 840.02 feet an arc distance of 286.33 feet (said arc having a chord distance of 284.95 feet on a bearing of South 07 degrees 23 minutes 18 seconds West and a central angle of 19 degrees 31 minutes 48 seconds) to an iron pin set;

Thence South 02 degrees 18 minutes 06 seconds East a distance of 30.44 feet to a 1/2~iron pin found at the northeasterly comer of lands now or formerly of RB 53 PCE LLC;

Thence by the next three courses along said RB 53 PCE LLC lands, North B3 degrees 48 minutes 23 seconds West a distance of 233.25 feet to a 1/2" iron pin found:

Thence South 65 degrees 15 minutes 46 seconds West a distance of 138.50 feet to a 1jt iron pin found; Thence North 89 degrees 18 minutes 26 seconds West a distance of 311.45 feet to a 1/2" iron pin found on the easterly right-of-way line of Perimeter Center East (South Leg) point;

Thence by the next three courses along said Perimeter Center East (South Leg) right-of-way line, on a curve to the right having a radius of 263.31 feet an arc distance of 29.31 feet (said arc having a chord distance of 29.29 feet on a bearing of North 00 degrees 35 minutes 14 seconds East and a central angle of 6 degrees 22 minutes 40 seconds) to an iron pin set; Thence North 03 degrees 46 minutes 34 seconds East a distance of 44.40 feet to on iron pin set;

Thence on a curve to the left having a radius of 271.593 feet an arc distance of 217.93 feet (said arc having a chord distance of 212.13 feet on a bearing of North 19 degrees 12 minutes 40 seconds West and a central angle of 45 degrees 58 minutes 32 seconds) to a 1/2" iron pin found at the southeasterly corner of lands now or formerly of EQR-Lincoln Perimeter Center LLC;

Thence by the next two courses along said EQR-Lincoln Perimeter Center LLC lands, North 09 degrees 57 minutes 20 seconds East a distance of 69.42 feet to a 1/2" iron pin found;

Thence North 00 degrees 55 minutes 02 seconds East a distance of 145.47 feet to a 1/2" iron pin found at the southwesterly corner of lands now or formerly of RB 41/4-7 PCE LLC;

Thence by the next five courses along said RB 4- 1/4-7 PCE LLC lands, Thence North 88 degrees 59 minutes 04 seconds East a distance of 218.65 feet to a MAG nail found;

Thence South 00 degrees 59 minutes 59 seconds East a distance of 30.49 feet to a MAG nail found; Thence North 89 degrees 00 minutes 27 seconds East a distance of 88.51 feet to a MAG nail found; Thence South 01 degrees 09 minutes 30 seconds East a distance of 79.45 feet to an iron pin set: Thence North 88 degrees 51 minutes 29 seconds East a distance: of 463.26 feet to the POINT OF BEGINNING and containing within said bounds 6.7752 acres of land.

Being the same property conveyed to RB 41/47 OCE LLC, a Delaware limited liability company, by Limited Warranty Deed from GA-Perimeter Center LLC, a Delaware limited liability company, of record in Deed Book 19631, Page 79, Clerk of Superior Court for DeKalb County, Georgia, dated February 2, 2007.

Tract 3
Building 53

All that tract or parcel of land lying and being in Land Lot 347 of the 18th District of DeKalb County, Georgia and being more particularly described as follows:

COMMENCING at a point on the intersection formed by the Southerly right of way of the North leg of Perimeter Center East (variable right of way) and the Easterly right of way of Ashford-Dunwoody Road (120 foot right of way);

Thence proceed Easterly, Southeasterly and Southerly along the Southerly, Southwesterly and Westerly right of way of the North leg of Perimeter Center East (variable right of way) for a distance of 2947.86 feet to a 1/2" iron pin found and the true POINT OF BEGINNING of the parcel herein described; Thence by the next eight courses along said Perimeter Center East right-of-way line. South 02 degrees 18 minutes 06 seconds East a distance of 205.42 feet to an iron pin set;

Thence on a curve to the right having a radius of 220.76 feet on arc distance of 301.17 feet (said arc having a chord distance of 278.35 feet on a bearing of South 36 degrees 46 minutes 52 seconds West and a central angle of 78 degrees 09 minutes 55 seconds) to an iron pin set:

Thence South 75 degrees 51 minutes 54 seconds West a distance of 261.71 feet to a PK nail set; Thence on a curve to the right having a radius of 180.32 feet an arc distance of 340.69 feet (said arc having a chord distance of 292.23 feet on a bearing of North 50 degrees 00 minutes 36 seconds West and a central angle of 108 degrees 15 minutes 01 seconds) to an iron pin set;

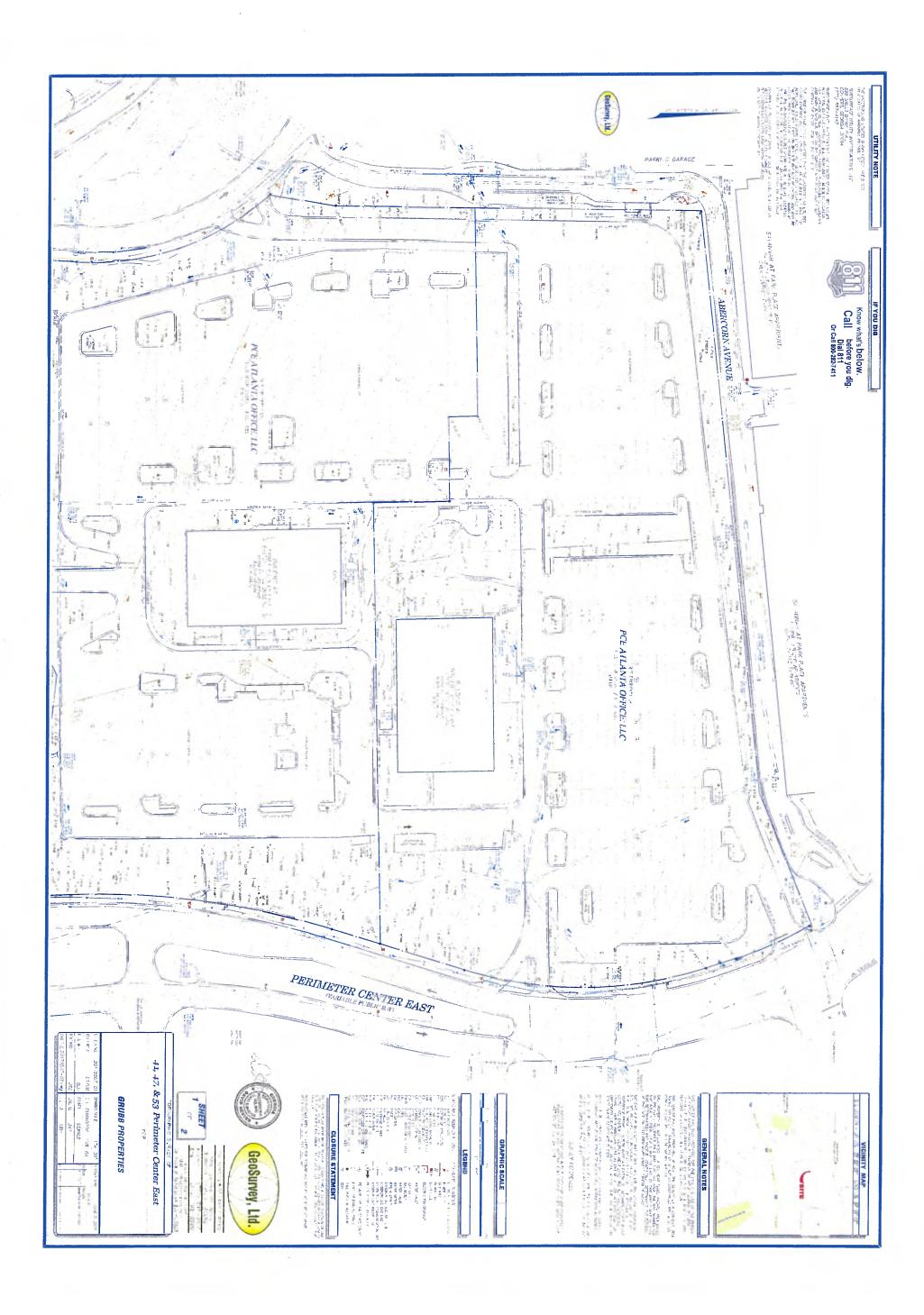
Thence North 04 degrees 06 minutes 54 seconds East a distance of 52.47 feet to on iron pin set; Thence on a curve to the left having a radius of 309.42 feet an arc distance of 108.01 feet (said arc having a chord distance of 107.46 feet on a bearing of North 05 degrees 53 minutes 06 seconds West and a central angle of 20 degrees 00 minutes 01 seconds) to an iron pin set;

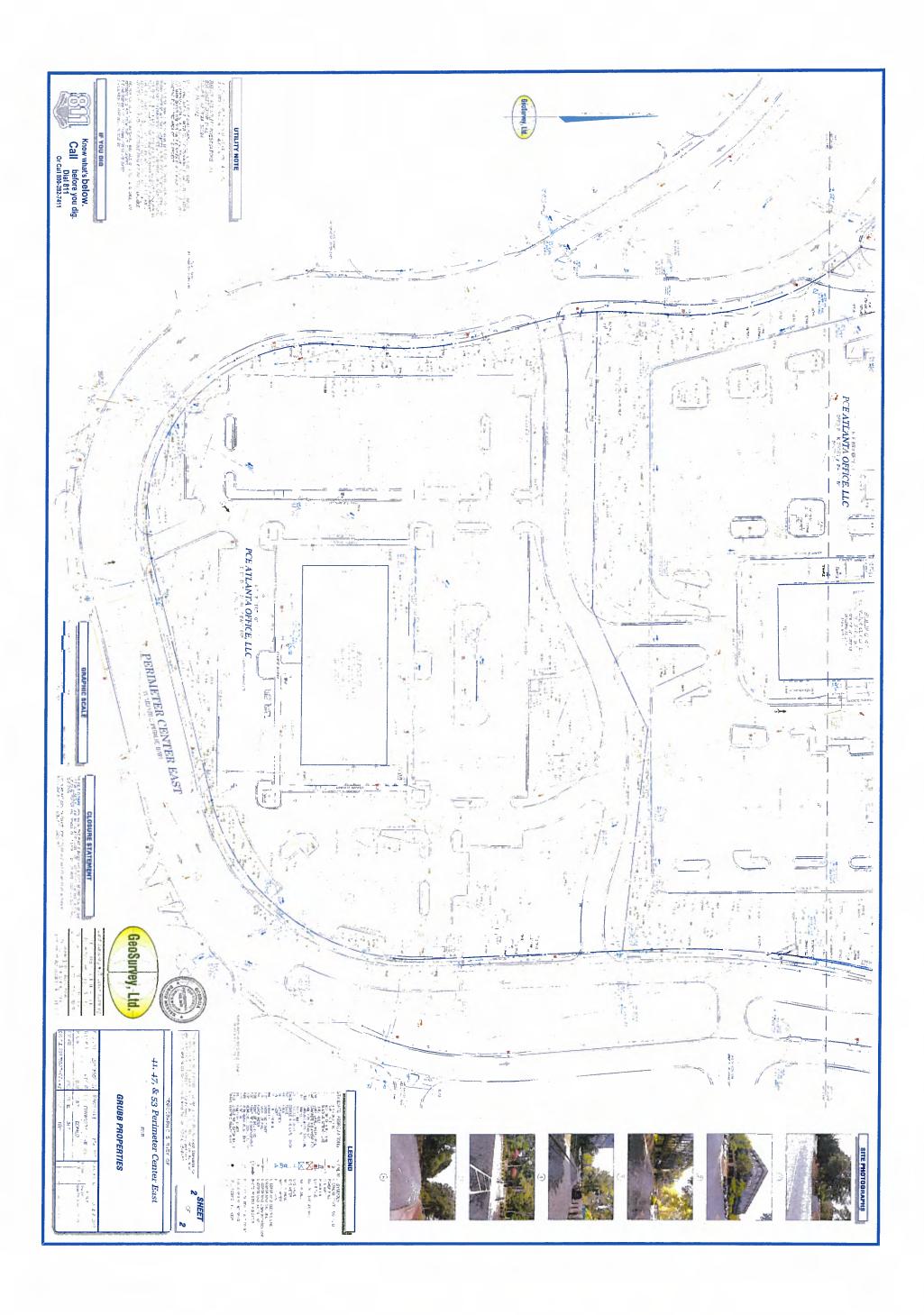
Thence North 15 degrees 54 minutes 06 seconds West a distance of 58.08 feet to a PK nail set; Thence on a curve to the right having a radius of 263.31 feet an arc distance of 61.12 feet (said arc having a chord distance of 60.98 feet on a bearing of North 09 degrees 15 minutes 06 seconds West and a central angle of 13 degrees 17 minutes 59 seconds) to a 1/2" rebar found at the southwesterly corner of lands now or formerly of RB 41/47 PCE LLC;

Thence by the next three courses along said RB 41/47 PCE LLC lands, South 89 degrees 18 minutes 26 seconds East a distance of 311.45 feet to a 1/2"rebar found;

Thence North 65 degrees 15 minutes 46 seconds East a distance of 138.50 feet to a 1/2"rebar found; Thence South 83 degrees 48 minutes 23 seconds East a distance of 233.25 feet to the POINT OF BEGINNING and containing within said bounds 6.3976 acres of land.

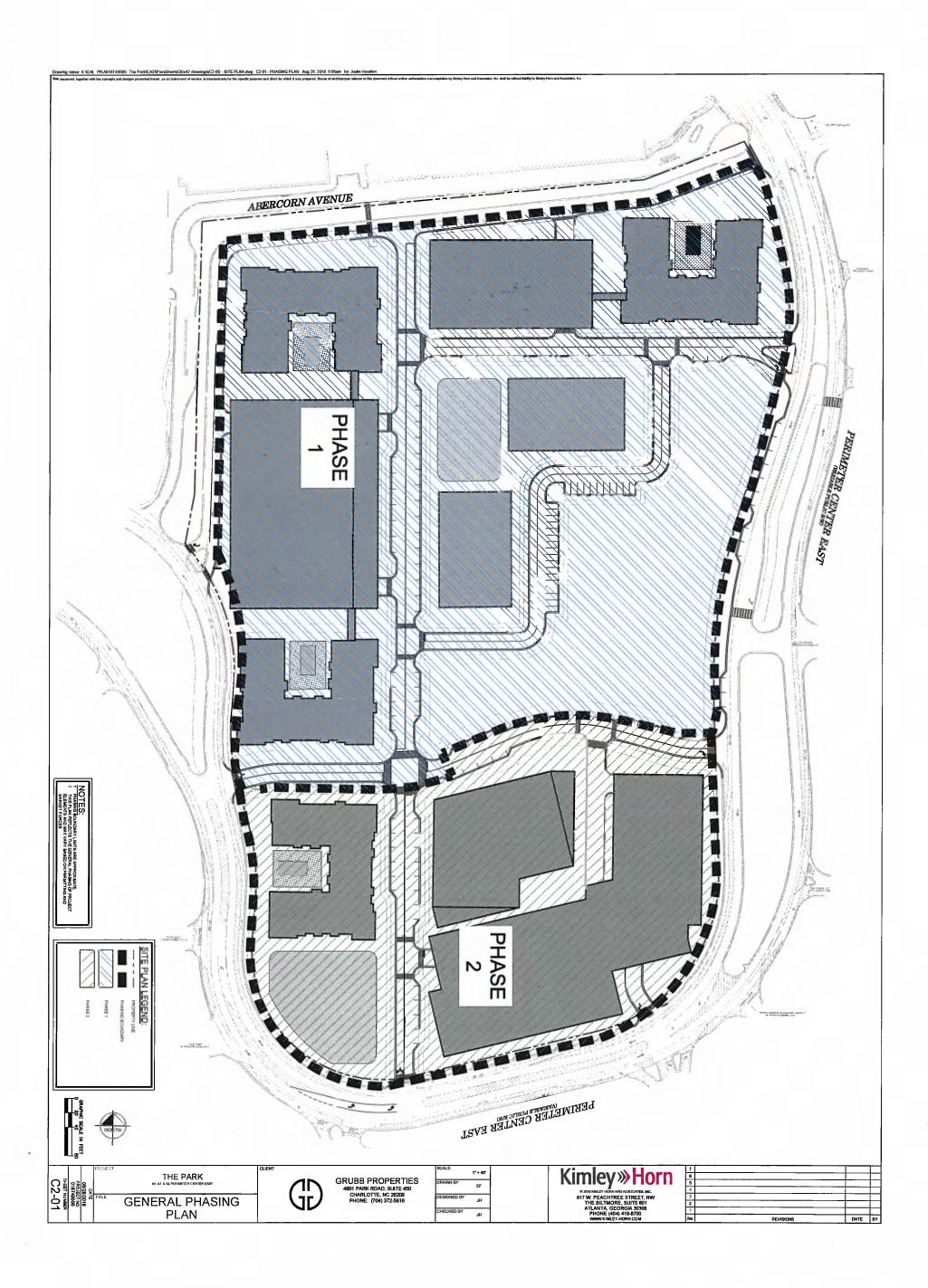
Being the same property conveyed to RB 53 OCH LLC, a Delaware limited liability company, by Limited Warranty Deed from GA-Perimeter Center LLC, a Delaware limited liability company, of record in Deed Book 19631, Page 153, Clerk of Superior Court for DeKalb County, Georgia records, dated February 2, 2007.





# Exhibit C

# Proposed Phasing Plan



## Exhibit D

# Neighbor Communications Summary Report

#### Neighbor Communications Summary Report

This summary report is provided in accordance with the City of Dunwoody's requirement that an applicant for a Zoning Amendment or Special Land Use Permit ("SLUP") conducts and documents neighbor communications prior to the submittal of an application for rezoning/SLUP when the subject property of the Zoning Amendment/SLUP application is within 500 feet of property zoned for residential purposes. In the case of the current proposal, property located directly across Perimeter Center East from the Subject Property is within 500 feet and is zoned RM-85 (Multi-Dwelling Residential-85). This property currently is under development as a townhome community. Following is the information required by the City in connection with this neighbor communication effort.

#### 1. Efforts to notify neighbors about the proposal.

As noted above, property located within 500 feet of the Subject Property is zoned for residential purposes. As such, the Applicant was required to hold an "Applicant-Initiated Meeting" to provide an opportunity for interested citizens to learn more about the proposal and offer comments and concerns to the Applicant. To accomplish this, the Applicant scheduled the meeting for Tuesday, July 31, 2018. The Applicant then identified all residentially-zoned property within 1,000 feet of the subject property and sent a Letter to the property owner of record for each such parcel inviting them to the meeting. Attachment "D - 1" lists such properties and owners while Attachment "D - 2" provides a copy of the Letter mailed to such individuals on July 11, 2018. As required, a copy of the letter was provided to the Dunwoody Planner. In addition, a Public Notice was placed in the Dunwoody *Crier* newspaper on July 18, 2018 inviting the public at large to the Applicant-Initiated Meeting. A copy of the Public Notice published in the *Crier* is attached as Attachment "D - 3" to this summary report.

#### 2. How information about the proposal was shared with neighbors.

The primary way in which information about the proposal was shared was through the Applicant-Initiated meeting held on July 31, 2018 at the Applicant's offices on the subject property. At this meeting, documentation was made available for inspection, including the proposed site plan and landscape plan, as well as projections of conceptual project renderings. Team members were available to share detailed information about the project scope, project phasing, and to answer attendees' questions. While not part of the required neighbor communication process, in addition to the formal Applicant-Initiated Meeting, members of the development team attended a meeting of the Dunwoody Homeowner's Association on August 5, 2018, made a presentation about the proposal, and answered attendees' questions.

#### 3. Who was involved in the discussions?

At the Applicant-Initiated Meeting held on July 31, 2018, Applicant representatives included two representatives of the Property Owner/Applicant, two civil engineers working on the project, two of the project's architects, and the project's land use attorney. The meeting was attended by numerous community members and neighbors, including representatives of the Dunwoody Homeowners' Association, an employee of the DeKalb School Board, a member of

the local press, and several interested neighbors and residents. A sign-in sheet indicating the names of those in attendance is attached as Attachment "D - 4" to this summary report.

#### 4. Suggestions and concerns raised by neighbors.

Following a presentation by a representative of Grubb Properties at the Applicant-Initiated Meeting, questions were raised about the timing of project implementation, the absence of residential units along the frontage of the parking structure facing the new north-south secondary street ("Deck B"), the absence of physical links between the parking structures and the residential buildings, the scale and mass of the southernmost deck ("Deck D"), and the potential for activating roof areas, in particular, those of the parking decks.

# 5. What specific changes to the proposal were considered and/or made as a result of the communications?

- (a) The Applicant's representative explained that the elimination of the previously proposed rental residential component of the development will require the presale of approximately fifty percent (50%) of the units before a lender is likely to provide financing for that residential building. As such, the timing of project implementation is tied to factors not under the Applicant's control (i.e., market demand and financing institutions) and, unfortunately, no reasonable security can be offered as to a start date as it is not under the Applicant's control. Applicant stated that its goal is to build out the residential component of the Project as expeditiously as possible under existing market conditions.
- (b) Regarding the concerns concerning the proposed elimination of residential units along the frontage of Deck B, the proposal has been modified to add up to eight (8) residential units (townhomes) along this frontage, to be built concurrently with the parking structure. The total number of units requested will remain at 900 units.
- (c) Regarding the concerns expressed about the physical links between the parking structures and the residential buildings they serve, the project's design team has added such connections to accommodate residents.
- (d) Regarding the concerns expressed regarding scale of Deck D, it was explained that the footprint shown is the maximum footprint based on a full buildout of 500,000 square feet of office. Should the envisioned anchor tenant require less square footage, the deck would shrink accordingly. Note that the illustration provided at the meeting was conceptual in nature and indicated the absolute maximum size of the deck whereas, in reality, it should ultimately have a smaller footprint. Much of the final scale and design of the deck will be dependent on the design preferences and parking needs of the future office building tenant, and there are options for reducing this footprint once the needs of the tenant are identified.
- (e) Regarding the activation of roofs, the applicant explained at the meeting that green roofs would not be an option for the residential buildings due to various concerns, including water infiltration. The revised rendering shows the potential for covered parking using solar panels on the parking deck in response to the concern raised.

### Attachment D-1

Balasubramanian Madivanan Chitralekha Madivanan 4487 Village Springs Run Dunwoody, GA 30338

Igor Lapayeva Marina Lapayeva 4495 Village Springs Run

Dunwoody, GA 30338

Ajay Rachmalla Swapna Pothedar 4009 Townsend Lane Dunwoody, GA 30346

Malcolm Farokh Elavia Manissha Malcolm Elavia 4467 Village Springs Run Dunwoody, GA 30338

James H. Cowart PO Box 88243 Atlanta, GA 30356 William S. Bulpitt Judith H. Martin 4491 Village Springs Run Dunwoody, GA 30338

Michael Rosen 4017 Townsend Lane Dunwoody, GA 30346

Shengchun Liu 4013 Townsend Lane Dunwoody, GA 30346

Dineshkumar Patel 4481 Village Springs Run Dunwoody, GA 30338

Robert Ledford Lona Ledford 4373 Old Georgetown Trail Dunwoody, GA 30338 Emerald Capital Investments 4060 Peachtree Road NE Atlanta, GA 30319 Dickie L Slack Ladonna Cherie Porter 4516 Timberlake LN Kingsport, TN 37664

Jonathan Waldman Ashley Waldman 4404 Old Georgetown Trail Dunwoody, GA 30338 David R. Jones Jamie Jones 4412 Old Georgetown Trail Dunwoody, GA 30338

Jose A. Lopez-Zeno Nora V. Sandoval 4420 Old Georgetown Trail Atlanta, GA 30338 Katie E. Gangell 4361 Old Georgetown Trail Dunwoody, GA 30338

Aaron Baird Samantha Nowak 4351 Old Georgetown Trail Dunwoody, GA 30338

Shelley Noble 4341 Old Georgetown Trail Dunwoody, GA 30338 Melissa A. Stavropoulos 1463 Old Spring House Lane Dunwoody, GA 30338 Kenneth R. Odom, Jr. Christine S. Odom 1475 Old Spring House Lane Dunwoody, GA 30338

Beverly Mack 1470 Old Spring House Lane Dunwoody, GA 30338 Regina Hauck Hennessy 4362 Congress Court Dunwoody, GA 30338

Judy Rivera Velazquez Roman Modesto 4370 Congress Court Dunwoody, GA 30338 Seth Morris Lindsay Morris 1506 Congress Circle Dunwoody, GA 30338

Shirley M. Thompson 1494 Congress Circle Dunwoody, GA 30338 54 Perimeter Acquisitions LLC 1100 Peachtree Street NE Atlanta, GA 30309

## Attachment D – 2

Wednesday, July 11, 2018

#### VIA FIRST CLASS U.S. MAIL

Invitation to Community Meeting – Applications for Rezoning and Special Land Use Permits: 41, 47, and 53 Perimeter Center East

Dear Property Owner,

Grubb Properties, the owner of the property referenced above, is preparing an application seeking to rezone the property, which currently contains only office uses and surface parking lots, to allow for its redevelopment as a mixed-use project including office, active street-level uses, and residential uses, along with structured parking and substantial greenspace. The property is currently zoned O-I (Office – Institutional) and the requested zoning will be PC-2 (Perimeter Center, Subarea 2). In addition, we will be requesting approval of two Special Land Use Permits related to the project.

As part of the process, we are holding a community meeting to help inform you about the proposed project, inform ourselves about your interests and concerns regarding the project, provide an opportunity for you to ask questions, and create a forum through which we can begin efforts to resolve any concerns. You have received this invitation because DeKalb County's tax records show you as the owner of residentially-zoned property within 1,000 feet of the property.

The details of the meeting are as follows:

Date:

Tuesday, July 31, 2018

Time:

6:00 p.m. - 7:00 p.m.

Location:

**Grubb Properties Atlanta Office** 

47 Perimeter Center East, Suite 530

Dunwoody, Georgia 30346

Thank you for your time and consideration. I look forward to seeing you on July 31.

Sincerely,

Paul O'Shaughnessy

Senior Associate - Development

Charlotte | Cary | Lexington

4601 Park Road, Suite 450, Charlotte, NC 28209 | 704.372.5616 phone | 704.372.9882 fax | grubbproperties.com

## Attachment D – 3

## Hark your calendars

Ernst's monthly town hall for July will focus on the city of Brookhaven's Zoning Ordinance Rewrite.

The town hall takes place Thursday, July 19, from 6-8 p.m. at Briarwood Recreation Center, 2235 Briarwood Way. The event serves as the fourth public meeting for the Zoning Ordinance Rewrite draft.

The meeting will begin with remarks from Mayor Ernst, and then

**Public Notice** 

Grubb Properties will hold a Community Meeting regarding an

application to rezone property located at 41, 47, and 53 Perime-

ter Center East in the City of Dunwoody from the current O-I

(Office - Institutional) zoning district to the PC-2 (Perimeter

Center, Subarea 2) zoning district for the purposes of redevelop-

ing the property as a mixed-use project including office, street-

level active uses, and residential uses, along with structured

parking and substantial greenspace. Grubb Properties will also

seek approval of two Special Land Use Permits related to the pro-

posed redevelopment project. The meeting will be held from

6:00 - 7:00 p.m. on Tuesday, July 31, 2018, at 47 Perimeter Cen-

ter East, Suite 530, Dunwoody, Georgia 30346.

Brookhaven Mayor John a presentation by the project managers. The public will have a chance to give input and ask questions about the process.

The purpose of the Zoning Ordinance Rewrite is to provide regulations to implement the land use policies identified in the City's Comprehensive Plan, Character Area Study and other planning and policy documents. The document is the result of months-long work by a steering committee that was comprised

of community residents and business owners appointed by the mayor and city council.

Two meetings to present the draft were previously held in June. In addition to the July 19 evening meeting, an additional meeting will take place earlier that day from 9 to 11 a.m. at City Hall, 4362 Peachtree

The Zoning Ordinance Rewrite draft is now available through the city website and through the project website. Comments can be submitted online by creating an account and annotating the document directly through the consultant's Civic-Comment site.

Join the city of Dunwoody and ABC Easel, on Saturday, July 21, from 10 a.m. to 2 p.m. in creating a special keepsake with some help from your furry friends. Participants will design a beautiful Paw Print Keepsake on mat board using oil pastels, drawing pencils and design tools. Provided: Non-toxic paint. stencils, stamps, colored pencils, oil

pastels, a variety of design tools and mat board. Activities usually take 30 minutes to an hour, so registrants are welcome to come at their leisure during hours.

\$15 - Prior registration via City of Dunwoody Parks and Recreation.

For more information contact: abceasel@gmail.com or 678-478-3002. 4770 North Peachtree Road. Dunwoody, Georgia 30338.

The Dunwoody Nature Center Summer Concert Series sponsored by the city of Dunwoody last concert will feature Honeyboy and Boots, a melodic strings to folk and blues band.

The concert will be held July 21, from 7-9 p.m., with seating available on a first-come, first-served basis.

For adult concertgoers, the Dunwoody Nature Center will feature a rotating selection of craft beers chosen specifically for the evening's show. We will also have cold waters and other beverages available.

As always, the concerts are free to member families. Admission is \$5 for non-member adults, \$3 for nonmember students, and free for children 3 and under. Bring your family and friends and your picnic dinner for a night full of live music. local craft beers, and great times! To view the concert band line up please check the event page, 5343 Roberts Drive, Dunwoody, Georgia 30338.

The 2018 Recreational Summer Camp at Pernoshal Park will be held July 23-26, 9 a.m. to 12 p.m. The camp is for players aged 4-12 (players born 2006-2013) and is focused on developing basic ball skills and a love of the game. The players will be split by both age and skill level. Cost for the camp is \$100. For more information and register, please www.chiefsfc.org. 4575 North Shallowford Road, Dunwoody, Georgia

The Marcus Jewish Community Center of Atlanta (MJCCA) announces open registration for all Fall Youth Sports, including soccer, flag football, basketball, dance, gymnastics, tennis, and aquatics, for children from Pre-K to 8th grade. The MJCCA is located at 5342 Till Mill Road, Dunwoody.

register, atlantajcc.org/youthsports or call 678-812-4060. Fall Youth Sports Include: soccer - youth leagues, flag

football - youth leagues, basketball youth leagues, dance - ballet, jazz, tap, and hip-hop, gymnastics - competition teams, boys' gymnastics, tumbling, and cheerleading classes, tennis - league play, private or group lessons, and clinics and aquatics - private and group lessons, as well as the Zaban Sharks year-round swim team.

A Novel Idea, a monthly literary evening featuring local and regional authors, will return Tuesday, Aug. 7 at Crema Espresso Gourmet with a night of love and roтапсе

Six romance novelists will discuss their books and read excerpts at the free event from 6:30 to 8:30 p.m. This month's featured authors are KG Fletcher, Iris Ray, Sherrie Morgan, Anna Schachner, Ricki Schultz and Anne Armistead.

Door prizes are awarded throughout the night. Food, beverages, beer and wine are available for purchase.

Typically held on the first Tuesday of each month, the event features a different genre each month, with Scary Stories/Southern Gothic scheuled Sept. 4 and Nonfictio/Memoir on Oct. 2.

For more informatio, call Kathy Florence at 404-680-9604.

## **DWC Home Tour** sets October date

Save the date for the Dunwoody Woman's Club's 46th Annual Dunwoody Home Tour that will be held on Wednesday, Oct. 3, from 9:30 a.m. - 3 p.m.

Four outstanding private homes in Dunwoody and nearby Sandy Springs along with the beautiful and historic Donaldson-Bannister Farm will be on this year's home tour.

Tickets will be available beginning August 16 from any member of the Dunwoody Woman's Club and at the following Dunwoody merchants: Blooms of Dunwoody, Camelot Jewelers, Consigning Women, Donaldson-Bannister Farm. Lauderhills Fine Jewelry, LookinGood Hair Design, Pied-Jewelry, mont Bank, Southern Comfort Consignments, and Under the Pecan Tree.

Tickets are \$30 in advance and \$35 on the day of the tour. All profits of the Home Tour are used to implement the club's charitable initiatives.

# Because **Local Matters** Matter



## Attachment D – 4

# APPLICANT-INITIATED MEETING SIGN-IN SHEET TUESDAY, JULY 31, 2018

NAME	ADDRESS/EMAIL
Hatie O'Sullivan	3 Ravinia Kosullivan Oprefoffice. Com
Sue Stanton	Bunusdy Crier
Robert Lodford	4373 OLD GEORGETOW UTDI) DWWOOD, GA 30338
ROBELT WITTENSTEIN	1146 BORBERO COURT DUNUSOBY, GR 30338
Abene Penan	D#4

# PARK AT PERIMETER CENTER EAST APPLICANT-INITIATED MEETING SIGN-IN SHEET TUESDAY, JULY 31, 2018

# Exhibit E

# Environmental Site Analysis Form

### Environmental Site Analysis (ESA) Form

### 1. CONFORMANCE WITH THE COMPREHENSIVE PLAN

The proposed Project consists of the redevelopment of a 19.4 acre site made up of 3 tracts (the "Subject Property") that currently contains 3 multi-story office towers and extensive surface parking into a unified and vibrant mixed-use, pedestrian-friendly development including up to 500,000 square feet of new Class A office space; up to 900 units of for-sale multi-family residential in up to four new buildings and in townhome units integrated into one of the main parking structures; along with associated active streetfront space, structured parking, streetscape, landscape, green space, as well as transportation and pedestrian improvements.

In addition to the three existing office towers (two of which will remain) and surface parking fields, the Subject Property currently includes limited internal pedestrian facilities with associated landscaping, landscaped islands in the parking fields, and landscaped areas adjacent to the existing buildings. The site elevation rises substantially from the southern portion of the Subject Property to the north end of the Subject Property.

All surrounding properties are currently developed or under development for a variety of uses. Adjacent property to the south is developed as multi-story office space. The adjacent properties to the east are developed as multi-story office space and a townhome development that is currently under construction. The adjacent property to the north is developed as multi-family residential apartment project. The adjacent property to the west is also developed as a multi-family residential apartment project.

Attached as Attachment "E-1" is a conceptual site plan for the proposed project.

The proposed development conforms to the policy and intent of Dunwoody's Comprehensive Plan (the "Plan") and, in particular, the portions of the Plan addressing the Perimeter Center Character Area. The proposed development supports the vision of the Plan to create a mixed-use, transit-oriented development containing first-class office, residential, and active streetfront uses in an attractive, inviting pedestrian-friendly environment. The current extensive field of surface parking on the Subject Property will be eliminated as part of the redevelopment, with portions redeveloped as a contiguous green space for use by the development and the community as a whole, thus satisfying another stated goal of the Plan.

The design of the proposed development will foster bicycle & pedestrian movements both internally and through the Property to nearby office and housing developments, as well as the future greenway path, while providing easily accessible and safe off-street parking for automobile commuters and visitors. The proposed development also will support the Plan's call for high-quality design and materials. The Plan's vision for the addition of public gathering spaces and pocket parks will be satisfied through the creation a 2-acre park space as a central element of the development, as well as through of a mix of landscaped and hardscaped plazas, parkways, and other outdoor spaces within the development that will provide pedestrian linkages to other existing and proposed civic and green space in the surrounding area.

In addition to its conformity with the Plan's policy and intent, the proposed development also satisfies a number of the goals and objectives of the Perimeter Center Livable Centers Initiative Study (the "LCI Study") and updates performed by the City in cooperation with the Perimeter Community Improvement District ("PCID").

The proposed development will provide internal pedestrian connectivity between the office, residential, and other active components of the development. In addition, pedestrian improvements will enhance pedestrian and green space connectivity external to the site to other nearby developments and the emerging network of parks in the area. The replacement of the extensive surface parking on the Property with a vibrant, integrated, mixed-use development will stand as a model for retrofitting sites developed using outdated suburban models that favored single-occupant vehicle traffic and ignored the potential benefits of a vibrant pedestrian environment. The proposed development will provide a sense of place for workers, residents, and visitors to the development through the central park space, plazas, walkways, additional green space, and an active bicycle and pedestrian environment, including sidewalks and other amenities. Overall, the proposed development intends to transform the Property from an underutilized suburban office model to a vibrant urban environment that takes advantage of and enhances both internal and external connections to transit, housing, and other nearby developments.

### 2. ENVIRONMENTAL IMPACTS OF THE PROPOSED PROJECT

- a. Wetlands There are no wetlands that exist on the Subject Property based on observation and the National Wetlands Inventory map from the US Fish and Wildlife.
- **b.** Floodplain Based on FEMA Firm Map 13089C0012, effective on May 16, 2013, there are no portions of the Subject Property located within the 100-Year Floodplain.
- **c.** Streams/Stream Buffers There are no streams located on the Subject Property, or within 75' of the Subject Property.
- d. Slopes exceeding 25 percent over a 10-foot rise in elevation There are a few areas on the Subject Property where the site slopes are greater than 25 percent over a 10-foot rise in elevation. These areas are located along the perimeter of the area next to Perimeter Center East and along the northwestern property boundary. These areas are a very limited portion of the Subject Property and are not proposed to be impacted given their location.
- **e.** Vegetation Given the developed condition of the Subject Property, there are no significant areas of vegetation on site.
- **f.** Wildlife Species (including fish) Given the developed condition of the Subject Property, there are no wildlife species existing on site.
- **g.** Archeological/Historical Sites There are no known historic buildings, sites, districts or archeological resources on or adjacent to the Subject Property. Accordingly, the zoning proposal will have no adverse effect on any such historic or archeological resources.

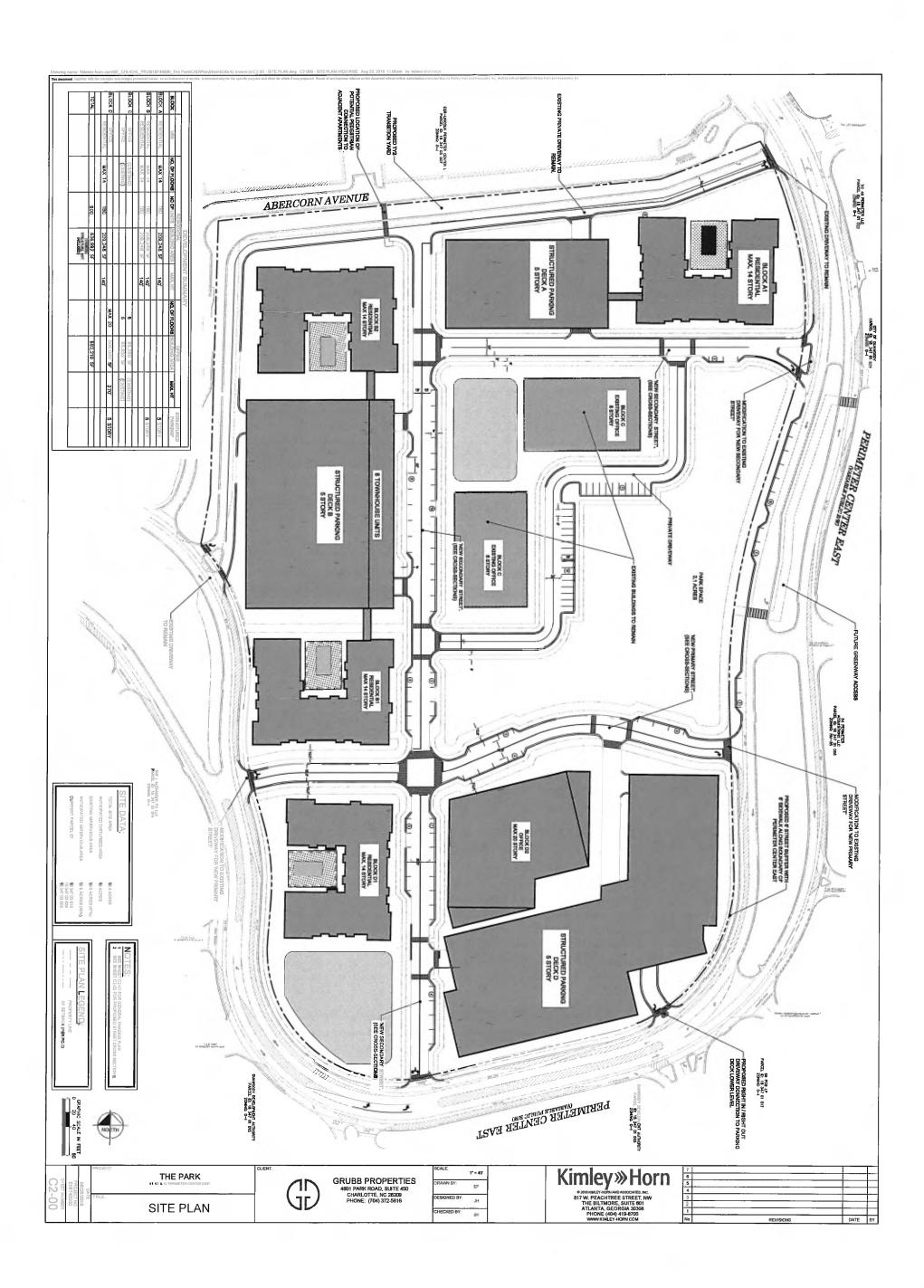
### 3. PROJECT IMPLEMENTATION MEASURES

The following measures will be enforced during implementation of the proposed development program:

- **a. Protection of environmentally sensitive areas** The proposed development has taken into consideration the previously mentioned environmentally sensitive areas. The majority of the existing steep slope areas will be left undisturbed by the proposed site development.
- **b. Protection of water quality** Compliance with current State & City of Dunwoody stormwater code requirements and NPDES requirements during construction and redevelopment of the site will greatly improve water quality in stormwater discharge flows from the project area.
- **c. Minimization of negative impacts on existing infrastructure** Critical infrastructure will be protected during the redevelopment of the site, with traffic congestion impacts identified and mitigated in accord with recommendations from the Development of Regional Impact Review and the City of Dunwoody.
- **d.** Minimization of impacts on archeological/historically significant areas There are no known historic buildings, sites, districts or archeological resources on or adjacent to the Subject Property. Accordingly, the zoning proposal will have no adverse effect on any such historic or archeological resources.
- e. Minimization of negative impacts on environmentally stressed communities There are no such communities located on or adjacent to the Subject Property. Accordingly, the zoning proposal will have no negative impacts on environmentally stressed communities.
- f. Creation and preservation of green space and open space The proposed development will utilize multistory office, multi-story residential buildings, and structured parking to reduce the impervious footprint on the site. Additionally, the redevelopment program will provide substantial green space and open space associated with the proposed zoning classification.
- g. Protection of citizens from the negative impacts of noise and lighting Due to the location of the Subject Property and the nature of the surrounding uses, it is not anticipated there will be any such impacts.
- h. Protection of parks and recreational green space Existing parks and recreational green space areas will not be impacted by the proposed redevelopment program. In fact, redevelopment of the site as proposed will increase the amount of green space in the City through the addition of a 2-acre central green space, among other landscaping enhancements.
- i. Minimization of impacts to wildlife habitats Given the developed condition of the site, there are no wildlife habitats within the proposed development area.

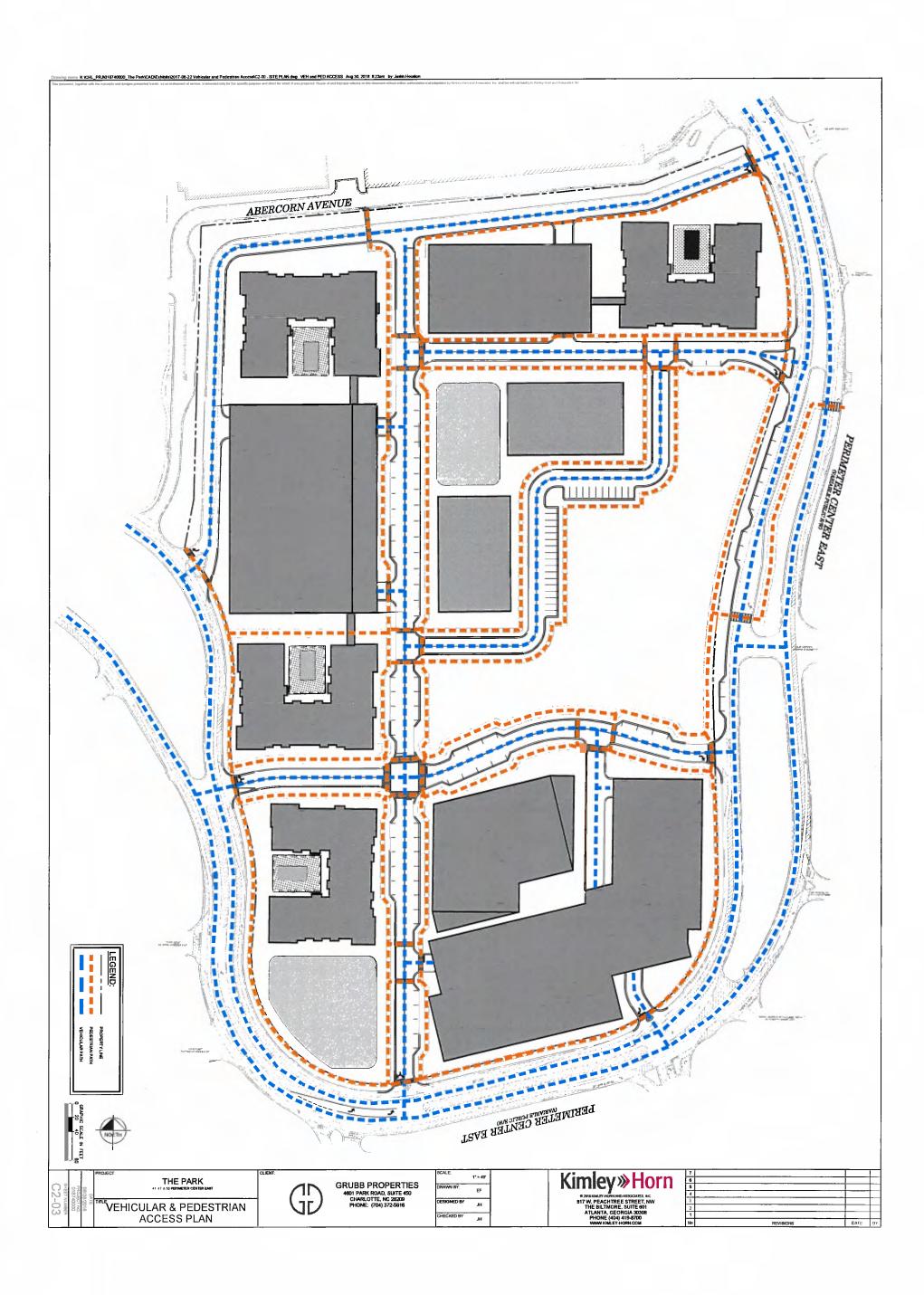
# Attachment E -1

# **Project Site Plan**




# Exhibit F

# Pedestrian Circulation Plan



# Exhibit G

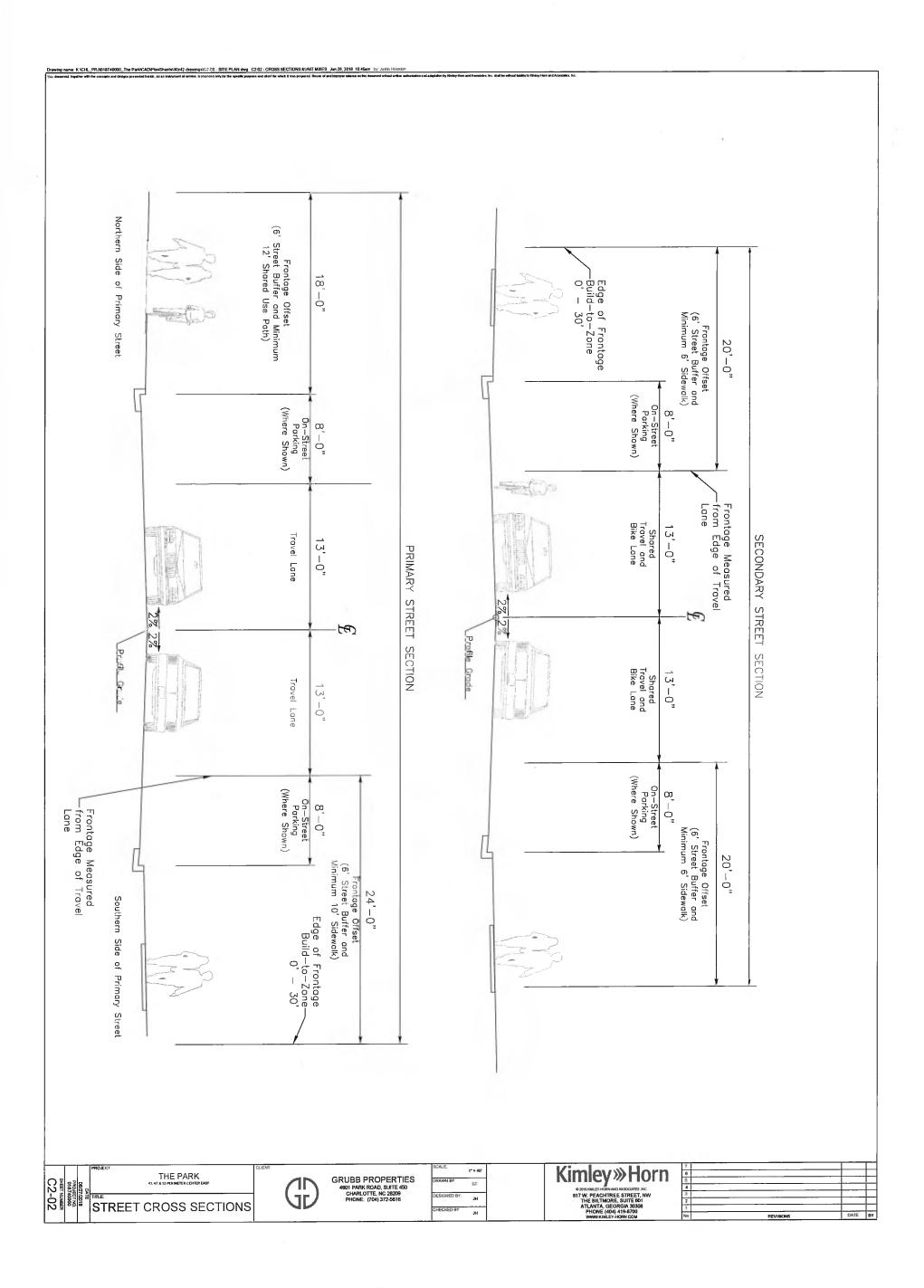
# Conceptual Project Elevation Drawings





# Exhibit H

# Road Section Drawings



# Exhibit I

# Proposed Sustainability Measures

# **Proposed Sustainability Measures**

### **GRUBB PROPERTIES**

## PARK AT PERIMETER CENTER EAST - CITY OF DUNWOODY, GEORGIA

The following list provides anticipated Sustainability Measures in the development plans, as such measures are described in Section 27-104(g) of the City of Dunwoody Zoning Ordinance. Additional measures may be added and these measures may be modified, enhanced, or replaced during the review of the Project by City of Dunwoody officials and could be subject to change during the construction phase of the Project due to technological changes and the advancement of sustainable design and engineering practices.

**CATEGORY** 

### **ANTICIPATED POINTS**

### <u>ENERGY CATEGORY</u>

• Building Energy Efficiency

National Green Building Standard protocols are followed on all Grubb Properties assets to assure compliance with the most current sustainable design & engineering practices.

Office properties in the Project will incorporate current industry standards for energy efficiency (such as LEED), depending on tenant mix, which should result in an improvement of at least 10% over energy code for building energy efficiency.

### TRANSPORTATION CATEGORY

• Enhanced Bicycle Amenities Measure 2 points

All Grubb Properties assets include a commitment to bicycle repair area, lockable storage and facilities as well as premier access to these facilities from prominent roadway and pedestrian connections. Shower facilities are contemplated to be included in the Project.

### **ALTERNATIVE**

• Alternative Measure

Grubb Properties intends to transform and set aside property for common use as a park, including the 2-acre area in the center of the campus for a primary "green" as well as pocket parks and greens throughout the remainder of the Project.

TOTAL ANTICIPATED POINTS

8 points

# Exhibit J

# Traffic Impact Comparison and DRI Validation



### **MEMORANDUM**

To: Mr. Paul O'Shaughnessy, Grubb Properties, Inc.

From: Ms. Elizabeth Johnson, P.E., PTOE

Date: August 29, 2018

RE: The Park at Perimeter Center – Dunwoody, GA – Traffic Memorandum

Kimley-Horn is pleased to provide this memorandum regarding the project traffic for the currently proposed *Park 2.0* development in the City of Dunwoody, Georgia. The proposed *Park at Perimeter Center* development was originally analyzed as DRI #2691, submitted in September 2017 and approved in October 2017. DRI #2691 contemplated 1,200 residential units, 500,000 SF of new office space, and 12,000 SF of retail. It should be noted that the existing 92,686 SF of office space will be demolished as a part of this project, however to present a more conservative analysis, the demolished land uses were not accounted for in the trip generation. Since the approval of DRI #2691, the residential land use density has been reduced from 1,200 units to 900 units for the currently proposed *Park 2.0* development, while the office and retail land uses remain constant. This memo presents a comparison of the expected trip generation for the proposed densities.

### TRIP GENERATION

Project traffic, for the purposes of this evaluation, is defined as the vehicle trips expected to be generated by the proposed development. Anticipated trip generation for the *Park at Perimeter Center* development was calculated using rates and equations contained in the Institute of Transportation Engineers' (ITE) *Trip Generation Manual*, 9<sup>th</sup> Edition, 2012. This analysis compared the projected trips generated by the following three land uses: Apartment (ITE Code 220), Office (ITE Code 710), and Shopping Center (ITE Code 820). The density and the anticipated project trip generation are summarized in **Table 1** and **Table 2**.

Table 1: Trip Generation Summary: DRI #2691 (September 2017)								
1	Domait.	Daily Trips (24 Hours)	AM Peak Hour			PM Peak Hour		
Land Use	Density		Total	ln	Out	Total	ln	Out
Apartment (ITE 220)	1,200 units	7,396	592	118	474	678	441	237
General Office Building (ITE 710)	500,000 SF	4,461	693	610	83	638	108	530
Shopping Center (ITE 820)	12,000 SF	512	12	7	5	45	22	23
Total Gross Trips		12,369	1,297	735	562	1,361	571	790
MIXED USE REDUCTIONS – Total		-230	-28	-14	-14	-60	-30	-30
ALTERNATIVE MODE REDUCTION – Total		-1,214	-126	-72	-54	-131	-54	-77
PASS-BY REDUCTION – Total		-136	0	0	0	-10	-5	-5
Net New Trips		10,925	1,143	649	494	1,160	482	678



Mr. Paul O'Shaughnessy, August 29, 2018

Table 2: Trip Generation Summary: Revised 2018 Site Plan Density									
Land Use	Danaite	Danity Daily Trips		AM	Peak H	our	PM Peak Hour		
Land Ose	Density	(24 Hours)	Total	ln	Out	Total	ln	Out	
Apartment (ITE 220)	900 units	5,578	445	89	356	513	333	180	
General Office Building (ITE 710)	500,000 SF	4,461	693	610	83	638	108	530	
Shopping Center (ITE 820)	12,000 SF	512	12	7	5	45	22	23	
Total Gross Trips		10,551	1,150	706	444	1,196	463	733	
MIXED USE REDUCTIONS – Total		-226	-28	-14	-14	-60	-30	-30	
ALTERNATIVE MODE REDUCTION – Total		-1,032	-112	-69	-43	-115	-44	-71	
PASS-BY REDUCTION – Total		-136	0	0	0	-10	-5	-5	
Net New Trips		9,157	1,010	623	387	1,011	384	627	

As shown in **Table 1** and **Table 2**, the 2018 proposed densities are projected to generate approximately 1,768 less total daily trips (884 in; 884 out) than the original densities proposed in DRI #2691.

Also shown in **Table 1** and **Table 2**, the 2018 proposed densities are projected to generate approximately 133 less total AM peak hour trips (26 in; 107 out) and 149 less total PM peak hour trips (98 in; 51 out) than the original densities proposed in DRI #2691.

Table 3: Percentage Difference: Proposed 2017 and 2018 Densities						
	September 2017 Trip Generation	August 2018 Trip Generation	Percentage Reduction			
Total Gross Trips	12,369	10,551	15%			
Net New Trips	10,925	9,157	16%			

As shown in **Table 3**, there is an approximately 15% reduction in total gross trips between the densities proposed as a part of DRI #2691 in September 2017 and the 2018 proposed densities. Additionally, there is a 16% reduction in the projected net new project trips between the two scenarios.

### SUMMARY

Based on the findings above, the proposed 2018 densities are projected to generate approximately 1,768 less total daily trips (884 in; 884 out) than the original densities proposed in DRI #2691 (September 2017). Also, the proposed 2018 densities are projected to generate approximately 133 less total AM peak hour trips (26 in; 107 out) and 149 less total PM peak hour trips (98 in; 51 out) than the original densities proposed in DRI #2691. The proposed 2018 densities are projected to reduce project trips by approximately 15% compared to the proposed densities in DRI #2691.

The project trips for the proposed development was estimated using rates and equations contained in the Institute of Transportation Engineers' (ITE) *Trip Generation Manual*, 9<sup>th</sup> Edition, 2012 in order to be consistent with DRI #2691. It should be noted that the 10<sup>th</sup> Edition of the ITE *Trip Generation Manual* has been released, but was not available at the time of DRI #2691.

K:\ALP\_PRJ\018740000\_The Park\ENG\Traffic\Park 2.0\Memo\2018-08-29\_The Park Trip Gen Compare Memo.docx

kimley-horn.com

11720 Amber Park Drive, Suite 600, Alpharetta, GA 30009

770 619 4280



Mr. Paul O'Shaughnessy, August 29, 2018

Harrison D. F.L

Harrison Forder, E.I. (AL)

Project Analyst

We hope this information is helpful. If you have any questions concerning this letter or need additional information, please do not hesitate to contact me.

Sincerely,

KIMLEY-HORN AND ASSOCIATES, INC.

Elizabeth Johnson, P.E., PTOE

Elizalith Johnson

Project Manager

Attachments:

Trip Generation Analysis (9<sup>th</sup> Edition)

September 2017 DRI #2691 Site Plan

Revised 2018 Site Plan

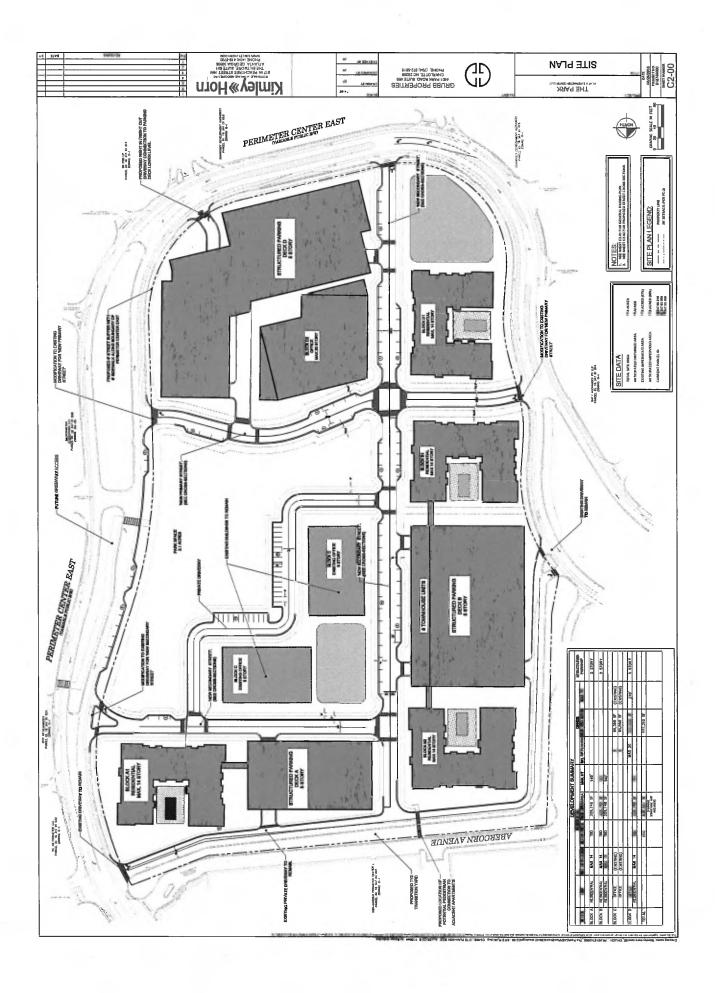
K:\ALP\_PRJ\018740000\_The Park\ENG\Traffic\Park 2.0\Memo\2018-08-29\_The Park Trip Gen Compare Memo.docx

Trip Generation Analysis (9th Ed.) The Park at Perimeter Center DRI #2691 - September 2017 City of Dunwoody, GA									
and Use		Intensity	Daily	Daily AM Peak Hour			PM Peak Hour		
			Trips	Total	ln	Out	Total	ln :	Out
roposed	Site Traffic								
220	Apartment	1,200 d.u.	7,396	592	118	474	678	441	237
710	General Office Building	500,000 s.f.	4.461	693	610	83	638	108	530
820	Shopping Center	12,000 s.f. gross leasable area	512	12	7	5	45	22	23
				T					
Gross	ential Trips		<b>12,369</b> 7,396	1,297 592	735 118	562 474	1,361 678	571 441	790 237
Reside	Mixed-Use Reductions		-100	-11	-1	-10	-28	-17	-11
	Alternative Mode Reductions		-730	-58	-12	-46	-65	-42	-23
	Adjusted Residential Trips		6.566	523	105	418	585	382	203
		ł	-,						
Office	The state of the s		4,461	693	610	83	638	108	530
	Mixed-Use Reductions		-58	-12	-10	-2	-22	-9	-13
	Alternative Mode Reductions		-440	-68	-60	-8	-62	-10	-52
	Adjusted Office Trips		3,963	613	540	73	554	89	465
Retail	Trips		512	12	7	5	45	22	23
	Mixed-Use Reductions		-68	-5	-3	-2	-10	-4	-6
	Alternative Mode Reductions		-44	0	0	0	-4	-2	-2
	Pass By Reductions (Based on ITE Rates)		-136	0	0	0	-10	-5	-5
	Adjusted Retail Trips	Į.	264	7	4	3	21	11	10
	Mined the Carbotters								_
	Mixed-Use Reductions		0	0	0	0	0	0	0
	Alternative Mode Reductions		0	0	0	0	0	0	0
	Pass By Reductions (Based on ITE Rates)		0	0	0	0	0	0	0
	Adjusted Restaurant Trips	ŀ	0	0	0	0	0	0	0
Other	Non-Residential Trips		0	0	0	0	0	0	0
	Mixed-Use Reductions		o	0	0	0	0	О	0
	Alternative Mode Reductions		0	0	0	0	0	О	o
	Adjusted Other Non-Residential Trips		0	0	0	0	0	0	0
4.65	Ha- Dadwitters TOTAL		000			14			
	Use Reductions - TOTAL		-226	-28	-14	-14	-60	-30	-30
	ative Mode Reductions - TOTAL	j	-1,214	-126	-72	-54	-131	-54	-77
	By Reductions - TOTAL	1	-136	0	0	0	-10	-5	-5
New 1	•	}	10,793	1,143	649	494	. 1,160	482	678
Drive	vay Volumes		10,929	1,143	649	494	1,170	487	68

k:\alp\_prj\018740000\_the park eng traffic\park 2.0\memo [trip generation xlsm]2017 dri trip gen

Trip Generation Analysis (9th Ed.) The Park at Perimeter Center New Land Use Densities - August 2018 City of Dunwoody, GA										
and Use	)		Intensity	Daily	AN	Peak H	our	PI	VI Peak Ho	our
				Trips	Total	ln	Out	Total	ln	Out
roposed	l Site Traffic									
220	Apartment	900	d.u.	5,578	445	89	356	513	333	180
710	General Office Building	500,000		4,461	693	610	83	638	108	530
820	Shopping Center		s.f. gross leasable area	512	12	7	5	45	22	23
					-					<u> </u>
	Trips			10,551	1,150	706	444	1,196	463	733
Resid	ential Trips			5,578	445	89	356	513	333	180
	Mixed-Use Reductions			-100	-11	-1	-10	-28	-17	-11
	Alternative Mode Reductions Adjusted Residential Trips			<i>-548</i> 4,930	-44 390	-9 79	-35 311	-49 436	-32 284	-17 15
	Aujusteu Residentiai Trips			4,930	390	79	311	436	284	10.
Office	Trips			4,461	693	610	83	638	108	53
	Mixed-Use Reductions			-58	-12	-10	-2	-22	-9	-1:
	Alternative Mode Reductions			-440	-68	-60	-8	-62	-10	-52
	Adjusted Office Trips			3,963	613	540	73	554	89	46
Retail	Trips			512	12	7	5	45	22	23
	Mixed-Use Reductions			-68	-5	-3	-2	-10	-4	-6
	Alternative Mode Reductions			-44	0	0	0	-4	-2	-2
	Pass By Reductions (Based on ITE Rates)			-136	0	0	0	-10	-5	-5
	Adjusted Retail Trips			264	7	4	3	21	11	10
	Mixed-Use Reductions			o	0	o	0	o	0	٥ ا
	Alternative Mode Reductions			ō	0	o	ا <sub>0</sub>	ō	٥	ه ا
	Pass By Reductions (Based on ITE Rates)			ō	1 0	ō	lo	o	lo	ء ا
	Adjusted Restaurant Trips		Į	0	0	0	0	0	ō	0
041	Man Desidential Takes			_				_	1 -	
Otner	Non-Residential Trips Mixed-Use Reductions			0 0	0	0	0	0	0	0
	Mixed-Use Reductions Alternative Mode Reductions			0	0	0	0	0	0	0
	Adjusted Other Non-Residential Trips			0	0	0	0	0	0	0
	Aujusteu Other Non-Residential Trips		1	U	- 0	U	U	U	0	0
Mixed	l-Use Reductions - TOTAL			-226	-28	-14	-14	-60	-30	-30
Altern	ative Mode Reductions - TOTAL			-1,032	-112	-69	-43	-115	-44	-7
Pass-	By Reductions - TOTAL			-136	0	0	o	-10	-5	-5
New				9,157	1.010	623	387	1,011	384	62
	way Volumes			9,293	1,010	623	387	1,021	389	63

Driveway Volumes
k: 'alp\_pri 018740000\_the park eng traffic park 2.0 memo'[nip generation.xlxmj2018 new densities



### Kirk, David C.

From:

Andrew Smith < ASmith@atlantaregional.org>

Sent:

Tuesday, July 10, 2018 4:44 PM

To:

Kirk, David C.

Cc:

Dan Schumacher; Paul O'Shaughnessy; Houston, Justin; Richard McLeod; Emily Estes

Subject:

RE: DRI # 2691 - Park at Perimeter Center

**Attachments:** 

Letter Regarding DRI 269107032018\_104641.pdf; Site Plan.pdf

David,

Thanks for your email. I was out all of last week and am catching up now.

Per our DRI rules, ARC may determine that a previously submitted DRI is subject to a new review if the project changes are substantial enough. Examples of changes that may lead the RC to determine that an additional comment opportunity is warranted include, but are not limited to, a substantial increase in project size or a substantial change in the mix of uses. In making its determination, the RC considers such factors as whether the potential for project impacts will change substantially for the altered project and whether significant time has passed since the previous DRI process (thus increasing likelihood that affected parties' views on the project have changed).

Based on the information submitted (attached), ARC's view is that the new proposal is not substantially different from DRI 2691 so as to warrant a new review. Specifically it is unchanged in terms of mix of uses, and the number of residential units is decreasing whereas ARC considers increases in project size when making its determinations. Site access remains unchanged as well. Finally, the review of DRI 2691 took place less than a year ago, decreasing the likelihood that affected parties' views on the project have changed.

The information in our DRI 2691 Final Report from 10/11/2017 remains substantially the same in relation to the new proposal – although if we were to conduct a new review, it is probable that our Transportation Access & Mobility Division's comments would be somewhat different, given that trip generation for the new project would presumably be different (in this case, lower) and therefore the DRI traffic study would be different.

If there are changes to the new proposed project that may cause a DRI review threshold to be met or exceeded, that information should be submitted to ARC so that another review determination can be made at that time. Please feel free to contact me with any questions.

### Best,

### Andrew Smith

Principal Planner, Community Development
Atlanta Regional Commission
P | 470.378.1645
asmith@atlantaregional.org
atlantaregional.org
International Tower
229 Peachtree Street NE | Suite 100
Atlanta, Georgia 30303

From: Kirk, David C. [mailto:david.kirk@troutmansanders.com]

Sent: Tuesday, July 3, 2018 10:53 AM

To: Andrew Smith < ASmith@atlantaregional.org>

Cc: Dan Schumacher <dschumacher@grubbproperties.com>; Paul O'Shaughnessy

<poshaughnessy@grubbproperties.com>; Houston, Justin <Justin.Houston@kimley-horn.com>; Richard McLeod <Richard.McLeod@dunwoodyga.gov>

Subject: DRI # 2691 - Park at Perimeter Center

Good Morning, Andrew. I hope you are well. The attached letter and site plan relate to our conversation last week concerning the continued validity of DRI Review #2691 (Park at Perimeter Center). I submitted the "Pre-Application Review Application" to the City of Dunwoody last Friday (June 29) and expect to submit the Rezoning and SLUP applications in the near future. Once you have had the opportunity to review the attached, please let me know if you have any questions or concerns. I appreciate your assistance with this important matter.

Best regards,

David

David C. Kirk
Direct: 404.885.3415
david.kirk@troutman.com

troutman sanders 600 Peachtree Street, NE, Suite 3000 Atlanta, GA 30308 troutman.com

This e-mail message (and any attachments) from Troutman Sanders LLP may contain legally privileged and confidential information solely for the use of the intended recipient. If you received this message in error, please delete the message and notify the sender. Any unauthorized reading, distribution, copying, or other use of this message (and attachments) is strictly prohibited.

Troutman Sanders LLP 600 Peachtree Street NE, Suite 3000 Atlanta, GA 30308-2216

troutman.com



David C. Kirk david.kirk@troutman.com

July 3, 2018

### VIA ELECTRONIC DELIVERY & FIRST CLASS U.S. MAIL

Mr. Andrew Smith Principal Planner, Community Development Atlanta Regional Commission International Tower 229 Peachtree Street, NE, Suite 100 Atlanta, Georgia 30303

Re: DRI Review #2691 (The Park at Perimeter Center) - Request for Determination of Continued Validity

Dear Andrew:

As you and I discussed late last week, the rezoning and special land use permit applications submitted to the City of Dunwoody that gave rise to the above-referenced Development of Regional Impact ("DRI") Review were withdrawn without prejudice on March 26, 2018. Following additional discussions with City of Dunwoody representatives, rezoning and special land use permit applications for a substantially identical project have been prepared and will soon be submitted to the City of Dunwoody. A comparison of the initial DRI submittal and the current proposal is below:

Project Element	Initial Proposal	Current Proposal
Residential Units	1,200 (maximum of 25% rental)	1,200 (all "for sale" units)
Net New Office Space	500,000 square feet	375,000 square feet
Retail or Other Active Street Level Uses	12,000 square feet (+/-)	12,000 square feet (+/-)

For your information, I also have included a copy of the preliminary site plan for the current proposal which indicates the location of all site access points. When compared to the original DRI submittal, this indicates the project location, site acreage, and all proposed project access points are identical. As you can see, the only substantive differences between the two proposals are the reduction in proposed new office space by approximately 125,000 square feet and the elimination of any rental housing component.

Mr. Andrew Smith July 3, 2018 Page 2



I am writing to request your formal written determination that the analysis, findings, and recommendations contained in the ARC Final Report for DRI #2691, completed October 11, 2017, remain valid with regard to the current proposal outlined above.

Should you have any questions or need any additional information, please do not hesitate to contact me at your convenience. Thanks so much for your attention to this important matter.

Yours very truly,

David C. Kirk

/dck

**Enclosure** 

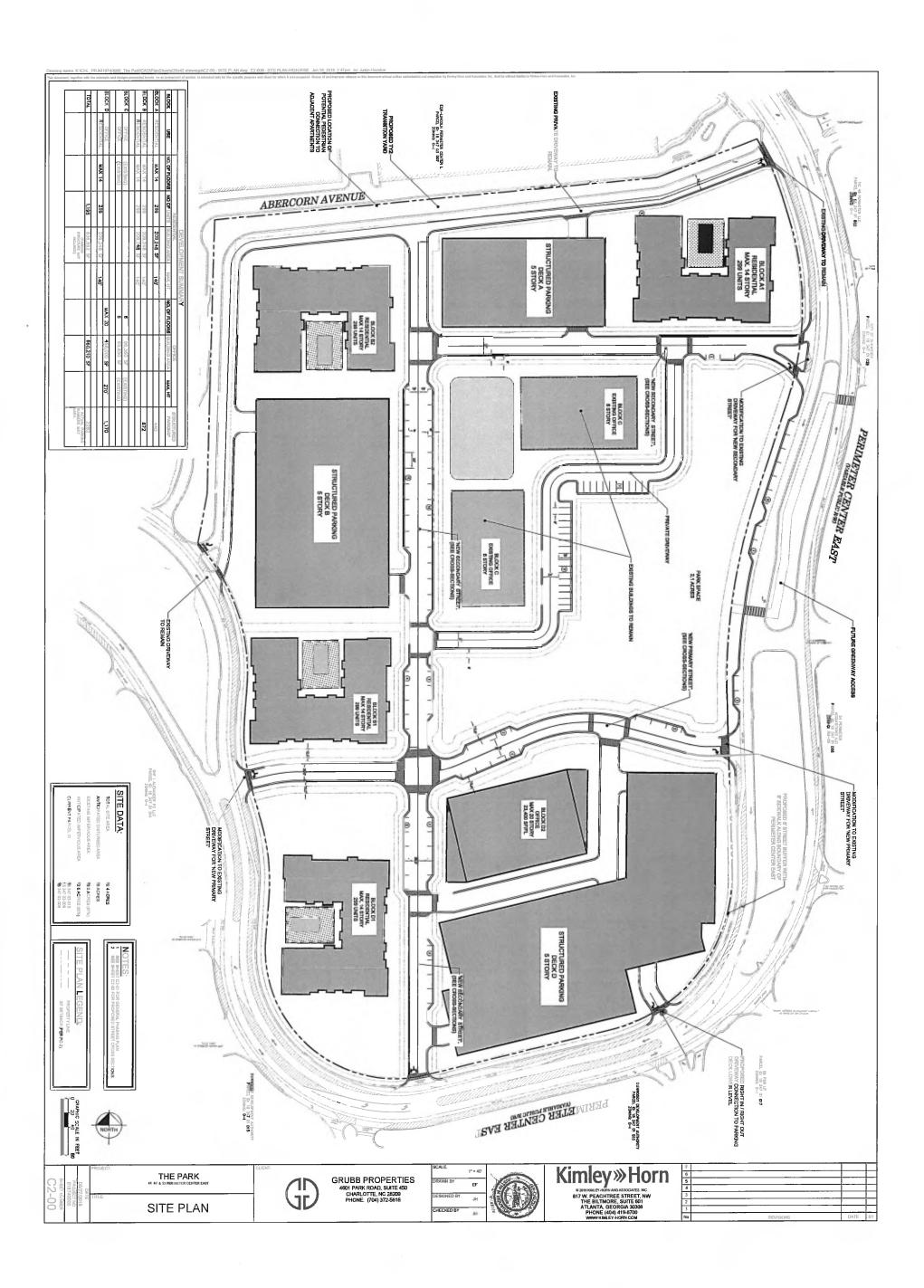
CC:

Mr. Dan Schumacher

Mr. Paul O'Shaughnessy

Mr. Richard McLeod

Justin M. Houston, P.E.



# Exhibit K

# School Impact Analysis



August 30, 2018

Andrew Rosti
Associate, Investments
Grubb Properties, Inc.
4601 Park Road
Suite 450
Charlotte, NC 28209

Re: School Impacts Analysis for The Park at Perimeter Center East—Dunwoody, Georgia

Dear Andrew:

This letter report presents our analysis of the potential fiscal impacts to DeKalb County Schools from the future development of Park at Perimeter Center East (PPCE) mixed use development that is being contemplated by Grubb Properties, Inc. in Dunwoody, Georgia.

Grubb Properties has acquired an existing office park in the Perimeter Center area of Dunwoody and has renovated and re-tenanted the three existing buildings. The company is seeking approval from the City of Dunwoody to create a more mixed-use development which would have 500,000 SF of new office space and 900 condominium units along with structured parking to accommodate all the uses on the site. The new development plan will take up to ten years to complete as the new components will be staged to come on line when market demand justifies. This area of Dunwoody has seen increasing development activity due to its excellent regional access, MARTA accessibility, and the recent arrival of State Farm's regional headquarters and the U.S. headquarters of Mercedes Benz nearby. The Perimeter Center area continues its evolution from its historic role as a regional shopping and office location to the Atlanta region's largest mixed-use suburban center.

### **Executive Summary**

The redevelopment of the Park at PCE will create a more intensive development on the existing 19.5 acres of the site through the addition of 500,000 SF of new office space, designed to attract high-end corporate clients and the 900 for-sale condominium units, all in a stacked flat configuration. The fiscal impacts from the redevelopment of the Park at PCE to the DeKalb County Schools, which operate the public-school system in the City of Dunwoody, can be summarized as follows:

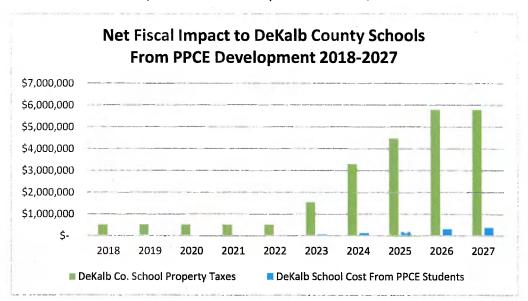
- A Dramatic Expansion of the Tax Digest for DeKalb County Schools—over the ten-year development period, the taxable value of property at PPCE will increase from \$21.8 million value of the two existing office buildings that will be retained, to \$247 million by 2027— an 11-fold increase in the taxable value of the property.
- A Dramatic Increase in School Property Taxes for DeKalb County Schools—This increase in property values at PPCE will result in a dramatic increase in property taxes paid to DeKalb County

1447 Peachtree Street NE, Suite 610, Atlanta, GA 30309 404.845.3550 www.blagroup.com Fiscal Impacts to DeKalb County Schools by Development of the Park at Perimeter Center East Grubb Properties, Inc. Page 2



Schools—increasing from \$508,000 collected today on the two existing buildings which will remain to nearly \$5.8 million annually by the tenth year of development, (based on today's school millage rate). As with property values, this represents an 11-fold increase in property taxes generated by the development.

- Gradual Growth in the Number of DeKalb School Students living at PPCE—Over the next ten
  years, the projected number of students enrolled in the DeKalb County Schools will increase from
  zero today to 110 students by the tenth year—an annual growth rate of approximately 11
  students per year.
- As DeKalb Student Growth Occurs Educational Costs Funded from Property Taxes Increases—
  As the number of DeKalb County School Students living at PPCE gradually increases, the portion
  of their related education costs that comes from local sources will increase gradually as well.
  From \$61,000 in 2023 when the first students enter the DeKalb School system to \$378,000 in
  annual education costs by the tenth year.
- PPCE will Generate a Very Substantial Positive Net Fiscal Impact (revenues minus costs) to DeKalb County Schools—In each of the first ten years DeKalb County Schools will receive a significant positive net fiscal impact from the redevelopment of PPCE. It will increase from \$508,000 in 2018 to \$5.4 million annually by the tenth year. Over the ten-year period the cumulative net fiscal impact to DeKalb County Schools will be \$22.4 million.



Please call if you have any questions regarding this analysis. We appreciated the opportunity to work for Grubb Properties, Inc. on this assignment.

Very truly yours,

Kenneth D. Bleakly Jr

Kenneth D. Bleakly, Jr. Founder/Chairman



August 30, 2018

Andrew Rosti
Associate, Investments
Grubb Properties, Inc.
4601 Park Road
Suite 450
Charlotte, NC 28209

Re: School Impacts Analysis for The Park at Perimeter Center East—Dunwoody, Georgia

### Dear Andrew:

This letter report presents our analysis of the potential fiscal impacts to DeKalb County Schools from the future development of Park at Perimeter Center East (PPCE) mixed use development that is being contemplated by Grubb Properties, Inc. in Dunwoody, Georgia.

Grubb Properties has acquired an existing office park in the Perimeter Center area of Dunwoody and has renovated and re-tenanted the three existing buildings. The company is seeking approval from the City of Dunwoody to create a more mixed-use development which would have 500,000 SF of new office space and 900 condominium units along with structured parking to accommodate all the uses on the site. The new development plan will take up to ten years to complete as the new components will be staged to come on line when market demand justifies. This area of Dunwoody has seen increasing development activity due to its excellent regional access, MARTA accessibility, and the recent arrival of State Farm's regional headquarters and the U.S. headquarters of Mercedes Benz nearby. The Perimeter Center area continues its evolution from its historic role as a regional shopping and office location to the Atlanta region's largest mixed-use suburban center.

### **Executive Summary**

The redevelopment of the Park at PCE will create a more intensive development on the existing 19.5 acres of the site through the addition of 500,000 SF of new office space, designed to attract high-end corporate clients and the 900 for-sale condominium units, all in a stacked flat configuration. The fiscal impacts from the redevelopment of the Park at PCE to the DeKalb County Schools, which operate the public-school system in the City of Dunwoody, can be summarized as follows:

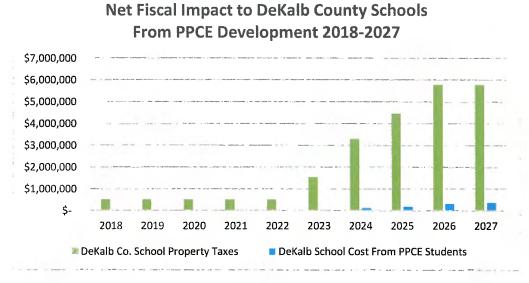
 A Dramatic Expansion of the Tax Digest for DeKalb County Schools—over the ten-year development period, the taxable value of property at PPCE will increase from \$21.8 million value of the two existing office buildings that will be retained, to \$247 million by 2027— an 11-fold increase in the taxable value of the property.

> 1447 Peachtree Street NE, Suite 610, Atlanta, GA 30309 404.845.3550 www.blagroup.com

Fiscal Impacts to DeKalb County Schools by Development of the Park at Perimeter Center East Grubb Properties, Inc. Page 2



- A Dramatic Increase in School Property Taxes for DeKalb County Schools—This increase in property values at PPCE will result in a dramatic increase in property taxes paid to DeKalb County Schools—increasing from \$508,000 collected today on the two existing buildings which will remain to nearly \$5.8 million annually by the tenth year of development, (based on today's school millage rate). As with property values, this represents an 11-fold increase in property taxes generated by the development.
- Gradual Growth in the Number of DeKalb School Students living at PPCE—Over the next ten
  years, the projected number of students enrolled in the DeKalb County Schools will increase from
  zero today to 110 students by the tenth year—an annual growth rate of approximately 11
  students per year.
- As DeKalb Student Growth Occurs Educational Costs Funded from Property Taxes Increases—
  As the number of DeKalb County School Students living at PPCE gradually increases, the portion
  of their related education costs that comes from local sources will increase gradually as well.
  From \$61,000 in 2023 when the first students enter the DeKalb School system to \$378,000 in
  annual education costs by the tenth year.
- PPCE will Generate a Very Substantial Positive Net Fiscal Impact (revenues minus costs) to
  DeKalb County Schools—In each of the first ten years DeKalb County Schools will receive a
  significant positive net fiscal impact from the redevelopment of PPCE. It will increase from
  \$508,000 in 2018 to \$5.4 million annually by the tenth year. Over the ten-year period the
  cumulative net fiscal impact to DeKalb County Schools will be \$22.4 million.



The balance of this report documents these findings regarding the fiscal impacts of PPCE to DeKalb County Schools.

### **Development Overview**

Grubb Properties is seeking approvals from the City of Dunwoody to redevelop a 17-acre parcel, known as the Park at Perimeter Center East, which they acquired several years ago. The property is currently developed as three mid-rise office buildings, with a total of 285,000 SF of space, including extensive

Fiscal Impacts to DeKalb County Schools by Development of the Park at Perimeter Center East Grubb Properties, Inc.



greenspace and surface parking for the office tenants. The property is located on the east side of Ashford Dunwoody Road, in Perimeter Center area, near Perimeter Mall, and near to Park Place, an open-air retail center of shops and restaurants.

The first element of the redevelopment will be a resident building and associated parking structure located on the northern half of the site. As demand occurs, a second residential building and structured parking will follow and planned to deliver in conjunction with the new 2-acre park. Following the completion of the development's north parcel, the south parcel will be redeveloped as such time as an anchor tenant is identified to support the demolition of 53 Perimeter Center East and the construction of a new 500,000 SF office building. Further residential development will occur either concurrently or after the office development's completion.

The development plan for PPCE is summarized on the following exhibit.

Page 3

	Park at Perimeter Cent	ter East	
Buildings	Land Use	SF/Units	Operationa
<b>Existing Building</b>	S		
41 PCE	Office	95,000	Existing
47 PCE	Office	95,000	Existing
New Developme	ent		
Block A	Owner Stacked Flats	300	2023
Block E	Office	500,000	2024
Block E-1	Owner Stacked Flats	300	2025
Block E-2	Owner Stacked Flats	300	2026
Subtotal New De	evelopment		
	Office	500,000	
	Owner Stacked Flats	900	
Total Developm	ent		
	Office	690,000	
	Owner Stacked Flats	900	

Source: Grubb Properties, LLC

### Estimating Education Costs from Students at PPCE

PPCE is in the City of Dunwoody, which is in DeKalb County. As a result, public-school students from Dunwoody attend the DeKalb County School System. DeKalb is the third largest school system in the state with over 114,000 students enrolled and over 137 educational facilities throughout the County. Dunwoody has its own high school, middle school, and several elementary schools within the City limits. Dunwoody also is served by many private schools in the immediate area.

A review of budgetary data for the DeKalb County School Board indicates that for the FY 2017 school the total budget for the year is \$1.739 billion. Of that total, \$1.334 billion will be generated in the current year from various revenue sources. Property taxes account for \$511 million of the revenues generated by the school system, with significant other funding from state and federal resources. We estimate that 38.3% of DeKalb County School current year revenue comes from property tax sources.

Fiscal Impacts to DeKalb County Schools by Development of the Park at Perimeter Center East Grubb Properties, Inc. Page 4



According to the State Department of Education, in 2016 the DeKalb School System had 114,310 students enrolled. Dividing the DeKalb County Schools budget by the number of students in the system yields a per student education cost of \$12,336. Of this total per student cost, 38.3% comes from the property tax, or \$4,724 per student. Thus, in consideration of local education costs this is the portion of local educational costs that would be necessary to generate from property taxes to cover the cost of educating a student in the DeKalb County School System. We have used this per student cost in our estimate of educational costs from the future development of PPCE.

The next issue is estimating the number of new DeKalb School students that would be generated from new development at PPCE.

### School Aged Children in Dunwoody

The U.S. Census through its American Community Survey makes current estimates of the number of children in households by cities and counties from baseline data from the 2010 census. Shown below is the estimate of how many children in Dunwoody are enrolled in Kindergarten to 12<sup>th</sup> grade in 2015, which is the most recent data available.

City of Dunwoody School-Aged Children b	y Househol	d Tenure
	Owner	Renter
Duwoody Households with Children Present		
Occupied Housing Units	10,373	9,010
% Households with No Children	64.50%	76.50%
Households with No Children	6,691	6,893
% Households with Children	36.5%	25%
Households with Children	3,786	2,207
% Households with Children 6-17	19.9%	9.2%
Households with Children 6-17	2,064	829
The Proportion of School-Aged Childen in Publ	ic School	
Children 6-17 years old	7,632	
Children 6-17 in public school (73%)	5,571	
The Number of Public School-Aged Children Pe	r Household	by
Tenure		
% of Children 6-17 years old by tenure	0.647	0.353
Children 6-17 years old by tenure	3,605	1,967
Children 6-17 years per household by tenure	0.35	0.22

Source: U.S. Census Bureau: American Community Survey, BAG

As shown above, there are 10,373 owner housing units and 9,010 renter housing units in the City of Dunwoody. Census data for the City indicates 36.5% of owner households have one or more children present and 19.9% of owner households have children who are between the ages of 6 and 17—which roughly conforms to the number of students in Kindergarten through 12<sup>th</sup> grade. Among renter households, 25% have one or more children present and 9.2% have children present between the ages of

Fiscal Impacts to DeKalb County Schools by Development of the Park at Perimeter Center East Grubb Properties, Inc. Page 5



6 and 17 years old. Thus, in Dunwoody there are 2,064 owner households with one or more children between 6 and 17 and 829 renter households with one or more children from 6 to 17 years old present.

In Dunwoody, there are 7,632 children between the ages of 6 and 17. Census data shows that in Dunwoody, 73% of children attend public-school and 27% attend some form of private school. (The proportion of private school students is very high in Dunwoody, at 27%. County-wide, the proportion of private school students is only 12%, likely indicating the many private school choices available to Dunwoody families and their higher incomes allowing more of them to choose a private school option.)

Census data also indicates the <u>number</u> of children present by household tenure. This allows us to estimate the number of public-school students by household tenure using this ratio. As shown in the table above, 65% of the children ages 6 to 17 live in owner-occupied housing and 35% live in rental housing. This means there are 3,605 children aged 6-17 in owner unit, or .35 children per owner unit. Rental households have 1,967 children living with them, or an average of .22 children ages 6 to 17 per rental household in Dunwoody. Thus, overall in the City of Dunwoody there are .35 school aged children in DeKalb County Schools in a typical owner-occupied household and .22 school-aged children in DeKalb County Schools in a typical renter-occupied household.

### The Number of Public-school Students from the Park at Perimeter Center East

The ratios derived above provide an overall method for determining the current ratio of the average number of public-school students in Dunwoody by tenure type. A more precise estimate for the number of public-school students who will reside at PPCE can be made based on data generated for detailed household demographics by tenure, unit type and number of bedrooms in the unit.

This estimate is based on data generated by the Center for Urban Policy Research of Rutgers University in 2006 for the state of Georgia from a study funded by the Fannie Mae Foundation. This data provides the most accurate multipliers for residents and school aged children by tenure and number of bedrooms in the unit, available at the state level. It is based on a special analysis of U.S. Census data. Since the 1970s, the Center for Urban Policy Research at Rutgers University has been recognized nationally for their expertise on fiscal impact analysis, having authored the definitive research on this topic for over four decades under the direction of Dr. George Sternlieb, Dr. Robert Burchell and Dr. David Listokin. We have used these per person and per student multipliers in numerous studies and their results have been confirmed by results in the field.

While the data is now more than a decade old, the critical ratios it is based on change only very gradually over time. For example, the number of persons per household in DeKalb County has essentially remained the same over the past fifteen years, from 2.64 persons per household in 2000 to 2.63 persons per household in 2015 according to the U.S. Census Bureau, indicating the stability in household metrics.

Presented below is an estimate of the number of residents and public-school students that will be living at PPCE once it is completed, according to the development plan outlined earlier. This exhibit shows the number of occupied units per new residential building and, based on the number of those units and their bedroom configuration, estimates the number of residents and school public-school students that will be living in each building and for all residential buildings collectively.

Fiscal Impacts to DeKalb County Schools by Development of the Park at Perimeter Center East Grubb Properties, Inc. Page 6



	Park at Perimeter	r Center East Esti	nated Resid	lents and P	ublic-School Stu	udents	
	Total Units	Occupied Units	Persons/ Unit	Total Persons	School Aged Children/Unit	Total School- Aged Children	Total Public- school Students**
Block A Owner Stacked Flats							
1 bedroom	135	128	1.39	178	0.07	9	
2 bedroom	<u>165</u>	<u>157</u>	1.66	<u>260</u>	0.17	<u>27</u>	
subtotal	300	285		438		36	26
Block E-1 Owner Sta	cked Flats						
1 bedroom	135	128	1.39	178	0.07	9	
2 bedroom	150	143	1.66	237	0.17	24	
3 bedroom*	<u>15</u>	<u>14</u>	1.93	<u>28</u>	0.27	<u>4</u>	
subtotal	300	271		415		37	27
Block E-2 Owner Sta	cked Flats					1, 120	
1 bedroom	135	128	1.39	178	0.07	9	
2 bedroom	150	143	1.66	237	0.17	24	
3 bedroom*	<u>15</u>	<u>14</u>	1.93	<u>28</u>	0.27	4	
subtotal	300	285		442		37	27
Total Residents/Pub	lic-school Students						
	900	841		1,296		110	80

<sup>\*</sup>BAG estimate for total persons/ school-aged children

Bureau

Source: Rutgers University CUPR," Fannie Mae Foundation, Residential Demographic Multipliers (Georgia)", 2006, BAG

Based on the application of the per resident and per pupil multipliers for owner-occupied units by bedroom type, we have estimated that there will be 1,296 residents living in the three residential buildings at PPCE. We estimate there will be 110 public-school students combined from the three residential buildings. Block A will have the lowest number of public-school students since they will not include any three-bedroom units and there will be a significant number of one-bedroom units, which typically generate the fewest school aged children. The condominium units In Block E-1 and Block E-2 will have a slightly higher number of public-school students due to the lower ratio of one-bedroom units and the inclusion of some three-bedroom units, which tend to attract slightly more families.

The reason that the number of public-school students is relatively low compared to the average for Dunwoody overall by tenure type presented earlier, is due to the unique characteristics of the proposed units. As these projections indicate, stacked flat condominiums tend to appeal primarily to two groups: The first are single individuals or couples without children, who are part of the Millennial generation and have not formed families as yet, or the second, Generation X or Baby Boomer households with no children present in the household, often empty nesters or childless couples or "mingles" living together. Also, the

<sup>\*\*</sup> Dunwoody public-school ratio of 73% per U.S. Census

Fiscal Impacts to DeKalb County Schools by Development of the Park at Perimeter Center East Grubb Properties, Inc.



Page 7

sales prices for these units will skew them to more affluent households with incomes in the \$60,000 to \$150,000 range, which tend to be more single, and/or adult-only households.

### The Net Fiscal Impacts to DeKalb County Schools from PPCE Development

This final section of the report estimates the property taxes that will be generated by the PPCE development and compares those revenues to the cost of educating the new public-school students from the development to determine the **net fiscal impact** of the development to DeKalb County Schools.

Shown below is an estimate of the property taxes which will be generated from the PPCE development at build-out. As shown, the construction of the three new residential buildings, and the new office building plus the two existing office buildings which will remain, will generate approximately \$5.8 million in property taxes to the DeKalb County Schools. This represents 1.14% of the total revenue the DeKalb Schools anticipate from property taxes in 2017.

			Park at Perime	ter Center East			
Buildings	Land Use	SF/Units	Development Value /SF/Unit	Appraised Value/SF/Unit	Assessed Value SF/Unit	Taxable Value/SF/Unit	Total
Existing Building	gs						
41 PCE	Office	94,734			\$115.85	\$115.85	\$10,974,933.90
47 PCE	Office	95,298			\$113.06	\$113.06	\$10,774,391.88
Subtotal Existing	Development						\$21,749,325.78
New Developme	ent						
	Owner Stacked						
Block A	Flats	300	\$400,000	\$400,000	\$160,000	\$147,500	\$44,250,000
Block E	Office Owner Stacked	500,000	\$425	\$375	\$150	\$150	\$75,000,000
Block E-1	Flats Owner Stacked	300	\$383,500	\$450,000	\$180,000	\$167,500	\$50,250,000
Block E-2	Flats	300	\$425,000	\$500,000	\$200,000	\$187,500	\$56,250,000
<b>Subtotal New D</b>	evelopment						\$225,750,000
<b>Total Developm</b>	ent Value						\$247,499,326
Estimated Prope	erty Taxes DeKalb Cou	nty Schools					
DeKalb County	Millage Rate						Property Taxes
Schools	0.023380						\$5,786,534.24

Source: DeKalb Tax Commissioner property data base, BAG

As the proposed redevelopment of PPCE could take as long as a decade to complete, both the growth in new school revenues and public-school enrollment will be a gradual process, occurring as each building is constructed and occupied over the next ten years.

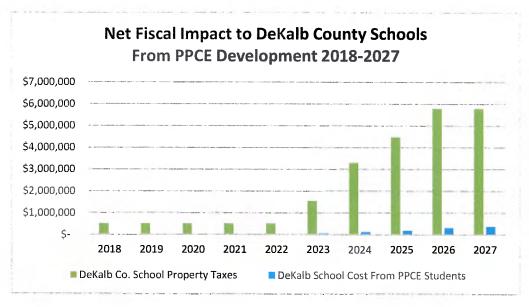
Fiscal Impacts to DeKalb County Schools by Development of the Park at Perimeter Center East Grubb Properties, Inc. Page 8



We have prepared a ten-year forecast for the annual net fiscal impact to the schools over the period to understand the potential growth in revenues and public educational costs and their net fiscal impact to DeKalb County Schools. As shown on the following page, over the next ten years the redevelopment of PPCE will generate an estimated \$23.4 million in property tax revenues to DeKalb County Schools—increasing from \$508,000 in the first year to \$5.8 million at build-out in the tenth year.

Over the ten-year period the number of public-school students will increase from zero in the initial years to 110 by the tenth year, an average growth of 11 students per year over the period. The educational costs associated with the new public-school students covered by local property taxes will increase from zero in the first five years to \$378,140 per year by the tenth year—for a cumulative educational cost of \$1.06 million over the period.

Thus, the net fiscal impact (the increase in school revenue minus educational costs) to DeKalb County Schools from new public-school students from PPCE will be very positive, with a surplus of \$22.4 million over the ten-year period. And, over the ten-year period there will be a positive net fiscal impact in each year.



Please call if you have any questions regarding this analysis. We appreciated the opportunity to work for Grubb Properties, Inc. on this assignment.

Very truly yours,

Kenneth D. Bleakly Jr

Kenneth D. Bleakly, Jr. Founder/Chairman

Fiscal Impacts to DeKalb County Schools by Development of the Park at Perimeter Center East Grubb Properties, Inc.

Page 9



			Park	rk at Per	imeter C	enter Ea	st Increme	ental De	Kalb Co.	School Fi	scal Imp	at Perimeter Center East Incremental DeKalb Co. School Fiscal Impacts 2018-2027	27					
	:-[	2018	2019		2020		2021	X	2022	2023		2024		2025	2026		2027	Cumulative
Existing Office Taxable Value	· (2)	21,749,392	\$ 21,745	3,392 \$	21,749,3	92 \$ 26	1,749,392	\$ 21,7	749,392	\$ 21,745	3,392 \$	21,749,392	S.	21,749,392 \$	\$ 21,749,392 \$ 21,749,392 \$ 21,749,392 \$ 21,749,392 \$ 21,749,392 \$ 21,749,392 \$ 21,749,392 \$ 21,749,392 \$ 21,749,392	\$ 5	1,749,392	
New Development Taxable Values																		
Block A Owner										\$ 44,250,000	\$ 000'0	44,250,000	ŝ	44,250,000 \$ 44,250,000 \$	\$ 44,250,000 \$		44,250,000	
Block E Office											¢3·	75,000,000	\$	75,000,000 \$ 75,000,000 \$	3 75,000,000	s)	75,000,000	
Block F-1 Owner													s)	50,250,000 \$	\$ 50,250,000	s,	50,250,000	
Block E-2 Owner														s	\$ 56,250,000	v>	56,250,000	
Total Taxable Value	s)	21,749,392	\$ 21,749	3,392 \$	21,749,3	92 \$ 2	1,749,392	\$ 21,	749,392	5 65,99	3,392 \$	140,999,392	47-	191,249,392 \$	\$ 21,749,392 \$ 21,749,392 \$ 21,749,392 \$ 21,749,392 \$ 21,749,392 \$ 65,999,392 \$ 140,999,392 \$ 191,249,392 \$ 247,499,392	\$ 24	7,499,392	
School Property Taxes	s	508,501 \$ 508,501	\$ 506	3,501 \$		508,501 \$	508,501 \$		508,501	\$ 1,545	\$ 990'8	508,501 \$ 1,543,066 \$ 3,296,566 \$	44	4,471,411 \$	5,786,536	s	5,786,536	5,786,536 \$ 23,426,618
Estimated Public Students																		
Existing Office		0		0		0	0		0		0		0	0	0	_	0	
Block A Owner											13	2	56	26	26		26	
Block E Office													0	0	0	_	0	
Block E-1 Owner														13	77		27	
Block E-2 Owner															13		27	
Total Public Students		0		0		0	0		0		13	2	26	39	99		80	
DeKalb Schools Per Pupil Property Taxes	s	4,724	vs.	4,724 \$	4,7	4,724 \$	4,724	vs	4,724	.s.	4,724 \$	4,724	s	4,724 \$	4,724	47	4,724	
DeKalb School Cost From PPCE Students	s).	,	9	47-	•	s)s	,	s,	r	\$ 63	61,412 \$	122,824	es.	184,236 \$	3 312,004	97-	378,140	378,140 \$ 1,058,615
Net Fiscal Impact (Surplus) to DeKalb Schools Source South Democrates BAG	ss.	508,501 \$		508,501 \$	508,501	\$ 105	508,501	رب د	508,501 \$		1,481,654 \$	3,173,742	es:	4,287,175 \$	5,474,532	s.	5,408,396	5,408,396 \$ 22,368,003
מסמורה. תומכם היסובים מהם, משם																		

Fiscal Impacts to DeKalb County Schools by Development of the Park at Perimeter Center East Grubb Properties, Inc. Page 10



#### Terms and Conditions Governing this Research and Report

Accuracy of Report: Every reasonable effort will be made to ensure that the data developed in this assignment reflect the most accurate and timely information possible and is believed to be reliable. This consulting assignment will be based on estimates, assumptions and other information developed by Bleakly Advisory Group ("BAG") from its independent research efforts, general industry knowledge and consultations with the client and its representatives for this assignment. No responsibility is assumed for inaccuracies in reporting by the client, its agents or representatives or any other data source used in preparing or presenting this study. The research and reports are based on information that is current as of the date of the report. BAG assumes no responsibility to update the information after the date of the report. The research may contain prospective financial information, estimates or opinions that represent our view of reasonable expectations at a particular point in time, but such information, estimates or opinions are not offered as predictions or as assurances that a particular outcome will occur. Actual results achieved during the period covered by our prospective analysis may vary from those described on our research and report and variations may be material. Therefore, nor warranty or representation is made by BAG that any of the projected values or results contained in the work product from this assignment will actually be achieved.

**Usage of Report:** The research product may not be used, in whole or in part, in any public or private offering of securities or other similar purpose by the client without first obtaining the prior written consent of BAG.

**Termination**: Should you determine to terminate this agreement for any reason you agree to so notify BAG via letter and agree to pay for work completed by BAG up to the date of the notification of termination.

Entirety of Agreement: The terms and conditions of this agreement embody the entirety of the agreement and understanding between the parties hereto and there are no other agreements and understandings, oral or written, with reference to the matter hereof that are not merged herein and superseded hereby. No alternation, change or modification of the terms of the agreement shall be valid unless made in writing and signed by both parties.

**Dispute Resolution:** If a dispute arises out of or related to this agreement, or the breach thereof, the parties will attempt to settle the matter through amicable discussion. If no agreement can be reached, the parties agree to use mediation before resorting to a judicial forum. The cost of the third-party mediator will be shared equally by the parties.

*Limitation of Liability:* The client agrees that as a result of any mediation or legal action resulting from this assignment BAG's maximum liability is limited to the fees it receives for the assignment.

Governing Law: The agreement shall be governed by the laws of the State of Georgia.

Troutman Sanders LLP 600 Peachtree Street NE, Suite 3000 Atlanta, GA 30308-2216

troutman.com



David C. Kirk david.kirk@troutman.com

September 4, 2018

#### **VIA HAND DELIVERY**

Mr. John Olson, AICP, Planning Manager Department of Community Development City of Dunwoody 4800 Ashford Dunwoody Road Dunwoody, Georgia 30338

Re: Rezoning Application for 41, 47 & 53 Perimeter Center East ("The Park at Perimeter Center East")

Dear Mr. Olson:

On behalf of the property owner PCE Atlanta Office, LLC, a Delaware limited liability company (the "Owner"), and Grubb Properties (the "Applicant"), I am pleased to provide for review by the City of Dunwoody an application to rezone the above-referenced property (the "Subject Property") from its current O-I (Office-Institutional) zoning classification to the PC-2 (Perimeter Center District, Subarea 2) zoning classification, pursuant to Section 27-87 of the City of Dunwoody Zoning Ordinance (the "Zoning Ordinance"). In addition, because the proposed project is of sufficient scale to warrant a Development of Regional Impact ("DRI") review, I also am submitting under separate cover a Special Land Use Permit ("SLUP") application for the DRI, as required by Section 27-104(f)(2) of the Zoning Ordinance. Finally, in order to create the desired urban character for the project, a SLUP application is included to adjust the "Build-to Zone" for a General Building from 10' - 30' as set forth in the Table contained in Section 27-105(b)(2)b. of the Zoning Ordinance to 0' - 30' to accommodate the desired design. This rezoning and related SLUPs will provide for the redevelopment of the Subject Property, which currently contains three low-rise office buildings and an extensive surface parking field with limited pedestrian amenities, into a vibrant mixed-use development providing an attractive, sustainable, functional and bicycle/pedestrian-friendly environment; a mix of Class A office, residential, and active streetfront uses; along with adequate structured and on-street parking, and including significant associated green space, the centerpiece of which will be a new 2-acre park.

As you know, Grubb Properties submitted a similar application approximately a year ago but withdrew it in light of concerns expressed regarding both the scale of the project and its modest rental housing component. This application both reduces the scale of the proposed project and eliminates the rental housing element, while retaining the many community amenities included as part of the original proposal.



Included with this letter are a completed Rezoning Application bearing all necessary notarized signatures and affidavits of the Owner and Applicant as well as the following materials required by the City of Dunwoody.

- A Conceptual Site Plan and a preliminary Conceptual Landscape Plan containing all information required by Section 27-87(c)(2) of the City of Dunwoody's Zoning Ordinance, (Exhibit "A");
- A Survey (including a Tree Survey) and Legal Descriptions of the Subject Property (Exhibit "B");
- A Proposed Project Phasing Plan showing the anticipated sequence of Project construction (Exhibit "C");
- A Neighbor Communications Summary Report (Exhibit "D");
- A Completed Environmental Site Analysis Form (Exhibit "E");
- A Pedestrian Circulation Plan (Exhibit "F");
- A Conceptual Project Rendering and Elevation Drawing (Exhibit "G");
- Road Section Drawings (Exhibit "H");
- A Preliminary List of Sustainability Measures Proposed to be Employed by the Project (Exhibit "I");
- A Trip Generation Comparison Memorandum prepared by Kimley-Horn and a letter from Andrew Smith of the Atlanta Regional Commission confirming the DRI Review performed for the previous proposal (DRI #2691) remains valid for the current proposal (Exhibit "J");
- An updated Public School Impact Analysis commissioned by the Applicant and prepared by Bleakly Advisory Group (Exhibit "K"); and
- A check payable to the City of Dunwoody for the rezoning fee of \$2,000, along with the sign fee of \$270.

As is the case with any proposal of this nature, the Owner and Applicant acknowledge changes are likely to be made to the conceptual site plan for the proposed redevelopment, both through interaction with staff, City officials, and the community, as well as from ongoing internal reviews and coordination with other agencies having review authority over various aspects of the redevelopment project.



#### **Description of the Proposed Project**

The proposed project (the "Project") consists of the redevelopment of a 19.4-acre tract that currently contains three multi-story office towers and associated surface parking into a unified and vibrant mixed-use development. Two of the existing buildings, comprising 191,852 square feet of office space, will remain. One existing 92,686 square foot office building eventually will be demolished. New development will consist of a new office building containing up to 500,000 square feet of Class A office space; 4 new residential buildings; along with associated active streetfront space, structured parking (including one parking structure incorporating townhome units along its street frontage), streetscape, landscape, green space, and bicycle/pedestrian improvements. In total, the project is proposed to include up to 900 residential units, all of which will be "for sale" units. As shown in Exhibit "C," the Project will be developed in phases. Elimination of the previously proposed rental residential component of the development will require the presale of approximately fifty percent (50%) of the units in a building before a lender is likely to provide financing for that residential building. As such, the timing of project implementation is tied to factors not under the Applicant's control (i.e., market demand and financing institutions) and, unfortunately, no reasonable security can be offered as to a start date as it is not under the Applicant's control. Once construction begins, it is anticipated Project build-out will be achieved in approximately ten years, depending on the ongoing availability of financing for the residential units and other market conditions.

The Subject Property currently is zoned O-I (Office-Institutional), which places undesirable limitations on site design and development. In order to redevelop the Subject Property in the proposed unified manner and provide the flexibility for the Project to reflect the emerging vision of the Perimeter Center area as a pedestrian-friendly, mixed-use environment with connectivity to other destinations in the area, the Applicant respectfully requests the Subject Property be rezoned to the PC-2 (Perimeter Center District, Subarea 2) zoning classification.

### **Zoning Map Amendment Review and Approval Criteria**

As set forth in Section 27-335(b) of the Zoning Ordinance, proposed Zoning Map Amendments are evaluated in light of the following review and approval criteria.

### a. Whether the zoning proposal is in conformity with the policy and intent of the comprehensive plan.

The proposed Project conforms to the vision, goals, and intent of the City of Dunwoody's 2015 – 2035 Comprehensive Plan (the "Plan") and, in particular, a number of the Plan's overarching goals and portions of the Plan addressing the Perimeter Center Character Area. The proposed Project supports the vision of the Plan to help make Dunwoody a "dynamic, innovative community, where individuals, families, and businesses can thrive through all stages of life and career" through the creation of a mixed-use, pedestrian-friendly development containing first-class office, residential, and active streetfront space in an attractive, sustainable, walkable environment with easy access to other transportation modes. These elements of the Project support the Plan's overarching goals to "nurture Dunwoody as a place to locate and grow business," to "increase connectivity and enhance transportation options for all forms of travel," and to "maintain a commitment to sustainable practices." The current extensive field of



surface parking on the Subject Property will be eliminated as part of the redevelopment, thus satisfying another stated goal of the Plan, to "transform target redevelopment areas," such as the Perimeter Center area. The residential component, the Project's green space, other Project amenities, and proximity to the Perimeter Center core area will support the Plan's goal of "making aging in place a more achievable reality."

The design of the proposed Project will foster pedestrian and bicycle movements both internally and through the Subject Property to nearby transit, retail, restaurant, and housing opportunities, while providing easily accessible and safe off-street parking for automobile commuters and visitors. As shown in the project renderings attached as Exhibit "G" and as required by the Perimeter Center Overlay District's regulations, the proposed Project also will support the Plan's call for high-quality design and materials. The Plan's vision for the addition of public gathering spaces and green space will be satisfied through the creation of a mix of landscaped and hardscaped plazas, outdoor spaces, as well as new landscaped private streets including bike lanes and multi-use paths within the Project that will provide pedestrian linkages to existing and proposed civic and green space in the surrounding area. The centerpiece of the Project, a 2-acre park space, will offer much-needed green space to occupants of the Project, visitors, and the public at large, thus supporting the goal of the Plan to "expand the City's parks and green space."

In addition to its conformity with the Plan's policy and intent, the proposed Project also satisfies a number of the goals and objectives of the Perimeter Center Livable Centers Initiative Study (the "LCI Study") and updates performed by the City in cooperation with the DeKalb Perimeter Community Improvement District ("DPCID"). The proposed Project will provide internal pedestrian connectivity between the office, residential, and other components of the development. In addition, pedestrian improvements will enhance pedestrian and green space connectivity external to the Project to other nearby developments, the MARTA rail and bus transit system, and the emerging network of parks in the area, including the future "Perimeter Center East Park" located just to the east of the Project.

Replacement of the extensive surface parking lot on the Subject Property with a vibrant, integrated, mixed-use development will stand as a model for retrofitting sites developed using outdated suburban models that favored single-occupant vehicle traffic and ignored the potential benefits of a vibrant pedestrian environment and adequate green space. The proposed Project will provide a sense of place for workers, residents, and visitors to the development through plazas, walkways, multi-use trails, green space, and an active pedestrian environment. Overall, the proposed Project intends to transform the Subject Property from an under-utilized suburban office model to a vibrant urban environment that takes advantage of and enhances both internal and external connections to transit and other nearby developments.

# b. Whether the zoning proposal will permit a use that is suitable in view of the use and development of adjacent and nearby properties.

The zoning proposal will allow for uses that are not only suitable in light of the use and development of adjacent and nearby properties but also compatible with and supportive of the use and development of such properties. Adjacent and nearby properties currently are developed to include primarily a mix of office buildings and multi-family residential buildings. A town home development located directly across Perimeter Center East from the proposed park



space is currently under construction as well. The proposed use of the Subject Property as a high-quality mixed-use development will provide job opportunities for those living in nearby residential developments; recreational opportunities for nearby residents and workers alike; and enhanced pedestrian and bicycle connectivity within the Project itself and to nearby developments and transit services.

# c. Whether the property to be affected by the zoning proposal has a reasonable economic use as currently zoned.

While the Subject Property has some economic use as currently zoned in the O-I classification, such current zoning unnecessarily limits the Owner's and Applicant's ability to create the type of development proposed herein that will support and help achieve the City's goals as expressed in the Plan and benefit the City and its residents as a whole, in addition to the Owner.

# d. Whether the zoning proposal will adversely affect the existing use or usability of adjacent or nearby property.

The zoning proposal will have no adverse impact on adjacent or nearby properties and, in fact, will enhance the use, usability, and value of such properties by allowing for the creation of a high-quality mixed-use development that will provide job opportunities, accessible housing, increased green space, and enhanced pedestrian and bicycle connections to points within the Project, to surrounding developments in the Perimeter Center Character Area, and to nearby transit.

# e. Whether there are other existing or changing conditions affecting the use and development of the property that provide supporting grounds for either approval or disapproval of the zoning proposal.

As the Perimeter Center area has evolved into the premier business location in the Atlanta region, the density of development has increased and a more urban development form has emerged, both through the natural progression of development and through the guiding hand of a regulatory environment that encourages mixed-use development and greater pedestrian connectivity.

In addition, the regulatory environment has evolved, with the City, the DeKalb Perimeter Community Improvement District and stakeholders in the area developing new zoning regulations, including both the PC-2 regulations and the Perimeter Center Overlay District regulations, intended to transform the Perimeter Center area into a vibrant activity center that is livable and pedestrian-friendly. This Project supports the City's goals of attractive building design, enhanced residential and employment opportunities, and active street-level and pedestrian amenities in the Perimeter Center area. The Owner and Applicant respectfully submit the proposed Project is consistent with these regulatory changes and supports the vision such policies and regulations are intended to achieve.



f. Whether the zoning proposal will adversely affect historic buildings, sites, districts, or archeological resources.

There are no known historic buildings, sites, districts or archeological resources on or adjacent to the Subject Property. Accordingly, the zoning proposal will have no adverse effect on any such historic or archeological resources.

g. Whether the zoning proposal will result in a use that will or could cause an excessive or burdensome use of existing streets, transportation facilities, utilities, or schools.

The zoning proposal will not result in a use that overburdens surrounding streets, transportation facilities, utilities, or schools. In connection with the previously submitted application, the impact of the proposed development on surrounding transportation facilities was thoroughly evaluated under the Development of Regional Impact ("DRI") Review process. The results of the DRI Review were previously provided to the City and remain valid, according to the Atlanta Regional Commission (please see Exhibit "J"). Enhancements to the pedestrian and bicycle network provided in connection with the Project will allow workers and visitors alike to walk or bike to and from nearby residential and commercial developments. Utilities such as water, sewer, natural gas, electricity, and telecommunications are available in the area and are believed to have sufficient capacity to serve the proposed development.

With regard to the anticipated impact on area schools, the applicant commissioned an independent analysis of the Project's impact on nearby public schools. A document containing the results of that analysis is attached hereto as Exhibit "K" and reports the conclusion that, among other things, the Project will add only 110 students over a ten-year period and will have a "very substantial net positive fiscal impact" on the DeKalb County school system.

As demonstrated above and through the accompanying documentation, the Applicant respectfully submits the proposed Zoning Map Amendment requested in connection with this Project fully meets the review and approval criteria established by the City. Should you believe any additional information would be helpful to your review of this application, please do not hesitate to let me know and I will work with our team to respond in a timely manner.

#### Conclusion

Accordingly, on behalf of the Applicant and Property Owner, I respectfully request the approval of this request to rezone the Property from its current O-I classification to the proposed PC-2 classification, as well as the approval of the accompanying Special Land Use Permit applications. I appreciate your thoughtful consideration of this request, I would be happy to answer any questions you may have, and I look forward to working with you on this exciting and important redevelopment project.

Yours very truly,

David C. Kirk

Attachments

# **AMENDMENT APPLICATION**



### **Community Development**

4800 Ashford Dunwoody Road | Dunwoody, GA 30338 Phone: (678) 382-6800 | Fax: (770) 396-4828

Grubb Properties, Inc. David C. Kirk (Attorney for Applicant)
nders LLP, 600 Peachtree Street, Suite 3000, Atlanta, GA 30308
Fax: 404-962-6794 Email: david.kirk@troutman.com
ce date (required): July 31, 2018
:□ Check here if same as applicant
PCE Atlanta Office, LLC
Grubb Properties, 4601 Park Road, Suite 450, Charlotte, NC 28209
Fax: N/A Email: poshaughnessy@grubbproperties.com
on:
47, 53 Perimeter Center East Parcel ID: 18 347 03 019
ation: O-I 18 347 03 008
ification: PC-2
st of my knowledge, this amendment application form is correct and complete. If additional materials at I understand that I am responsible for filing additional materials as specified by the City of Dunwood hat I, the applicant (if different), am authorized to act on the owner's behalf, pursuant to this application $I$
David C. Kirk (Attorney for Applicant), Troutman Sanders LLP
Date: 8 31 2018
H. Martin H. Mar
i - C

# Additional Property Owner(s) Notarized Certification



### **Community Development**

4800 Ashford Dunwoody Road | Dunwoody, GA 30338 Phone: (678) 382-6800 | Fax: (770) 396-4828

I hereby certify that to the best of my knowledge, this amendment form is correct and complete. If additional materials are determined to be necessary, I understand that I am responsible for filing additional materials as specified by the City of Dunwoody Zoning Ordinance. I certify that the applicant(s) (if different) are authorized to act on my behalf, pursuant to this application and associated actions.

Property Owner (	If Applicable):	a X	
Owner Name: PCE	Atlanta Office, LLC		
Signature:		Date	: 8/29/18
Address: c/o Grubb Pro	perties, 4601 Park Road, Suite 450, Ch		
Phone: 704-372-5616	Fax: N/A	Email: poshaughnessy	/@grubbproperties.com
Sworn to and subscrib	ed before me this 29	Day of Avorust	20 18
Notary Public: Bec	lcy C. Alcione	Notary	Alcione Public urg County Arolina Expires 2/12/2022
Property Owner (	If Applicable):		
Owner Name:			
			:
and the second s			
	Fax:		
Sworn to and subscrib	ed before me this	Day of	, 20
Notary Public:			
2 1 2 2 2 2 2 2 2 2 2 2 2 2 2 2 2 2 2 2			
Property Owner (	If Applicable):		
Owner Name:			
			: <u> </u>
Address:			
Phone:	Fax:	Email:	
Sworn to and subscrib	ed before me this	Day of	, 20
Notary Public:			



# **Additional Applicant Notarized Certification**

### **Community Development**

4800 Ashford Dunwoody Road | Dunwoody, GA 30338 Phone: (678) 382-6800 | Fax: (770) 396-4828

I hereby certify that to the best of my knowledge, this application form is correct and complete. If additional materials are determined to be necessary, I understand that I am responsible for filing additional materials as specified by the City of Dunwoody Zoning Ordinance. I certify that I, the applicant (if different), am authorized to act on the owner's behalf, pursuant to this application and associated actions.

.0
.0
20

### Campaign Disclosure Ordinance



### **Community Development**

4800 Ashford Dunwoody Road | Dunwoody, GA 30338 Phone: (678) 382-6800 | Fax: (770) 396-4828

Campaign Disclosure Ordinance

Please read the law and complete the Campaign Disclosure Statement on the following page if you are requesting an amendment.

GA Citation/Title
GA Code 36-67A-3, Disclosure of campaign contributions
\*38069 Code, 36-67A-3

CODE OF GEORGIA TITLE 36. LOCAL GOVERNMENT PROVISIONS APPLICABLE TO COUNTIES AND MUNICIPAL CORPORATIONS CHAPTER 67A. CONFLICT OF INTEREST IN ZONING ACTIONS (Current through 2000 General Assembly)

36-67A-3 Disclosure of campaign contributions.

- a) When any applicant for rezoning action has made, within two years immediately preceding the filing of that applicant's application for the rezoning action, campaign contributions aggregating \$250.00 or more to a local government official who will consider the application, it shall be the duty of the applicant to file a disclosure report with the governing authority of the respective local government showing:
  - 1) The name and official position of the local government official to whom the campaign contribution was made; and
  - 2) The dollar amount and description of each campaign contribution made by the applicant to the local government official during the two years immediately preceding the filing of the application for the rezoning action and the date of each such contribution.
- b) The disclosures required by subsection (a) of this Code section shall be filed within ten days after the application for the rezoning action is first filed.
- c) When any opponent of a rezoning action has made, within two years immediately preceding the filing of the rezoning action being opposed, campaign contributions aggregating \$250.00 or more to a local government official of the local government which will consider the application, it shall be the duty of the opponent to file a disclosure with the governing authority respective local government showing:
  - 1) The name and official position of the local government official to whom the campaign contribution was made; and
  - 2) The dollar amount and description of each campaign contribution made by the opponent to the local government official during the two years immediately preceding the filing of the application for the rezoning action and the date of each such contribution.
- d) The disclosure required by subsection ( c) of this Code section shall be filed at least five calendar days prior to the

first hearing by the local government of any of its agencies on the rezoning application.

(Code 1981, 36-67A-3, enacted by Ga. L. 1986, p. 1269, 1; Ga. L. 1991, p. 1365, 1; Ga. L. 1993, p. 91, 36.)

Official Code of Georgia Annotated Copyright 1982 - 2000 State of Georgia.

# Campaign Disclosure Statement

Applicant / Qwner:

Signature:

Address:



### **Community Development**

4800 Ashford Dunwoody Road | Dunwoody, GA 30338 Phone: (678) 382-6800 | Fax: (770) 396-4828

Have you, within the two years immediately preceding the filing of
this application, made campaign contributions aggregating \$250.00
or more to a member of the City of Dunwoody City Council or a
member of the City of Dunwoody Planning Commission?

c/o Grubb Properties, 4601 Park Road, Suite 450, Charlotte, NC 28209

□ YES NO

Date:

	If the answer abo	ove is yes, please complete the	following section:	
Date	Government Official	Official Position	Description	Amount
				%
				-
				****

Dan Schumacher, on behalf of PCE Atlanta Office, LLC

# Campaign Disclosure Statement



### **Community Development**

4800 Ashford Dunwoody Road | Dunwoody, GA 30338 Phone: (678) 382-6800 | Fax: (770) 396-4828

Have you, within the two years immediately preceding the filing of
this application, made campaign contributions aggregating \$250.00
or more to a member of the City of Dunwoody City Council or a
member of the City of Dunwoody Planning Commission?

TYES NO

* Applicant	/ Owner:	David (	C. Kirk	Attorn	ey for	Ace	licant	
Signature:	Du	JC. K	ili			Date:_	8/31/	2018
Address: 600	Peacht.	nee Street	NE, S	vite 30	00, A	Hanta	L, George	in 30308

If the answer above is yes, please complete the following section:

Date	Government Official	Official Position	Description	Amount
		74.81.		
			**	
			-	
	-			
	· · · · · · · · · · · · · · · · · · ·			
1				

# Thresholds for Additional Studies, Reports, & Forms



#### **Community Development**

4800 Ashford Dunwoody Road | Dunwoody, GA 30338 Phone: (678) 382-6800 | Fax: (770) 396-4828

**Traffic Impact Study:** When a project equals or exceeds the thresholds listed below, a Traffic Impact Study must be submitted. The Traffic Impact Study shall be prepared by a qualified traffic engineer or transportation planner in accordance with professional practices.

Th	resholds for Traffic Impact Study
Use	Size
Single family residential	500 units
Multi-family residential	700 units
Office	300,000 square feet
Hospital	375 beds
Commercial	175,000 square feet
Hotel / Motel	600 rooms
Industrial	500,000 square feet
Any mixed-use development that exceeds 500	peak hours trips as based on the standards of the Institute of Transportation
Engineers (ITE) Handbook.	•

**Development of Regional Impact (DRI):** The Department of Community Affairs (DCA) has formulated development thresholds as listed on the next page. When a development meets or exceeds the thresholds, the Atlanta Regional Commission (ARC) and the Georgia Regional Transportation Authority (GRTA) shall review the project concurrently. Applicants shall first file the rezoning/use permit request with the City of Dunwoody. After the ARC/GRTA findings are complete, the rezoning/use permit request will be placed on the next available appropriate agenda. It is the applicant's responsibility to contact and follow all ARC and GRTA review procedures. For details, contact the ARC at <a href="www.georgiaplanning.com/planners/dri/">www.georgiaplanning.com/planners/dri/</a> and GRTA at <a href="www.grta.org/dri/home/htm">www.grta.org/dri/home/htm</a> or at 404-463-3000.

Development of Regional Impact – Tiers and Development Thresholds	
Type of Development	Metropolitan Region
Office	Greater than 400,000 square feet
Commercial	Greater than 300,000 square feet
Wholesale & Distribution	Greater than 500,000 square feet
Hospitals and Health Care Facilities	Greater than 300 new beds; or generating more than 375 peak hour vehicle trips per day
Housing	Greater than 400 new lots or units
Industrial	Greater than 500,000 gross square feet; or employing more than 1,600 workers; or covering more than 400 acres
Hotel	Greater than 400 rooms
Mixed Use	Gross square feet greater than 400,000 (with residential units calculated at 1,800 sq. ft. per unit toward the total gross sq. ft.); or covering more than 120 acres; or if any of the individual uses meet or exceed a threshold as identified herein
Airports	All new airports, runways and runway extensions
Attractions and Recreational Facilities	Greater than 1,500 parking spaces or a seating capacity of more than 6,000
Post Secondary Schools	New school with a capacity of more than 2,400 students; or expansion by at least 25% of capacity
Waste Handling Facilities	New facility or expansion of use of existing facility by 50% or more
Quarries, Asphalt and Cement Plants	New facility or expansion of existing facility by 50%
Wastewater Treatment Facilities	New facility or expansion of existing facility by 50%
Petroleum Storage Facilities	Storage greater than 50,000 barrels if within 1,000 feet of any water supply; otherwise storage capacity greater than 200,000 barrels
Water Supply Intakes/Reservoirs	New facilities
Intermodal Terminals	New facilities
Truck Stops	A new facility with more than three diesel fuel pumps; or containing a half acre of truck parking or 10 truck parking spaces
Any other development types not identified above (includes parking facilities)	1,000 parking spaces

**Environmental Impact Report:** Projects having any appreciable impact on the environment --either on site or in the region-- as a result of this proposed action may be required to submit an Environmental Impact Report detailing the impact as a result of the proposed project, and the attenuation measures (Erosion/Sediment Control Plan, water quality devices, noise & lighting barricades, etc.) proposed.

# **Environmental Site Analysis (ESA) Form**



### **Community Development**

4800 Ashford Dunwoody Road | Dunwoody, GA 30338 Phone: (678) 382-6800 | Fax: (770) 396-4828

Analyze the impact of the proposed rezoning and provide a written point-by-point response to Points 1 through 3:


1. <u>CONFORMANCE WITH THE COMPREHENSIVE PLAN</u>. Describe the proposed project and the existing environmental conditions on the site. Describe adjacent properties. Include a site plan that depicts the proposed project.

Describe how the project conforms to the Comprehensive Land Use Plan. Include the portion of the Comprehensive Plan Land Use Map which supports the project's conformity to the Plan. Evaluate the proposed project with respect to the land use suggestion of the Comprehensive Plan as well as any pertinent Plan policies.

- 2. **ENVIRONMENTAL IMPACTS OF THE PROPOSED PROJECT.** For each environmental site feature listed below, indicate the presence or absence of that feature on the property. Describe how the proposed project may encroach or adversely affect an environmental site feature. Information on environmental site features may be obtained from the indicated source(s).
  - a. Wetlands
    - U. S. Fish and Wildlife Service, National Wetlands Inventory (http://wetlands.fws.gov/downloads.htm)
    - Georgia Geologic Survey (404-656-3214)
    - Field observation and subsequent wetlands delineation/survey if applicable
  - b. Floodplain
    - Federal Emergency Management Agency (<a href="http://www.fema.org">http://www.fema.org</a>)
    - Field observation and verification
  - c. Streams/stream buffers
    - Field observation and verification
  - d. Slopes exceeding 25 percent over a 10-foot rise in elevation
    - United States Geologic Survey Topographic Quadrangle Map
    - Field observation and verification
  - e. Vegetation
    - United States Department of Agriculture, Nature Resource Conservation Service
      - Field observation
  - f. Wildlife Species (including fish)
    - United States Fish and Wildlife Service
    - Georgia Department of Natural Services, Wildlife Resources Division, Natural Heritage Program
    - Field observation
  - g. Archeological/Historical Sites
    - Historic Resources Survey
    - Georgia Department of Natural Resources, Historic Preservation Division
    - Field observation and verification
- 3. **PROJECT IMPLEMENTATION MEASURES**. Describe how the project implements each of the measures listed below as applicable. Indicate specific implementation measures required to protect environmental site feature(s) that may be impacted.
  - a. Protection of environmentally sensitive areas, i.e., floodplain, slopes exceeding 25 percent, river corridors.
  - b. Protection of water quality
  - c. Minimization of negative impacts on existing infrastructure
  - d. Minimization on archeological/historically significant areas
  - e. Minimization of negative impacts on environmentally stressed communities where environmentally stressed communities are defined as communities exposed to a minimum of two environmentally adverse conditions resulting from public and private municipal (e.g., solid waste and wastewater treatment facilities, utilities, airports, and railroads) and industrial (e.g., landfills, quarries and manufacturing facilities) uses.
  - f. Creation and preservation of green space and open space
  - g. Protection of citizens from the negative impacts of noise and lighting
  - h. Protection of parks and recreational green space
  - i. Minimization of impacts to wildlife habitats

### Exhibit A

Conceptual Site Plan and Conceptual Landscape Plan





### Exhibit B

Survey (including Tree Survey) and Legal Descriptions Tract 1 Building 41

ALL THAT TRACT or parcel of land lying and being in Land Lot 347 of the 18th District of DeKalb County, Georgia and being more particularly described as follows:

COMMENCING at a point the intersection formed by the Southerly right of way of the North leg of Perimeter Center East (variable right of way) and the Easterly right of way of Ashford-Dunwoody Road (120 foot right of way);

Thence proceed Easterly and Southeasterly along the Southerly and Southwesterly right of way of the North leg of Perimeter Center East (variable right of way) for a distance of 2112.32 feet to 1/2" rebar found and the true POINT OF BEGINNING of the parcel herein described;

Thence by the next four courses continuing along said Perimeter Center East right-of-way line, on a curve to the right having a radius of 369.327 feet on arc distance of 85.90 feet (said arc having a chord distance of 85.71 feet on a bearing of South 24 degrees 25 minutes 45 seconds East and a central angle of 13 degrees 19 minutes 36 seconds) to on iron pin set;

Thence South 17 degrees 45 minutes 58 seconds East a distance of 33.01 feet to an Iron pin set: Thence on a curve to the right having a radius of 417.658 feet on arc distance of 255.10 feet (said arc having a chord distance of 251.15 feet on a bearing of South 00 degrees 19 minutes 08 seconds East and a central angle of 34 degrees 59 minutes 42 seconds) to a 1/2" rebar found;

Thence South 17 degrees 13 minutes 42 seconds West a distance of 91.97 feet to a 1/26 rebar found at the northeasterly comer of lands now or formerly of RB 41/47 PCE LLC;

Thence by the next five courses along said RB 41/47 PCE LLC lands, South 88 degrees 51 minutes 29 seconds West a distance of 463.26 feet to an iron pin set;

Thence North 01 degrees 09 minutes 30 seconds West a distance of 79.45 feet to a MAG nail found; Thence South 89 degrees 00 minutes 27 seconds West a distance of 88.51 feet to a MAG nail found; Thence North 00 degrees 59 minutes 59 seconds West a distance of 30.49 feet to a MAG nail found; Thence South 88 degrees 59 minutes 04 seconds West a distance of 218.65 feet to a 1/2" rebar found on the easterly line of lands now or formerly of EQR-Lincoln Perimeter Center LLC:

Thence by the next three courses along said EQR-Lincoln Perimeter Center LLC lands, North 00 degrees 55 minutes 02 seconds East a distance of 235.31 feet to a 1/2" rebar found; Thence North 84 degrees 05 minutes 32 seconds East a distance of 614.68 feet to a 1/2M rebar found Thence North 68 degrees 20 minutes 27 seconds East a distance of 148.01 feet to the POINT OF BEGINNING and containing within said bounds 6.3226 acres of land,

Being the same property conveyed to RB 41/47 OCE LLC, a Delaware limited liability company, by Limited Warranty Deed from GA-Perimeter Center LLC, a Delaware limited liability company, of record in Deed Book 19631, Page 67, Clerk of Superior Court for DeKalb County, Georgia, dated February 2, 2007.

Tract 2 Building 47

ALL THAT TRACT or parcel of land lying and being in Land Lot 347 of the 18th District of DeKalb County, Georgia and being more particularly described as follows:

COMMENCING at a point the intersection formed by the Southerly right of way of the North leg of Perimeter Center East (variable right of way) and the Easterly right of way of Ashford-Dunwoody Road (120 foot right of way);

Thence proceed Easterly, Southeasterly and Southerly along the Southerly, Southwesterly and Westerly right of way of the North leg of Perimeter Center East (variable right of way) for a distance of 2578.29 feet to a 1/2" iron pin found and the true POINT OF BEGINNING of the parcel herein described; Thence by the next three courses along said Perimeter Center East (North Leg) right-of-way line, South 17 degrees 13 minutes 42 seconds West a distance of 52.80 feet to an iron pin set;

Thence on a curve to the left having a radius of 840.02 feet an arc distance of 286.33 feet (said arc having a chord distance of 284.95 feet on a bearing of South 07 degrees 23 minutes 18 seconds West and a central angle of 19 degrees 31 minutes 48 seconds) to an iron pin set;

Thence South 02 degrees 18 minutes 06 seconds East a distance of 30.44 feet to a 1/2~iron pin found at the northeasterly comer of lands now or formerly of RB 53 PCE LLC;

Thence by the next three courses along said RB 53 PCE LLC lands, North B3 degrees 48 minutes 23 seconds West a distance of 233.25 feet to a 1/2" iron pin found:

Thence South 65 degrees 15 minutes 46 seconds West a distance of 138.50 feet to a 1jt iron pin found; Thence North 89 degrees 18 minutes 26 seconds West a distance of 311.45 feet to a 1/2" iron pin found on the easterly right-of-way line of Perimeter Center East (South Leg) point;

Thence by the next three courses along said Perimeter Center East (South Leg) right-of-way line, on a curve to the right having a radius of 263.31 feet an arc distance of 29.31 feet (said arc having a chord distance of 29.29 feet on a bearing of North 00 degrees 35 minutes 14 seconds East and a central angle of 6 degrees 22 minutes 40 seconds) to an iron pin set; Thence North 03 degrees 46 minutes 34 seconds East a distance of 44.40 feet to on iron pin set;

Thence on a curve to the left having a radius of 271.593 feet an arc distance of 217.93 feet (said arc having a chord distance of 212.13 feet on a bearing of North 19 degrees 12 minutes 40 seconds West and a central angle of 45 degrees 58 minutes 32 seconds) to a 1/2" iron pin found at the southeasterly corner of lands now or formerly of EQR-Lincoln Perimeter Center LLC;

Thence by the next two courses along said EQR-Lincoln Perimeter Center LLC lands, North 09 degrees 57 minutes 20 seconds East a distance of 69.42 feet to a 1/2" iron pin found;

Thence North 00 degrees 55 minutes 02 seconds East a distance of 145.47 feet to a 1/2" iron pin found at the southwesterly corner of lands now or formerly of RB 41/4-7 PCE LLC;

Thence by the next five courses along said RB 4- 1/4-7 PCE LLC lands, Thence North 88 degrees 59 minutes 04 seconds East a distance of 218.65 feet to a MAG nail found;

Thence South 00 degrees 59 minutes 59 seconds East a distance of 30.49 feet to a MAG nail found; Thence North 89 degrees 00 minutes 27 seconds East a distance of 88.51 feet to a MAG nail found; Thence South 01 degrees 09 minutes 30 seconds East a distance of 79.45 feet to an iron pin set: Thence North 88 degrees 51 minutes 29 seconds East a distance: of 463.26 feet to the POINT OF BEGINNING and containing within said bounds 6.7752 acres of land.

Being the same property conveyed to RB 41/47 OCE LLC, a Delaware limited liability company, by Limited Warranty Deed from GA-Perimeter Center LLC, a Delaware limited liability company, of record in Deed Book 19631, Page 79, Clerk of Superior Court for DeKalb County, Georgia, dated February 2, 2007.

Tract 3
Building 53

All that tract or parcel of land lying and being in Land Lot 347 of the 18th District of DeKalb County, Georgia and being more particularly described as follows:

COMMENCING at a point on the intersection formed by the Southerly right of way of the North leg of Perimeter Center East (variable right of way) and the Easterly right of way of Ashford-Dunwoody Road (120 foot right of way);

Thence proceed Easterly, Southeasterly and Southerly along the Southerly, Southwesterly and Westerly right of way of the North leg of Perimeter Center East (variable right of way) for a distance of 2947.86 feet to a 1/2" iron pin found and the true POINT OF BEGINNING of the parcel herein described; Thence by the next eight courses along said Perimeter Center East right-of-way line. South 02 degrees 18 minutes 06 seconds East a distance of 205.42 feet to an iron pin set;

Thence on a curve to the right having a radius of 220.76 feet on arc distance of 301.17 feet (said arc having a chord distance of 278.35 feet on a bearing of South 36 degrees 46 minutes 52 seconds West and a central angle of 78 degrees 09 minutes 55 seconds) to an iron pin set:

Thence South 75 degrees 51 minutes 54 seconds West a distance of 261.71 feet to a PK nail set; Thence on a curve to the right having a radius of 180.32 feet an arc distance of 340.69 feet (said arc having a chord distance of 292.23 feet on a bearing of North 50 degrees 00 minutes 36 seconds West and a central angle of 108 degrees 15 minutes 01 seconds) to an iron pin set;


Thence North 04 degrees 06 minutes 54 seconds East a distance of 52.47 feet to on iron pin set; Thence on a curve to the left having a radius of 309.42 feet an arc distance of 108.01 feet (said arc having a chord distance of 107.46 feet on a bearing of North 05 degrees 53 minutes 06 seconds West and a central angle of 20 degrees 00 minutes 01 seconds) to an iron pin set;


Thence North 15 degrees 54 minutes 06 seconds West a distance of 58.08 feet to a PK nail set; Thence on a curve to the right having a radius of 263.31 feet an arc distance of 61.12 feet (said arc having a chord distance of 60.98 feet on a bearing of North 09 degrees 15 minutes 06 seconds West and a central angle of 13 degrees 17 minutes 59 seconds) to a 1/2" rebar found at the southwesterly corner of lands now or formerly of RB 41/47 PCE LLC;

Thence by the next three courses along said RB 41/47 PCE LLC lands, South 89 degrees 18 minutes 26 seconds East a distance of 311.45 feet to a 1/2"rebar found;

Thence North 65 degrees 15 minutes 46 seconds East a distance of 138.50 feet to a 1/2"rebar found; Thence South 83 degrees 48 minutes 23 seconds East a distance of 233.25 feet to the POINT OF BEGINNING and containing within said bounds 6.3976 acres of land.


Being the same property conveyed to RB 53 OCH LLC, a Delaware limited liability company, by Limited Warranty Deed from GA-Perimeter Center LLC, a Delaware limited liability company, of record in Deed Book 19631, Page 153, Clerk of Superior Court for DeKalb County, Georgia records, dated February 2, 2007.





# Exhibit C

# Proposed Phasing Plan



### Exhibit D

# Neighbor Communications Summary Report

### Neighbor Communications Summary Report

This summary report is provided in accordance with the City of Dunwoody's requirement that an applicant for a Zoning Amendment or Special Land Use Permit ("SLUP") conducts and documents neighbor communications prior to the submittal of an application for rezoning/SLUP when the subject property of the Zoning Amendment/SLUP application is within 500 feet of property zoned for residential purposes. In the case of the current proposal, property located directly across Perimeter Center East from the Subject Property is within 500 feet and is zoned RM-85 (Multi-Dwelling Residential-85). This property currently is under development as a townhome community. Following is the information required by the City in connection with this neighbor communication effort.

### 1. Efforts to notify neighbors about the proposal.

As noted above, property located within 500 feet of the Subject Property is zoned for residential purposes. As such, the Applicant was required to hold an "Applicant-Initiated Meeting" to provide an opportunity for interested citizens to learn more about the proposal and offer comments and concerns to the Applicant. To accomplish this, the Applicant scheduled the meeting for Tuesday, July 31, 2018. The Applicant then identified all residentially-zoned property within 1,000 feet of the subject property and sent a Letter to the property owner of record for each such parcel inviting them to the meeting. Attachment "D - 1" lists such properties and owners while Attachment "D - 2" provides a copy of the Letter mailed to such individuals on July 11, 2018. As required, a copy of the letter was provided to the Dunwoody Planner. In addition, a Public Notice was placed in the Dunwoody *Crier* newspaper on July 18, 2018 inviting the public at large to the Applicant-Initiated Meeting. A copy of the Public Notice published in the *Crier* is attached as Attachment "D - 3" to this summary report.

### 2. How information about the proposal was shared with neighbors.

The primary way in which information about the proposal was shared was through the Applicant-Initiated meeting held on July 31, 2018 at the Applicant's offices on the subject property. At this meeting, documentation was made available for inspection, including the proposed site plan and landscape plan, as well as projections of conceptual project renderings. Team members were available to share detailed information about the project scope, project phasing, and to answer attendees' questions. While not part of the required neighbor communication process, in addition to the formal Applicant-Initiated Meeting, members of the development team attended a meeting of the Dunwoody Homeowner's Association on August 5, 2018, made a presentation about the proposal, and answered attendees' questions.

#### 3. Who was involved in the discussions?

At the Applicant-Initiated Meeting held on July 31, 2018, Applicant representatives included two representatives of the Property Owner/Applicant, two civil engineers working on the project, two of the project's architects, and the project's land use attorney. The meeting was attended by numerous community members and neighbors, including representatives of the Dunwoody Homeowners' Association, an employee of the DeKalb School Board, a member of

the local press, and several interested neighbors and residents. A sign-in sheet indicating the names of those in attendance is attached as Attachment "D - 4" to this summary report.

### 4. Suggestions and concerns raised by neighbors.

Following a presentation by a representative of Grubb Properties at the Applicant-Initiated Meeting, questions were raised about the timing of project implementation, the absence of residential units along the frontage of the parking structure facing the new north-south secondary street ("Deck B"), the absence of physical links between the parking structures and the residential buildings, the scale and mass of the southernmost deck ("Deck D"), and the potential for activating roof areas, in particular, those of the parking decks.

# 5. What specific changes to the proposal were considered and/or made as a result of the communications?

- (a) The Applicant's representative explained that the elimination of the previously proposed rental residential component of the development will require the presale of approximately fifty percent (50%) of the units before a lender is likely to provide financing for that residential building. As such, the timing of project implementation is tied to factors not under the Applicant's control (i.e., market demand and financing institutions) and, unfortunately, no reasonable security can be offered as to a start date as it is not under the Applicant's control. Applicant stated that its goal is to build out the residential component of the Project as expeditiously as possible under existing market conditions.
- (b) Regarding the concerns concerning the proposed elimination of residential units along the frontage of Deck B, the proposal has been modified to add up to eight (8) residential units (townhomes) along this frontage, to be built concurrently with the parking structure. The total number of units requested will remain at 900 units.
- (c) Regarding the concerns expressed about the physical links between the parking structures and the residential buildings they serve, the project's design team has added such connections to accommodate residents.
- (d) Regarding the concerns expressed regarding scale of Deck D, it was explained that the footprint shown is the maximum footprint based on a full buildout of 500,000 square feet of office. Should the envisioned anchor tenant require less square footage, the deck would shrink accordingly. Note that the illustration provided at the meeting was conceptual in nature and indicated the absolute maximum size of the deck whereas, in reality, it should ultimately have a smaller footprint. Much of the final scale and design of the deck will be dependent on the design preferences and parking needs of the future office building tenant, and there are options for reducing this footprint once the needs of the tenant are identified.
- (e) Regarding the activation of roofs, the applicant explained at the meeting that green roofs would not be an option for the residential buildings due to various concerns, including water infiltration. The revised rendering shows the potential for covered parking using solar panels on the parking deck in response to the concern raised.

### Attachment D-1

Balasubramanian Madivanan Chitralekha Madivanan 4487 Village Springs Run Dunwoody, GA 30338

Igor Lapayeva Marina Lapayeva 4495 Village Springs Run

Dunwoody, GA 30338

Ajay Rachmalla Swapna Pothedar 4009 Townsend Lane Dunwoody, GA 30346

Malcolm Farokh Elavia Manissha Malcolm Elavia 4467 Village Springs Run Dunwoody, GA 30338

James H. Cowart PO Box 88243 Atlanta, GA 30356 William S. Bulpitt Judith H. Martin 4491 Village Springs Run Dunwoody, GA 30338

Michael Rosen 4017 Townsend Lane Dunwoody, GA 30346

Shengchun Liu 4013 Townsend Lane Dunwoody, GA 30346

Dineshkumar Patel 4481 Village Springs Run Dunwoody, GA 30338

Robert Ledford Lona Ledford 4373 Old Georgetown Trail Dunwoody, GA 30338 Emerald Capital Investments 4060 Peachtree Road NE Atlanta, GA 30319 Dickie L Slack Ladonna Cherie Porter 4516 Timberlake LN Kingsport, TN 37664

Jonathan Waldman Ashley Waldman 4404 Old Georgetown Trail Dunwoody, GA 30338 David R. Jones Jamie Jones 4412 Old Georgetown Trail Dunwoody, GA 30338

Jose A. Lopez-Zeno Nora V. Sandoval 4420 Old Georgetown Trail Atlanta, GA 30338 Katie E. Gangell 4361 Old Georgetown Trail Dunwoody, GA 30338

Aaron Baird Samantha Nowak 4351 Old Georgetown Trail Dunwoody, GA 30338

Shelley Noble 4341 Old Georgetown Trail Dunwoody, GA 30338 Melissa A. Stavropoulos 1463 Old Spring House Lane Dunwoody, GA 30338 Kenneth R. Odom, Jr. Christine S. Odom 1475 Old Spring House Lane Dunwoody, GA 30338

Beverly Mack 1470 Old Spring House Lane Dunwoody, GA 30338 Regina Hauck Hennessy 4362 Congress Court Dunwoody, GA 30338

Judy Rivera Velazquez Roman Modesto 4370 Congress Court Dunwoody, GA 30338 Seth Morris Lindsay Morris 1506 Congress Circle Dunwoody, GA 30338

Shirley M. Thompson 1494 Congress Circle Dunwoody, GA 30338 54 Perimeter Acquisitions LLC 1100 Peachtree Street NE Atlanta, GA 30309

#### Attachment D – 2

Wednesday, July 11, 2018

#### VIA FIRST CLASS U.S. MAIL

Invitation to Community Meeting – Applications for Rezoning and Special Land Use Permits: 41, 47, and 53 Perimeter Center East

Dear Property Owner,

Grubb Properties, the owner of the property referenced above, is preparing an application seeking to rezone the property, which currently contains only office uses and surface parking lots, to allow for its redevelopment as a mixed-use project including office, active street-level uses, and residential uses, along with structured parking and substantial greenspace. The property is currently zoned O-I (Office – Institutional) and the requested zoning will be PC-2 (Perimeter Center, Subarea 2). In addition, we will be requesting approval of two Special Land Use Permits related to the project.

As part of the process, we are holding a community meeting to help inform you about the proposed project, inform ourselves about your interests and concerns regarding the project, provide an opportunity for you to ask questions, and create a forum through which we can begin efforts to resolve any concerns. You have received this invitation because DeKalb County's tax records show you as the owner of residentially-zoned property within 1,000 feet of the property.

The details of the meeting are as follows:

Date:

Tuesday, July 31, 2018

Time:

6:00 p.m. - 7:00 p.m.

Location:

**Grubb Properties Atlanta Office** 

47 Perimeter Center East, Suite 530

Dunwoody, Georgia 30346

Thank you for your time and consideration. I look forward to seeing you on July 31.

Sincerely,

Paul O'Shaughnessy

Senior Associate - Development

Charlotte | Cary | Lexington

4601 Park Road, Suite 450, Charlotte, NC 28209 | 704.372.5616 phone | 704.372.9882 fax | grubbproperties.com

#### Attachment D – 3

# Hark your calendars

Ernst's monthly town hall for July will focus on the city of Brookhaven's Zoning Ordinance Rewrite.

The town hall takes place Thursday, July 19, from 6-8 p.m. at Briarwood Recreation Center, 2235 Briarwood Way. The event serves as the fourth public meeting for the Zoning Ordinance Rewrite draft.

The meeting will begin with remarks from Mayor Ernst, and then

**Public Notice** 

Grubb Properties will hold a Community Meeting regarding an

application to rezone property located at 41, 47, and 53 Perime-

ter Center East in the City of Dunwoody from the current O-I

(Office - Institutional) zoning district to the PC-2 (Perimeter

Center, Subarea 2) zoning district for the purposes of redevelop-

ing the property as a mixed-use project including office, street-

level active uses, and residential uses, along with structured

parking and substantial greenspace. Grubb Properties will also

seek approval of two Special Land Use Permits related to the pro-

posed redevelopment project. The meeting will be held from

6:00 - 7:00 p.m. on Tuesday, July 31, 2018, at 47 Perimeter Cen-

ter East, Suite 530, Dunwoody, Georgia 30346.

Brookhaven Mayor John a presentation by the project managers. The public will have a chance to give input and ask questions about the process.

The purpose of the Zoning Ordinance Rewrite is to provide regulations to implement the land use policies identified in the City's Comprehensive Plan, Character Area Study and other planning and policy documents. The document is the result of months-long work by a steering committee that was comprised

of community residents and business owners appointed by the mayor and city council.

Two meetings to present the draft were previously held in June. In addition to the July 19 evening meeting, an additional meeting will take place earlier that day from 9 to 11 a.m. at City Hall, 4362 Peachtree

The Zoning Ordinance Rewrite draft is now available through the city website and through the project website. Comments can be submitted online by creating an account and annotating the document directly through the consultant's Civic-Comment site.

Join the city of Dunwoody and ABC Easel, on Saturday, July 21, from 10 a.m. to 2 p.m. in creating a special keepsake with some help from your furry friends. Participants will design a beautiful Paw Print Keepsake on mat board using oil pastels, drawing pencils and design tools. Provided: Non-toxic paint. stencils, stamps, colored pencils, oil

pastels, a variety of design tools and mat board. Activities usually take 30 minutes to an hour, so registrants are welcome to come at their leisure during hours.

\$15 - Prior registration via City of Dunwoody Parks and Recreation.

For more information contact: abceasel@gmail.com or 678-478-3002. 4770 North Peachtree Road. Dunwoody, Georgia 30338.

The Dunwoody Nature Center Summer Concert Series sponsored by the city of Dunwoody last concert will feature Honeyboy and Boots, a melodic strings to folk and blues band.

The concert will be held July 21, from 7-9 p.m., with seating available on a first-come, first-served basis.

For adult concertgoers, the Dunwoody Nature Center will feature a rotating selection of craft beers chosen specifically for the evening's show. We will also have cold waters and other beverages available.

As always, the concerts are free to member families. Admission is \$5 for non-member adults, \$3 for nonmember students, and free for children 3 and under. Bring your family and friends and your picnic dinner for a night full of live music. local craft beers, and great times! To view the concert band line up please check the event page, 5343 Roberts Drive, Dunwoody, Georgia 30338.

The 2018 Recreational Summer Camp at Pernoshal Park will be held July 23-26, 9 a.m. to 12 p.m. The camp is for players aged 4-12 (players born 2006-2013) and is focused on developing basic ball skills and a love of the game. The players will be split by both age and skill level. Cost for the camp is \$100. For more information and register, please www.chiefsfc.org. 4575 North Shallowford Road, Dunwoody, Georgia

The Marcus Jewish Community Center of Atlanta (MJCCA) announces open registration for all Fall Youth Sports, including soccer, flag football, basketball, dance, gymnastics, tennis, and aquatics, for children from Pre-K to 8th grade. The MJCCA is located at 5342 Till Mill Road, Dunwoody.

register, atlantajcc.org/youthsports or call 678-812-4060. Fall Youth Sports Include: soccer - youth leagues, flag

football - youth leagues, basketball youth leagues, dance - ballet, jazz, tap, and hip-hop, gymnastics - competition teams, boys' gymnastics, tumbling, and cheerleading classes, tennis - league play, private or group lessons, and clinics and aquatics - private and group lessons, as well as the Zaban Sharks year-round swim team.

A Novel Idea, a monthly literary evening featuring local and regional authors, will return Tuesday, Aug. 7 at Crema Espresso Gourmet with a night of love and roтапсе

Six romance novelists will discuss their books and read excerpts at the free event from 6:30 to 8:30 p.m. This month's featured authors are KG Fletcher, Iris Ray, Sherrie Morgan, Anna Schachner, Ricki Schultz and Anne Armistead.

Door prizes are awarded throughout the night. Food, beverages, beer and wine are available for purchase.

Typically held on the first Tuesday of each month, the event features a different genre each month, with Scary Stories/Southern Gothic scheuled Sept. 4 and Nonfictio/Memoir on Oct. 2.

For more informatio, call Kathy Florence at 404-680-9604.

#### **DWC Home Tour** sets October date

Save the date for the Dunwoody Woman's Club's 46th Annual Dunwoody Home Tour that will be held on Wednesday, Oct. 3, from 9:30 a.m. - 3 p.m.

Four outstanding private homes in Dunwoody and nearby Sandy Springs along with the beautiful and historic Donaldson-Bannister Farm will be on this year's home tour.

Tickets will be available beginning August 16 from any member of the Dunwoody Woman's Club and at the following Dunwoody merchants: Blooms of Dunwoody, Camelot Jewelers, Consigning Women, Donaldson-Bannister Farm. Lauderhills Fine Jewelry, LookinGood Hair Design, Pied-Jewelry, mont Bank, Southern Comfort Consignments, and Under the Pecan Tree.

Tickets are \$30 in advance and \$35 on the day of the tour. All profits of the Home Tour are used to implement the club's charitable initiatives.

# Because **Local Matters** Matter



#### Attachment D – 4

# APPLICANT-INITIATED MEETING SIGN-IN SHEET TUESDAY, JULY 31, 2018

NAME	ADDRESS/EMAIL
Hatie O'Sullivan	3 Ravinia Kosullivan Oprefoffice. Com
Sue Stanton	Bunusdy Crier
Robert Lodford	4373 OLD GEORGETOW UTDI) DWWOOD, GA 30338
ROBELT WITTENSTEIN	1146 BORBERO COURT DUNUSOBY, GR 30338
Abene Penan	D#4

# PARK AT PERIMETER CENTER EAST APPLICANT-INITIATED MEETING SIGN-IN SHEET TUESDAY, JULY 31, 2018

# Exhibit E

# Environmental Site Analysis Form

#### Environmental Site Analysis (ESA) Form

#### 1. CONFORMANCE WITH THE COMPREHENSIVE PLAN

The proposed Project consists of the redevelopment of a 19.4 acre site made up of 3 tracts (the "Subject Property") that currently contains 3 multi-story office towers and extensive surface parking into a unified and vibrant mixed-use, pedestrian-friendly development including up to 500,000 square feet of new Class A office space; up to 900 units of for-sale multi-family residential in up to four new buildings and in townhome units integrated into one of the main parking structures; along with associated active streetfront space, structured parking, streetscape, landscape, green space, as well as transportation and pedestrian improvements.

In addition to the three existing office towers (two of which will remain) and surface parking fields, the Subject Property currently includes limited internal pedestrian facilities with associated landscaping, landscaped islands in the parking fields, and landscaped areas adjacent to the existing buildings. The site elevation rises substantially from the southern portion of the Subject Property to the north end of the Subject Property.

All surrounding properties are currently developed or under development for a variety of uses. Adjacent property to the south is developed as multi-story office space. The adjacent properties to the east are developed as multi-story office space and a townhome development that is currently under construction. The adjacent property to the north is developed as multi-family residential apartment project. The adjacent property to the west is also developed as a multi-family residential apartment project.

Attached as Attachment "E-1" is a conceptual site plan for the proposed project.

The proposed development conforms to the policy and intent of Dunwoody's Comprehensive Plan (the "Plan") and, in particular, the portions of the Plan addressing the Perimeter Center Character Area. The proposed development supports the vision of the Plan to create a mixed-use, transit-oriented development containing first-class office, residential, and active streetfront uses in an attractive, inviting pedestrian-friendly environment. The current extensive field of surface parking on the Subject Property will be eliminated as part of the redevelopment, with portions redeveloped as a contiguous green space for use by the development and the community as a whole, thus satisfying another stated goal of the Plan.

The design of the proposed development will foster bicycle & pedestrian movements both internally and through the Property to nearby office and housing developments, as well as the future greenway path, while providing easily accessible and safe off-street parking for automobile commuters and visitors. The proposed development also will support the Plan's call for high-quality design and materials. The Plan's vision for the addition of public gathering spaces and pocket parks will be satisfied through the creation a 2-acre park space as a central element of the development, as well as through of a mix of landscaped and hardscaped plazas, parkways, and other outdoor spaces within the development that will provide pedestrian linkages to other existing and proposed civic and green space in the surrounding area.

In addition to its conformity with the Plan's policy and intent, the proposed development also satisfies a number of the goals and objectives of the Perimeter Center Livable Centers Initiative Study (the "LCI Study") and updates performed by the City in cooperation with the Perimeter Community Improvement District ("PCID").

The proposed development will provide internal pedestrian connectivity between the office, residential, and other active components of the development. In addition, pedestrian improvements will enhance pedestrian and green space connectivity external to the site to other nearby developments and the emerging network of parks in the area. The replacement of the extensive surface parking on the Property with a vibrant, integrated, mixed-use development will stand as a model for retrofitting sites developed using outdated suburban models that favored single-occupant vehicle traffic and ignored the potential benefits of a vibrant pedestrian environment. The proposed development will provide a sense of place for workers, residents, and visitors to the development through the central park space, plazas, walkways, additional green space, and an active bicycle and pedestrian environment, including sidewalks and other amenities. Overall, the proposed development intends to transform the Property from an underutilized suburban office model to a vibrant urban environment that takes advantage of and enhances both internal and external connections to transit, housing, and other nearby developments.

#### 2. ENVIRONMENTAL IMPACTS OF THE PROPOSED PROJECT

- a. Wetlands There are no wetlands that exist on the Subject Property based on observation and the National Wetlands Inventory map from the US Fish and Wildlife.
- **b.** Floodplain Based on FEMA Firm Map 13089C0012, effective on May 16, 2013, there are no portions of the Subject Property located within the 100-Year Floodplain.
- **c.** Streams/Stream Buffers There are no streams located on the Subject Property, or within 75' of the Subject Property.
- d. Slopes exceeding 25 percent over a 10-foot rise in elevation There are a few areas on the Subject Property where the site slopes are greater than 25 percent over a 10-foot rise in elevation. These areas are located along the perimeter of the area next to Perimeter Center East and along the northwestern property boundary. These areas are a very limited portion of the Subject Property and are not proposed to be impacted given their location.
- **e.** Vegetation Given the developed condition of the Subject Property, there are no significant areas of vegetation on site.
- **f.** Wildlife Species (including fish) Given the developed condition of the Subject Property, there are no wildlife species existing on site.
- **g.** Archeological/Historical Sites There are no known historic buildings, sites, districts or archeological resources on or adjacent to the Subject Property. Accordingly, the zoning proposal will have no adverse effect on any such historic or archeological resources.


#### 3. PROJECT IMPLEMENTATION MEASURES

The following measures will be enforced during implementation of the proposed development program:

- **a. Protection of environmentally sensitive areas** The proposed development has taken into consideration the previously mentioned environmentally sensitive areas. The majority of the existing steep slope areas will be left undisturbed by the proposed site development.
- **b. Protection of water quality** Compliance with current State & City of Dunwoody stormwater code requirements and NPDES requirements during construction and redevelopment of the site will greatly improve water quality in stormwater discharge flows from the project area.
- **c. Minimization of negative impacts on existing infrastructure** Critical infrastructure will be protected during the redevelopment of the site, with traffic congestion impacts identified and mitigated in accord with recommendations from the Development of Regional Impact Review and the City of Dunwoody.
- **d.** Minimization of impacts on archeological/historically significant areas There are no known historic buildings, sites, districts or archeological resources on or adjacent to the Subject Property. Accordingly, the zoning proposal will have no adverse effect on any such historic or archeological resources.
- e. Minimization of negative impacts on environmentally stressed communities There are no such communities located on or adjacent to the Subject Property. Accordingly, the zoning proposal will have no negative impacts on environmentally stressed communities.
- f. Creation and preservation of green space and open space The proposed development will utilize multistory office, multi-story residential buildings, and structured parking to reduce the impervious footprint on the site. Additionally, the redevelopment program will provide substantial green space and open space associated with the proposed zoning classification.
- g. Protection of citizens from the negative impacts of noise and lighting Due to the location of the Subject Property and the nature of the surrounding uses, it is not anticipated there will be any such impacts.
- h. Protection of parks and recreational green space Existing parks and recreational green space areas will not be impacted by the proposed redevelopment program. In fact, redevelopment of the site as proposed will increase the amount of green space in the City through the addition of a 2-acre central green space, among other landscaping enhancements.
- i. Minimization of impacts to wildlife habitats Given the developed condition of the site, there are no wildlife habitats within the proposed development area.


#### Attachment E -1

# **Project Site Plan**




# Exhibit F

## Pedestrian Circulation Plan



# Exhibit G


# Conceptual Project Elevation Drawings





# Exhibit H

# Road Section Drawings



# Exhibit I

# Proposed Sustainability Measures

#### **Proposed Sustainability Measures**

#### **GRUBB PROPERTIES**

#### PARK AT PERIMETER CENTER EAST - CITY OF DUNWOODY, GEORGIA

The following list provides anticipated Sustainability Measures in the development plans, as such measures are described in Section 27-104(g) of the City of Dunwoody Zoning Ordinance. Additional measures may be added and these measures may be modified, enhanced, or replaced during the review of the Project by City of Dunwoody officials and could be subject to change during the construction phase of the Project due to technological changes and the advancement of sustainable design and engineering practices.

**CATEGORY** 

#### **ANTICIPATED POINTS**

#### <u>ENERGY CATEGORY</u>

• Building Energy Efficiency

National Green Building Standard protocols are followed on all Grubb Properties assets to assure compliance with the most current sustainable design & engineering practices.

Office properties in the Project will incorporate current industry standards for energy efficiency (such as LEED), depending on tenant mix, which should result in an improvement of at least 10% over energy code for building energy efficiency.

#### TRANSPORTATION CATEGORY

• Enhanced Bicycle Amenities Measure 2 points

All Grubb Properties assets include a commitment to bicycle repair area, lockable storage and facilities as well as premier access to these facilities from prominent roadway and pedestrian connections. Shower facilities are contemplated to be included in the Project.

#### **ALTERNATIVE**

• Alternative Measure

Grubb Properties intends to transform and set aside property for common use as a park, including the 2-acre area in the center of the campus for a primary "green" as well as pocket parks and greens throughout the remainder of the Project.

TOTAL ANTICIPATED POINTS

8 points

## Exhibit J

# Traffic Impact Comparison and DRI Validation



#### **MEMORANDUM**

To: Mr. Paul O'Shaughnessy, Grubb Properties, Inc.

From: Ms. Elizabeth Johnson, P.E., PTOE

Date: August 29, 2018

RE: The Park at Perimeter Center – Dunwoody, GA – Traffic Memorandum

Kimley-Horn is pleased to provide this memorandum regarding the project traffic for the currently proposed *Park 2.0* development in the City of Dunwoody, Georgia. The proposed *Park at Perimeter Center* development was originally analyzed as DRI #2691, submitted in September 2017 and approved in October 2017. DRI #2691 contemplated 1,200 residential units, 500,000 SF of new office space, and 12,000 SF of retail. It should be noted that the existing 92,686 SF of office space will be demolished as a part of this project, however to present a more conservative analysis, the demolished land uses were not accounted for in the trip generation. Since the approval of DRI #2691, the residential land use density has been reduced from 1,200 units to 900 units for the currently proposed *Park 2.0* development, while the office and retail land uses remain constant. This memo presents a comparison of the expected trip generation for the proposed densities.

#### TRIP GENERATION

Project traffic, for the purposes of this evaluation, is defined as the vehicle trips expected to be generated by the proposed development. Anticipated trip generation for the *Park at Perimeter Center* development was calculated using rates and equations contained in the Institute of Transportation Engineers' (ITE) *Trip Generation Manual*, 9<sup>th</sup> Edition, 2012. This analysis compared the projected trips generated by the following three land uses: Apartment (ITE Code 220), Office (ITE Code 710), and Shopping Center (ITE Code 820). The density and the anticipated project trip generation are summarized in **Table 1** and **Table 2**.

Table 1: Trip Generation Summary: DRI #2691 (September 2017)								-48	
1	Damaita	Daily Trips	AM	Peak H	our	PM Peak Hour			
Land Use	Density	(24 Hours)	Total	ln	Out	Total	ln	Out	
Apartment (ITE 220)	1,200 units	7,396	592	118	474	678	441	237	
General Office Building (ITE 710)	500,000 SF	4,461	693	610	83	638	108	530	
Shopping Center (ITE 820)	12,000 SF	512	12	7	5	45	22	23	
Total Gross Trips		12,369	1,297	735	562	1,361	571	790	
MIXED USE REDUCTIONS – Total		-230	-28	-14	-14	-60	-30	-30	
ALTERNATIVE MODE REDUCTION – Total		-1,214	-126	-72	-54	-131	-54	-77	
PASS-BY REDUCTION – Total		-136	0	0	0	-10	-5	-5	
Net New Trips		10,925	1,143	649	494	1,160	482	678	



Mr. Paul O'Shaughnessy, August 29, 2018

Table 2: Trip Generation Summary: Revised 2018 Site Plan Density									
Land Use	D	Danity Daily Trips		AM Peak Hour			PM Peak Hour		
Land Ose	Density	(24 Hours)	Total	ln	Out	Total	ln	Out	
Apartment (ITE 220)	900 units	5,578	445	89	356	513	333	180	
General Office Building (ITE 710)	500,000 SF	4,461	693	610	83	638	108	530	
Shopping Center (ITE 820)	12,000 SF	512	12	7	5	45	22	23	
Total Gross Trips		10,551	1,150	706	444	1,196	463	733	
MIXED USE REDUCTIONS – Total		-226	-28	-14	-14	-60	-30	-30	
ALTERNATIVE MODE REDUCTION – Total		-1,032	-112	-69	-43	-115	-44	-71	
PASS-BY REDUCTION – Total		-136	0	0	0	-10	-5	-5	
Net New Trips		9,157	1,010	623	387	1,011	384	627	

As shown in **Table 1** and **Table 2**, the 2018 proposed densities are projected to generate approximately 1,768 less total daily trips (884 in; 884 out) than the original densities proposed in DRI #2691.

Also shown in **Table 1** and **Table 2**, the 2018 proposed densities are projected to generate approximately 133 less total AM peak hour trips (26 in; 107 out) and 149 less total PM peak hour trips (98 in; 51 out) than the original densities proposed in DRI #2691.

Table 3: Percentage Difference: Proposed 2017 and 2018 Densities								
	September 2017 Trip Generation	August 2018 Trip Generation	Percentage Reduction					
Total Gross Trips	12,369	10,551	15%					
Net New Trips	10,925	9,157	16%					

As shown in **Table 3**, there is an approximately 15% reduction in total gross trips between the densities proposed as a part of DRI #2691 in September 2017 and the 2018 proposed densities. Additionally, there is a 16% reduction in the projected net new project trips between the two scenarios.

#### SUMMARY

Based on the findings above, the proposed 2018 densities are projected to generate approximately 1,768 less total daily trips (884 in; 884 out) than the original densities proposed in DRI #2691 (September 2017). Also, the proposed 2018 densities are projected to generate approximately 133 less total AM peak hour trips (26 in; 107 out) and 149 less total PM peak hour trips (98 in; 51 out) than the original densities proposed in DRI #2691. The proposed 2018 densities are projected to reduce project trips by approximately 15% compared to the proposed densities in DRI #2691.

The project trips for the proposed development was estimated using rates and equations contained in the Institute of Transportation Engineers' (ITE) *Trip Generation Manual*, 9<sup>th</sup> Edition, 2012 in order to be consistent with DRI #2691. It should be noted that the 10<sup>th</sup> Edition of the ITE *Trip Generation Manual* has been released, but was not available at the time of DRI #2691.

K:\ALP\_PRJ\018740000\_The Park\ENG\Traffic\Park 2.0\Memo\2018-08-29\_The Park Trip Gen Compare Memo.docx

kimley-horn.com

11720 Amber Park Drive, Suite 600, Alpharetta, GA 30009

770 619 4280



Mr. Paul O'Shaughnessy, August 29, 2018

Harrison D. F.L

Harrison Forder, E.I. (AL)

Project Analyst

We hope this information is helpful. If you have any questions concerning this letter or need additional information, please do not hesitate to contact me.

Sincerely,

KIMLEY-HORN AND ASSOCIATES, INC.

Elizabeth Johnson, P.E., PTOE

Elizalette Johnson

Project Manager

Attachments:

Trip Generation Analysis (9<sup>th</sup> Edition)

September 2017 DRI #2691 Site Plan

Revised 2018 Site Plan


K:\ALP\_PRJ\018740000\_The Park\ENG\Traffic\Park 2.0\Memo\2018-08-29\_The Park Trip Gen Compare Memo.docx

Trip Generation Analysis (9th Ed.) The Park at Perimeter Center DRI #2691 - September 2017 City of Dunwoody, GA										
and Use		Intensity	Daily	AN	AM Peak Hour			PM Peak Hour		
			Trips	Total	ln	Out	Total	ln :	Out	
roposed	Site Traffic									
220	Apartment	1,200 d.u.	7,396	592	118	474	678	441	237	
710	General Office Building	500,000 s.f.	4.461	693	610	83	638	108	530	
820	Shopping Center	12,000 s.f. gross leasable area	512	12	7	5	45	22	23	
				T						
Gross	ential Trips		<b>12,369</b> 7,396	1,297 592	735 118	562 474	1,361 678	571 441	790 237	
Reside	Mixed-Use Reductions		-100	-11	-1	-10	-28	-17	-11	
	Alternative Mode Reductions		-730	-58	-12	-46	-65	-42	-23	
	Adjusted Residential Trips		6.566	523	105	418	585	382	203	
		ł	-,							
Office	The state of the s		4,461	693	610	83	638	108	530	
	Mixed-Use Reductions		-58	-12	-10	-2	-22	-9	-13	
	Alternative Mode Reductions		-440	-68	-60	-8	-62	-10	-52	
	Adjusted Office Trips		3,963	613	540	73	554	89	465	
Retail	Trips		512	12	7	5	45	22	23	
	Mixed-Use Reductions		-68	-5	-3	-2	-10	-4	-6	
	Alternative Mode Reductions		-44	0	0	0	-4	-2	-2	
	Pass By Reductions (Based on ITE Rates)		-136	0	0	0	-10	-5	-5	
	Adjusted Retail Trips	Į.	264	7	4	3	21	11	10	
	Mined the Carbotters								_	
	Mixed-Use Reductions		0	0	0	0	0	0	0	
	Alternative Mode Reductions		0	0	0	0	0	0	0	
	Pass By Reductions (Based on ITE Rates)		0	0	0	0	0	0	0	
	Adjusted Restaurant Trips	ŀ	0	0	0	0	0	0	0	
Other	Non-Residential Trips		0	0	0	0	0	0	0	
	Mixed-Use Reductions		o	0	0	0	0	О	0	
	Alternative Mode Reductions		0	0	0	0	0	О	o	
	Adjusted Other Non-Residential Trips		0	0	0	0	0	0	0	
4.65	Ha- Dadwitters TOTAL		000			14				
	Use Reductions - TOTAL		-226	-28	-14	-14	-60	-30	-30	
	ative Mode Reductions - TOTAL	j	-1,214	-126	-72	-54	-131	-54	-77	
	By Reductions - TOTAL	1	-136	0	0	0	-10	-5	-5	
New 1	•	}	10,793	1,143	649	494	. 1,160	482	678	
Drive	vay Volumes		10,929	1,143	649	494	1,170	487	68	

k:\alp\_prj\018740000\_the park eng traffic\park 2.0\memo [trip generation xlsm]2017 dri trip gen

Trip Generation Analysis (9th Ed.) The Park at Perimeter Center New Land Use Densities - August 2018 City of Dunwoody, GA										
and Use	)	Intensity		Daily	AN	Peak H	our	PM Peak Hour		
				Trips	Total	ln	Out	Total	ln	Out
roposed	l Site Traffic									
220	Apartment	900	d.u.	5,578	445	89	356	513	333	180
710	General Office Building	500,000		4,461	693	610	83	638	108	530
820	Shopping Center		s.f. gross leasable area	512	12	7	5	45	22	23
					-					<u> </u>
	Trips			10,551	1,150	706	444	1,196	463	733
Resid	ential Trips			5,578	445	89	356	513	333	180
	Mixed-Use Reductions			-100	-11	-1	-10	-28	-17	-11
	Alternative Mode Reductions Adjusted Residential Trips			<i>-548</i> 4,930	-44 390	-9 79	-35 311	-49 436	-32 284	-17 15
	Aujusteu Residentiai Trips			4,930	390	79	311	436	284	10.
Office	Trips			4,461	693	610	83	638	108	53
	Mixed-Use Reductions			-58	-12	-10	-2	-22	-9	-1:
	Alternative Mode Reductions			-440	-68	-60	-8	-62	-10	-52
	Adjusted Office Trips			3,963	613	540	73	554	89	46
Retail	Trips			512	12	7	5	45	22	23
	Mixed-Use Reductions			-68	-5	-3	-2	-10	-4	-6
	Alternative Mode Reductions			-44	0	0	0	-4	-2	-2
	Pass By Reductions (Based on ITE Rates)			-136	0	0	0	-10	-5	-5
	Adjusted Retail Trips			264	7	4	3	21	11	10
	Mixed-Use Reductions			o	0	o	0	o	0	٥ ا
	Alternative Mode Reductions			ō	0	o	ا <sub>0</sub>	o	٥	ه ا
	Pass By Reductions (Based on ITE Rates)			ō	1 0	ō	lo	o	lo	ء ا
	Adjusted Restaurant Trips		Į	0	0	0	o	0	ō	0
041	Man Desidential Takes			_				_	1 -	
Otner	Non-Residential Trips Mixed-Use Reductions			0 0	0	0	0	0	0	0
	Mixed-Use Reductions Alternative Mode Reductions			0	0	0	0	0	0	0
	Adjusted Other Non-Residential Trips			0	0	0	0	0	0	0
	Aujusteu Other Non-Residential Trips		1	U	- 0	U	U	U	0	0
Mixed	l-Use Reductions - TOTAL			-226	-28	-14	-14	-60	-30	-30
Altern	ative Mode Reductions - TOTAL			-1,032	-112	-69	-43	-115	-44	-7
Pass-	By Reductions - TOTAL			-136	0	0	o	-10	-5	-5
New	= -			9,157	1.010	623	387	1,011	384	62
	way Volumes			9,293	1,010	623	387	1,021	389	63

Driveway Volumes
k: 'alp\_pri 018740000\_the park eng traffic'park 2.0 memo'[nip generation.xlxmj2018 new densities



#### Kirk, David C.

From:

Andrew Smith < ASmith@atlantaregional.org>

Sent:

Tuesday, July 10, 2018 4:44 PM

To:

Kirk, David C.

Cc:

Dan Schumacher; Paul O'Shaughnessy; Houston, Justin; Richard McLeod; Emily Estes

Subject:

RE: DRI # 2691 - Park at Perimeter Center

**Attachments:** 

Letter Regarding DRI 269107032018\_104641.pdf; Site Plan.pdf

David,

Thanks for your email. I was out all of last week and am catching up now.

Per our DRI rules, ARC may determine that a previously submitted DRI is subject to a new review if the project changes are substantial enough. Examples of changes that may lead the RC to determine that an additional comment opportunity is warranted include, but are not limited to, a substantial increase in project size or a substantial change in the mix of uses. In making its determination, the RC considers such factors as whether the potential for project impacts will change substantially for the altered project and whether significant time has passed since the previous DRI process (thus increasing likelihood that affected parties' views on the project have changed).

Based on the information submitted (attached), ARC's view is that the new proposal is not substantially different from DRI 2691 so as to warrant a new review. Specifically it is unchanged in terms of mix of uses, and the number of residential units is decreasing whereas ARC considers increases in project size when making its determinations. Site access remains unchanged as well. Finally, the review of DRI 2691 took place less than a year ago, decreasing the likelihood that affected parties' views on the project have changed.

The information in our DRI 2691 Final Report from 10/11/2017 remains substantially the same in relation to the new proposal – although if we were to conduct a new review, it is probable that our Transportation Access & Mobility Division's comments would be somewhat different, given that trip generation for the new project would presumably be different (in this case, lower) and therefore the DRI traffic study would be different.

If there are changes to the new proposed project that may cause a DRI review threshold to be met or exceeded, that information should be submitted to ARC so that another review determination can be made at that time. Please feel free to contact me with any questions.

#### Best,

#### Andrew Smith

Principal Planner, Community Development
Atlanta Regional Commission
P | 470.378.1645
asmith@atlantaregional.org
atlantaregional.org
International Tower
229 Peachtree Street NE | Suite 100
Atlanta, Georgia 30303

From: Kirk, David C. [mailto:david.kirk@troutmansanders.com]

Sent: Tuesday, July 3, 2018 10:53 AM

To: Andrew Smith < ASmith@atlantaregional.org>

Cc: Dan Schumacher <dschumacher@grubbproperties.com>; Paul O'Shaughnessy

<poshaughnessy@grubbproperties.com>; Houston, Justin <Justin.Houston@kimley-horn.com>; Richard McLeod <Richard.McLeod@dunwoodyga.gov>

Subject: DRI # 2691 - Park at Perimeter Center

Good Morning, Andrew. I hope you are well. The attached letter and site plan relate to our conversation last week concerning the continued validity of DRI Review #2691 (Park at Perimeter Center). I submitted the "Pre-Application Review Application" to the City of Dunwoody last Friday (June 29) and expect to submit the Rezoning and SLUP applications in the near future. Once you have had the opportunity to review the attached, please let me know if you have any questions or concerns. I appreciate your assistance with this important matter.

Best regards,

David

David C. Kirk
Direct: 404.885.3415
david.kirk@troutman.com

troutman sanders 600 Peachtree Street, NE, Suite 3000 Atlanta, GA 30308 troutman.com

This e-mail message (and any attachments) from Troutman Sanders LLP may contain legally privileged and confidential information solely for the use of the intended recipient. If you received this message in error, please delete the message and notify the sender. Any unauthorized reading, distribution, copying, or other use of this message (and attachments) is strictly prohibited.

Troutman Sanders LLP 600 Peachtree Street NE, Suite 3000 Atlanta, GA 30308-2216

troutman.com



David C. Kirk david.kirk@troutman.com

July 3, 2018

#### VIA ELECTRONIC DELIVERY & FIRST CLASS U.S. MAIL

Mr. Andrew Smith Principal Planner, Community Development Atlanta Regional Commission International Tower 229 Peachtree Street, NE, Suite 100 Atlanta, Georgia 30303

Re: DRI Review #2691 (The Park at Perimeter Center) - Request for Determination of Continued Validity

Dear Andrew:

As you and I discussed late last week, the rezoning and special land use permit applications submitted to the City of Dunwoody that gave rise to the above-referenced Development of Regional Impact ("DRI") Review were withdrawn without prejudice on March 26, 2018. Following additional discussions with City of Dunwoody representatives, rezoning and special land use permit applications for a substantially identical project have been prepared and will soon be submitted to the City of Dunwoody. A comparison of the initial DRI submittal and the current proposal is below:

Project Element	Initial Proposal	Current Proposal			
Residential Units	1,200 (maximum of 25% rental)	1,200 (all "for sale" units)			
Net New Office Space	500,000 square feet	375,000 square feet			
Retail or Other Active Street Level Uses	12,000 square feet (+/-)	12,000 square feet (+/-)			

For your information, I also have included a copy of the preliminary site plan for the current proposal which indicates the location of all site access points. When compared to the original DRI submittal, this indicates the project location, site acreage, and all proposed project access points are identical. As you can see, the only substantive differences between the two proposals are the reduction in proposed new office space by approximately 125,000 square feet and the elimination of any rental housing component.

Mr. Andrew Smith July 3, 2018 Page 2



I am writing to request your formal written determination that the analysis, findings, and recommendations contained in the ARC Final Report for DRI #2691, completed October 11, 2017, remain valid with regard to the current proposal outlined above.

Should you have any questions or need any additional information, please do not hesitate to contact me at your convenience. Thanks so much for your attention to this important matter.

Yours very truly,

David C. Kirk

/dck

**Enclosure** 


CC:

Mr. Dan Schumacher

Mr. Paul O'Shaughnessy

Mr. Richard McLeod

Justin M. Houston, P.E.



# Exhibit K

# School Impact Analysis



August 30, 2018

Andrew Rosti
Associate, Investments
Grubb Properties, Inc.
4601 Park Road
Suite 450
Charlotte, NC 28209

Re: School Impacts Analysis for The Park at Perimeter Center East—Dunwoody, Georgia

Dear Andrew:

This letter report presents our analysis of the potential fiscal impacts to DeKalb County Schools from the future development of Park at Perimeter Center East (PPCE) mixed use development that is being contemplated by Grubb Properties, Inc. in Dunwoody, Georgia.

Grubb Properties has acquired an existing office park in the Perimeter Center area of Dunwoody and has renovated and re-tenanted the three existing buildings. The company is seeking approval from the City of Dunwoody to create a more mixed-use development which would have 500,000 SF of new office space and 900 condominium units along with structured parking to accommodate all the uses on the site. The new development plan will take up to ten years to complete as the new components will be staged to come on line when market demand justifies. This area of Dunwoody has seen increasing development activity due to its excellent regional access, MARTA accessibility, and the recent arrival of State Farm's regional headquarters and the U.S. headquarters of Mercedes Benz nearby. The Perimeter Center area continues its evolution from its historic role as a regional shopping and office location to the Atlanta region's largest mixed-use suburban center.

# **Executive Summary**

The redevelopment of the Park at PCE will create a more intensive development on the existing 19.5 acres of the site through the addition of 500,000 SF of new office space, designed to attract high-end corporate clients and the 900 for-sale condominium units, all in a stacked flat configuration. The fiscal impacts from the redevelopment of the Park at PCE to the DeKalb County Schools, which operate the public-school system in the City of Dunwoody, can be summarized as follows:


- A Dramatic Expansion of the Tax Digest for DeKalb County Schools—over the ten-year development period, the taxable value of property at PPCE will increase from \$21.8 million value of the two existing office buildings that will be retained, to \$247 million by 2027— an 11-fold increase in the taxable value of the property.
- A Dramatic Increase in School Property Taxes for DeKalb County Schools—This increase in property values at PPCE will result in a dramatic increase in property taxes paid to DeKalb County

1447 Peachtree Street NE, Suite 610, Atlanta, GA 30309 404.845.3550 www.blagroup.com



Schools—increasing from \$508,000 collected today on the two existing buildings which will remain to nearly \$5.8 million annually by the tenth year of development, (based on today's school millage rate). As with property values, this represents an 11-fold increase in property taxes generated by the development.

- Gradual Growth in the Number of DeKalb School Students living at PPCE—Over the next ten
  years, the projected number of students enrolled in the DeKalb County Schools will increase from
  zero today to 110 students by the tenth year—an annual growth rate of approximately 11
  students per year.
- As DeKalb Student Growth Occurs Educational Costs Funded from Property Taxes Increases—
  As the number of DeKalb County School Students living at PPCE gradually increases, the portion
  of their related education costs that comes from local sources will increase gradually as well.
  From \$61,000 in 2023 when the first students enter the DeKalb School system to \$378,000 in
  annual education costs by the tenth year.
- PPCE will Generate a Very Substantial Positive Net Fiscal Impact (revenues minus costs) to DeKalb County Schools—In each of the first ten years DeKalb County Schools will receive a significant positive net fiscal impact from the redevelopment of PPCE. It will increase from \$508,000 in 2018 to \$5.4 million annually by the tenth year. Over the ten-year period the cumulative net fiscal impact to DeKalb County Schools will be \$22.4 million.



Please call if you have any questions regarding this analysis. We appreciated the opportunity to work for Grubb Properties, Inc. on this assignment.

Very truly yours,

Kenneth D. Bleakly Jr

Kenneth D. Bleakly, Jr. Founder/Chairman



August 30, 2018

Andrew Rosti
Associate, Investments
Grubb Properties, Inc.
4601 Park Road
Suite 450
Charlotte, NC 28209

Re: School Impacts Analysis for The Park at Perimeter Center East—Dunwoody, Georgia

#### Dear Andrew:

This letter report presents our analysis of the potential fiscal impacts to DeKalb County Schools from the future development of Park at Perimeter Center East (PPCE) mixed use development that is being contemplated by Grubb Properties, Inc. in Dunwoody, Georgia.

Grubb Properties has acquired an existing office park in the Perimeter Center area of Dunwoody and has renovated and re-tenanted the three existing buildings. The company is seeking approval from the City of Dunwoody to create a more mixed-use development which would have 500,000 SF of new office space and 900 condominium units along with structured parking to accommodate all the uses on the site. The new development plan will take up to ten years to complete as the new components will be staged to come on line when market demand justifies. This area of Dunwoody has seen increasing development activity due to its excellent regional access, MARTA accessibility, and the recent arrival of State Farm's regional headquarters and the U.S. headquarters of Mercedes Benz nearby. The Perimeter Center area continues its evolution from its historic role as a regional shopping and office location to the Atlanta region's largest mixed-use suburban center.

# **Executive Summary**


The redevelopment of the Park at PCE will create a more intensive development on the existing 19.5 acres of the site through the addition of 500,000 SF of new office space, designed to attract high-end corporate clients and the 900 for-sale condominium units, all in a stacked flat configuration. The fiscal impacts from the redevelopment of the Park at PCE to the DeKalb County Schools, which operate the public-school system in the City of Dunwoody, can be summarized as follows:

 A Dramatic Expansion of the Tax Digest for DeKalb County Schools—over the ten-year development period, the taxable value of property at PPCE will increase from \$21.8 million value of the two existing office buildings that will be retained, to \$247 million by 2027— an 11-fold increase in the taxable value of the property.

> 1447 Peachtree Street NE, Suite 610, Atlanta, GA 30309 404.845.3550 www.blagroup.com



- A Dramatic Increase in School Property Taxes for DeKalb County Schools—This increase in property values at PPCE will result in a dramatic increase in property taxes paid to DeKalb County Schools—increasing from \$508,000 collected today on the two existing buildings which will remain to nearly \$5.8 million annually by the tenth year of development, (based on today's school millage rate). As with property values, this represents an 11-fold increase in property taxes generated by the development.
- Gradual Growth in the Number of DeKalb School Students living at PPCE—Over the next ten
  years, the projected number of students enrolled in the DeKalb County Schools will increase from
  zero today to 110 students by the tenth year—an annual growth rate of approximately 11
  students per year.
- As DeKalb Student Growth Occurs Educational Costs Funded from Property Taxes Increases—
  As the number of DeKalb County School Students living at PPCE gradually increases, the portion
  of their related education costs that comes from local sources will increase gradually as well.
  From \$61,000 in 2023 when the first students enter the DeKalb School system to \$378,000 in
  annual education costs by the tenth year.
- PPCE will Generate a Very Substantial Positive Net Fiscal Impact (revenues minus costs) to
  DeKalb County Schools—In each of the first ten years DeKalb County Schools will receive a
  significant positive net fiscal impact from the redevelopment of PPCE. It will increase from
  \$508,000 in 2018 to \$5.4 million annually by the tenth year. Over the ten-year period the
  cumulative net fiscal impact to DeKalb County Schools will be \$22.4 million.



The balance of this report documents these findings regarding the fiscal impacts of PPCE to DeKalb County Schools.

# **Development Overview**

Grubb Properties is seeking approvals from the City of Dunwoody to redevelop a 17-acre parcel, known as the Park at Perimeter Center East, which they acquired several years ago. The property is currently developed as three mid-rise office buildings, with a total of 285,000 SF of space, including extensive



greenspace and surface parking for the office tenants. The property is located on the east side of Ashford Dunwoody Road, in Perimeter Center area, near Perimeter Mall, and near to Park Place, an open-air retail center of shops and restaurants.

The first element of the redevelopment will be a resident building and associated parking structure located on the northern half of the site. As demand occurs, a second residential building and structured parking will follow and planned to deliver in conjunction with the new 2-acre park. Following the completion of the development's north parcel, the south parcel will be redeveloped as such time as an anchor tenant is identified to support the demolition of 53 Perimeter Center East and the construction of a new 500,000 SF office building. Further residential development will occur either concurrently or after the office development's completion.

The development plan for PPCE is summarized on the following exhibit.

Page 3

	Park at Perimeter Cent	ter East	
Buildings	Land Use	SF/Units	Operationa
<b>Existing Building</b>	S		
41 PCE	Office	95,000	Existing
47 PCE	Office	95,000	Existing
New Developme	ent		
Block A	Owner Stacked Flats	300	2023
Block E	Office	500,000	2024
Block E-1	Owner Stacked Flats	300	2025
Block E-2	Owner Stacked Flats	300	2026
<b>Subtotal New De</b>	evelopment		
	Office	500,000	
	Owner Stacked Flats	900	
Total Developm	ent		
	Office	690,000	
	Owner Stacked Flats	900	

Source: Grubb Properties, LLC

## Estimating Education Costs from Students at PPCE

PPCE is in the City of Dunwoody, which is in DeKalb County. As a result, public-school students from Dunwoody attend the DeKalb County School System. DeKalb is the third largest school system in the state with over 114,000 students enrolled and over 137 educational facilities throughout the County. Dunwoody has its own high school, middle school, and several elementary schools within the City limits. Dunwoody also is served by many private schools in the immediate area.

A review of budgetary data for the DeKalb County School Board indicates that for the FY 2017 school the total budget for the year is \$1.739 billion. Of that total, \$1.334 billion will be generated in the current year from various revenue sources. Property taxes account for \$511 million of the revenues generated by the school system, with significant other funding from state and federal resources. We estimate that 38.3% of DeKalb County School current year revenue comes from property tax sources.



According to the State Department of Education, in 2016 the DeKalb School System had 114,310 students enrolled. Dividing the DeKalb County Schools budget by the number of students in the system yields a per student education cost of \$12,336. Of this total per student cost, 38.3% comes from the property tax, or \$4,724 per student. Thus, in consideration of local education costs this is the portion of local educational costs that would be necessary to generate from property taxes to cover the cost of educating a student in the DeKalb County School System. We have used this per student cost in our estimate of educational costs from the future development of PPCE.

The next issue is estimating the number of new DeKalb School students that would be generated from new development at PPCE.

## School Aged Children in Dunwoody

The U.S. Census through its American Community Survey makes current estimates of the number of children in households by cities and counties from baseline data from the 2010 census. Shown below is the estimate of how many children in Dunwoody are enrolled in Kindergarten to 12<sup>th</sup> grade in 2015, which is the most recent data available.

City of Dunwoody School-Aged Children b	y Househol	d Tenure
	Owner	Renter
Duwoody Households with Children Present		
Occupied Housing Units	10,373	9,010
% Households with No Children	64.50%	76.50%
Households with No Children	6,691	6,893
% Households with Children	36.5%	25%
Households with Children	3,786	2,207
% Households with Children 6-17	19.9%	9.2%
Households with Children 6-17	2,064	829
The Proportion of School-Aged Childen in Publ	ic School	
Children 6-17 years old	7,632	
Children 6-17 in public school (73%)	5,571	
The Number of Public School-Aged Children Pe	r Household	by
Tenure		
% of Children 6-17 years old by tenure	0.647	0.353
Children 6-17 years old by tenure	3,605	1,967
Children 6-17 years per household by tenure	0.35	0.22

Source: U.S. Census Bureau: American Community Survey, BAG

As shown above, there are 10,373 owner housing units and 9,010 renter housing units in the City of Dunwoody. Census data for the City indicates 36.5% of owner households have one or more children present and 19.9% of owner households have children who are between the ages of 6 and 17—which roughly conforms to the number of students in Kindergarten through 12<sup>th</sup> grade. Among renter households, 25% have one or more children present and 9.2% have children present between the ages of



6 and 17 years old. Thus, in Dunwoody there are 2,064 owner households with one or more children between 6 and 17 and 829 renter households with one or more children from 6 to 17 years old present.

In Dunwoody, there are 7,632 children between the ages of 6 and 17. Census data shows that in Dunwoody, 73% of children attend public-school and 27% attend some form of private school. (The proportion of private school students is very high in Dunwoody, at 27%. County-wide, the proportion of private school students is only 12%, likely indicating the many private school choices available to Dunwoody families and their higher incomes allowing more of them to choose a private school option.)

Census data also indicates the <u>number</u> of children present by household tenure. This allows us to estimate the number of public-school students by household tenure using this ratio. As shown in the table above, 65% of the children ages 6 to 17 live in owner-occupied housing and 35% live in rental housing. This means there are 3,605 children aged 6-17 in owner unit, or .35 children per owner unit. Rental households have 1,967 children living with them, or an average of .22 children ages 6 to 17 per rental household in Dunwoody. Thus, overall in the City of Dunwoody there are .35 school aged children in DeKalb County Schools in a typical owner-occupied household and .22 school-aged children in DeKalb County Schools in a typical renter-occupied household.

# The Number of Public-school Students from the Park at Perimeter Center East

The ratios derived above provide an overall method for determining the current ratio of the average number of public-school students in Dunwoody by tenure type. A more precise estimate for the number of public-school students who will reside at PPCE can be made based on data generated for detailed household demographics by tenure, unit type and number of bedrooms in the unit.

This estimate is based on data generated by the Center for Urban Policy Research of Rutgers University in 2006 for the state of Georgia from a study funded by the Fannie Mae Foundation. This data provides the most accurate multipliers for residents and school aged children by tenure and number of bedrooms in the unit, available at the state level. It is based on a special analysis of U.S. Census data. Since the 1970s, the Center for Urban Policy Research at Rutgers University has been recognized nationally for their expertise on fiscal impact analysis, having authored the definitive research on this topic for over four decades under the direction of Dr. George Sternlieb, Dr. Robert Burchell and Dr. David Listokin. We have used these per person and per student multipliers in numerous studies and their results have been confirmed by results in the field.

While the data is now more than a decade old, the critical ratios it is based on change only very gradually over time. For example, the number of persons per household in DeKalb County has essentially remained the same over the past fifteen years, from 2.64 persons per household in 2000 to 2.63 persons per household in 2015 according to the U.S. Census Bureau, indicating the stability in household metrics.

Presented below is an estimate of the number of residents and public-school students that will be living at PPCE once it is completed, according to the development plan outlined earlier. This exhibit shows the number of occupied units per new residential building and, based on the number of those units and their bedroom configuration, estimates the number of residents and school public-school students that will be living in each building and for all residential buildings collectively.



	Park at Perimeter	r Center East Esti	nated Resid	lents and P	ublic-School Stu	udents	
	Total Units	Occupied Units	Persons/ Unit	Total Persons	School Aged Children/Unit	Total School- Aged Children	Total Public- school Students**
Block A Owner Stacked Flats							
1 bedroom	135	128	1.39	178	0.07	9	
2 bedroom	<u>165</u>	<u>157</u>	1.66	<u>260</u>	0.17	<u>27</u>	
subtotal	300	285		438		36	26
Block E-1 Owner Sta	cked Flats						
1 bedroom	135	128	1.39	178	0.07	9	
2 bedroom	150	143	1.66	237	0.17	24	
3 bedroom*	<u>15</u>	<u>14</u>	1.93	<u>28</u>	0.27	<u>4</u>	
subtotal	300	271		415		37	27
Block E-2 Owner Sta	cked Flats					1, 120	
1 bedroom	135	128	1.39	178	0.07	9	
2 bedroom	150	143	1.66	237	0.17	24	
3 bedroom*	<u>15</u>	<u>14</u>	1.93	<u>28</u>	0.27	4	
subtotal	300	285		442		37	27
Total Residents/Pub	lic-school Students						
	900	841		1,296		110	80

<sup>\*</sup>BAG estimate for total persons/ school-aged children

Bureau

Source: Rutgers University CUPR," Fannie Mae Foundation, Residential Demographic Multipliers (Georgia)", 2006, BAG

Based on the application of the per resident and per pupil multipliers for owner-occupied units by bedroom type, we have estimated that there will be 1,296 residents living in the three residential buildings at PPCE. We estimate there will be 110 public-school students combined from the three residential buildings. Block A will have the lowest number of public-school students since they will not include any three-bedroom units and there will be a significant number of one-bedroom units, which typically generate the fewest school aged children. The condominium units In Block E-1 and Block E-2 will have a slightly higher number of public-school students due to the lower ratio of one-bedroom units and the inclusion of some three-bedroom units, which tend to attract slightly more families.

The reason that the number of public-school students is relatively low compared to the average for Dunwoody overall by tenure type presented earlier, is due to the unique characteristics of the proposed units. As these projections indicate, stacked flat condominiums tend to appeal primarily to two groups: The first are single individuals or couples without children, who are part of the Millennial generation and have not formed families as yet, or the second, Generation X or Baby Boomer households with no children present in the household, often empty nesters or childless couples or "mingles" living together. Also, the

<sup>\*\*</sup> Dunwoody public-school ratio of 73% per U.S. Census



Page 7

sales prices for these units will skew them to more affluent households with incomes in the \$60,000 to \$150,000 range, which tend to be more single, and/or adult-only households.

# The Net Fiscal Impacts to DeKalb County Schools from PPCE Development

This final section of the report estimates the property taxes that will be generated by the PPCE development and compares those revenues to the cost of educating the new public-school students from the development to determine the **net fiscal impact** of the development to DeKalb County Schools.

Shown below is an estimate of the property taxes which will be generated from the PPCE development at build-out. As shown, the construction of the three new residential buildings, and the new office building plus the two existing office buildings which will remain, will generate approximately \$5.8 million in property taxes to the DeKalb County Schools. This represents 1.14% of the total revenue the DeKalb Schools anticipate from property taxes in 2017.

			Park at Perime	ter Center East			
Buildings	Land Use	SF/Units	Development Value /SF/Unit	Appraised Value/SF/Unit	Assessed Value SF/Unit	Taxable Value/SF/Unit	Total
Existing Building	gs						
41 PCE	Office	94,734			\$115.85	\$115.85	\$10,974,933.90
47 PCE	Office	95,298			\$113.06	\$113.06	\$10,774,391.88
Subtotal Existing	Development						\$21,749,325.78
New Developme	ent						
	Owner Stacked						
Block A	Flats	300	\$400,000	\$400,000	\$160,000	\$147,500	\$44,250,000
Block E	Office Owner Stacked	500,000	\$425	\$375	\$150	\$150	\$75,000,000
Block E-1	Flats Owner Stacked	300	\$383,500	\$450,000	\$180,000	\$167,500	\$50,250,000
Block E-2	Flats	300	\$425,000	\$500,000	\$200,000	\$187,500	\$56,250,000
<b>Subtotal New D</b>	evelopment						\$225,750,000
<b>Total Developm</b>	ent Value						\$247,499,326
Estimated Prope	erty Taxes DeKalb Cou	nty Schools					
DeKalb County	Millage Rate						Property Taxes
Schools	0.023380						\$5,786,534.24

Source: DeKalb Tax Commissioner property data base, BAG


As the proposed redevelopment of PPCE could take as long as a decade to complete, both the growth in new school revenues and public-school enrollment will be a gradual process, occurring as each building is constructed and occupied over the next ten years.



We have prepared a ten-year forecast for the annual net fiscal impact to the schools over the period to understand the potential growth in revenues and public educational costs and their net fiscal impact to DeKalb County Schools. As shown on the following page, over the next ten years the redevelopment of PPCE will generate an estimated \$23.4 million in property tax revenues to DeKalb County Schools—increasing from \$508,000 in the first year to \$5.8 million at build-out in the tenth year.

Over the ten-year period the number of public-school students will increase from zero in the initial years to 110 by the tenth year, an average growth of 11 students per year over the period. The educational costs associated with the new public-school students covered by local property taxes will increase from zero in the first five years to \$378,140 per year by the tenth year—for a cumulative educational cost of \$1.06 million over the period.

Thus, the net fiscal impact (the increase in school revenue minus educational costs) to DeKalb County Schools from new public-school students from PPCE will be very positive, with a surplus of \$22.4 million over the ten-year period. And, over the ten-year period there will be a positive net fiscal impact in each year.



Please call if you have any questions regarding this analysis. We appreciated the opportunity to work for Grubb Properties, Inc. on this assignment.

Very truly yours,

Kenneth D. Bleakly Jr

Kenneth D. Bleakly, Jr. Founder/Chairman

Page 9



			Park	rk at Per	imeter C	enter Ea	st Increme	ental De	Kalb Co.	School Fi	scal Imp	at Perimeter Center East Incremental DeKalb Co. School Fiscal Impacts 2018-2027	27					
	:-[	2018	2019		2020		2021	X	2022	2023		2024		2025	2026		2027	Cumulative
Existing Office Taxable Value	· (2)	21,749,392	\$ 21,745	3,392 \$	21,749,3	92 \$ 26	1,749,392	\$ 21,7	749,392	\$ 21,745	3,392 \$	21,749,392	S.	21,749,392 \$	\$ 21,749,392 \$ 21,749,392 \$ 21,749,392 \$ 21,749,392 \$ 21,749,392 \$ 21,749,392 \$ 21,749,392 \$ 21,749,392 \$ 21,749,392	\$ 5	1,749,392	
New Development Taxable Values																		
Block A Owner										\$ 44,250,000	\$ 000'0	44,250,000	ŝ	44,250,000 \$ 44,250,000 \$	\$ 44,250,000 \$		44,250,000	
Block E Office											¢3·	75,000,000	\$	75,000,000 \$ 75,000,000 \$	3 75,000,000	s)	75,000,000	
Block F-1 Owner													s)	50,250,000 \$	\$ 50,250,000	s,	50,250,000	
Block E-2 Owner														s	\$ 56,250,000	v>	56,250,000	
Total Taxable Value	s)	21,749,392	\$ 21,749	3,392 \$	21,749,3	92 \$ 2	1,749,392	\$ 21,	749,392	5 65,99	3,392 \$	140,999,392	47-	191,249,392 \$	\$ 21,749,392 \$ 21,749,392 \$ 21,749,392 \$ 21,749,392 \$ 21,749,392 \$ 65,999,392 \$ 140,999,392 \$ 191,249,392 \$ 247,499,392	\$ 24	7,499,392	
School Property Taxes	s	508,501 \$ 508,501	\$ 506	3,501 \$		508,501 \$	508,501 \$		508,501	\$ 1,545	\$ 990'8	508,501 \$ 1,543,066 \$ 3,296,566 \$	44	4,471,411 \$	5,786,536	s	5,786,536	5,786,536 \$ 23,426,618
Estimated Public Students																		
Existing Office		0		0		0	0		0		0		0	0	0	_	0	
Block A Owner											13	2	56	26	26		26	
Block E Office													0	0	0	_	0	
Block E-1 Owner														13	77		27	
Block E-2 Owner															13		27	
Total Public Students		0		0		0	0		0		13	2	26	39	99		80	
DeKalb Schools Per Pupil Property Taxes	s	4,724	vs.	4,724 \$	4,7	4,724 \$	4,724	vs	4,724	.s.	4,724 \$	4,724	s	4,724 \$	4,724	47	4,724	
DeKalb School Cost From PPCE Students	s).	,	9	47-	•	s)s	,	s,	r	\$ 65	61,412 \$	122,824	es.	184,236 \$	3 312,004	97-	378,140	378,140 \$ 1,058,615
Net Fiscal Impact (Surplus) to DeKalb Schools Source South Democrates BAG	ss.	508,501 \$		508,501 \$	508,501	\$ 105	508,501	رب د	508,501 \$		1,481,654 \$	3,173,742	ss:	4,287,175 \$	5,474,532	s.	5,408,396	5,408,396 \$ 22,368,003
מסמורה. תומכם היסובים מהם, משם																		



### Terms and Conditions Governing this Research and Report

Accuracy of Report: Every reasonable effort will be made to ensure that the data developed in this assignment reflect the most accurate and timely information possible and is believed to be reliable. This consulting assignment will be based on estimates, assumptions and other information developed by Bleakly Advisory Group ("BAG") from its independent research efforts, general industry knowledge and consultations with the client and its representatives for this assignment. No responsibility is assumed for inaccuracies in reporting by the client, its agents or representatives or any other data source used in preparing or presenting this study. The research and reports are based on information that is current as of the date of the report. BAG assumes no responsibility to update the information after the date of the report. The research may contain prospective financial information, estimates or opinions that represent our view of reasonable expectations at a particular point in time, but such information, estimates or opinions are not offered as predictions or as assurances that a particular outcome will occur. Actual results achieved during the period covered by our prospective analysis may vary from those described on our research and report and variations may be material. Therefore, nor warranty or representation is made by BAG that any of the projected values or results contained in the work product from this assignment will actually be achieved.

**Usage of Report:** The research product may not be used, in whole or in part, in any public or private offering of securities or other similar purpose by the client without first obtaining the prior written consent of BAG.

**Termination**: Should you determine to terminate this agreement for any reason you agree to so notify BAG via letter and agree to pay for work completed by BAG up to the date of the notification of termination.

Entirety of Agreement: The terms and conditions of this agreement embody the entirety of the agreement and understanding between the parties hereto and there are no other agreements and understandings, oral or written, with reference to the matter hereof that are not merged herein and superseded hereby. No alternation, change or modification of the terms of the agreement shall be valid unless made in writing and signed by both parties.

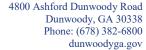
**Dispute Resolution:** If a dispute arises out of or related to this agreement, or the breach thereof, the parties will attempt to settle the matter through amicable discussion. If no agreement can be reached, the parties agree to use mediation before resorting to a judicial forum. The cost of the third-party mediator will be shared equally by the parties.

*Limitation of Liability:* The client agrees that as a result of any mediation or legal action resulting from this assignment BAG's maximum liability is limited to the fees it receives for the assignment.

Governing Law: The agreement shall be governed by the laws of the State of Georgia.









December 12, 2018

David Kirk, Troutman Sanders LLP 600 Peachtree, Suite 3000 Atlanta, GA 30308

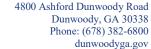
RE: RZ 18-02 & SLUP18-02(A&B), 41, 47 53 Perimeter Center E. (Parcel ID 18 347 03 010, 18 347 03 009, and 18 347 03 008)

#### To Whom It May Concern:

This letter serves to inform you that the Mayor and City Council approved of your request for RZ 18-02 and SLUP18-02(A&B) at their December 10, 2019 meeting. As noted in the meeting date of record, the approved case was approved to allow a rezoning of the subject properties from their current O-I (Office Institution) District to a PC-2 (Perimeter Center, Subarea 2), and two Special Land Use Permits ("SLUP"): 1.) to allow a Development of Regional Impact, and 2.) to modify the build-to-zone of a general building. In accordance with the aforementioned approval, the development shall be in substantial compliance with the following conditions and exhibits:

EXHIBIT A: Conceptual Site Plan, completed by Kimley Horn, dated November 27, 2018 EXHIBIT B: Phasing Plan, completed by Kimley Horn, dated November 27, 2018

- The Subject Property is hereby rezoned from the O-I (Office-Institution) zoning classification
  to the PC-2 (Perimeter Center District Subarea 2) zoning classification to allow for the
  development of up to 700,000 square feet of office space in three multi-story buildings, up
  to 900 residential units in four stand-alone multi-story buildings, together with accessory
  space and associated parking structures, one of which will be lined with residential units
  along its frontage (the "Development");
- 2. Maximum building heights in the Development shall be governed by the requirements of the PC-2 District, as set forth in Figure 27-104-3 in Section 27-104(c)(1) of the Perimeter Center Districts, except, to the extent that the additional building height of the 20-story office tower found on the southern portion of the site as depicted in Exhibit "A" is hereby approved as a condition of zoning;
- 3. Two Special Land Use Permits, as more specifically described in the Application materials submitted in support of Cases SLUP 18-02A and SLUP 18-02B, are hereby approved;
- 4. The phasing of the Development's construction shall generally conform to the Phasing Plan attached as Exhibit "B." Except as otherwise provided in these conditions, the Owner shall have the sole right to determine the specific sequence of the buildings and other improvements with each Phase. Improvements on Perimeter Center East as indicated on the Conceptual Site Plan, with the exception of the multi-use trail described in Condition 8, shall be developed concurrently with the adjacent phase of Development; provided, however, the Owner shall have the right, in its sole discretion, to construct any improvements shown on Perimeter Center East in advance of the adjacent phase's construction. The Owner agrees to consult with the City's Community Development Director on any changes to the proposed Phasing Plan;
- 5. At least fifty percent (50%) of the ground level north-south secondary linear street frontage of residential buildings B1, B2, and D1 as shown on the Conceptual Site Plan, together with the frontage of the townhomes lining Deck B, shall contain an active use to a depth of at least 20 feet from the face of such buildings. Such active uses may include, but shall not be limited to, retail space, restaurants or other food sales, building leasing areas, resident





lounges, lobbies, fitness centers, cycle training and cycle maintenance areas, live-work units, and residential stoops (which shall not be required to meet the 20-foot depth requirement). At least 100 linear feet of such active use space shall be designed so as to be capable of conversion to retail or restaurant space in response to market demand in the future. An additional 100 linear feet of space within the Development shall be designed so as to be capable of conversion to retail or restaurant space in response to market demand in the future. Residential buildings B1 and D1, as well as the new office building, shall each be designed so as to contain at least 2,500 square feet of space that may be converted to retail or restaurant uses. At project build-out, the Development shall contain a minimum of 12,500 square feet of retail or restaurant space and the Owner may convert up to an additional 15,000 square feet of office space to retail or restaurant use, depending on demand. The particular mix of active uses and timing of conversion to retail or restaurant space shall be determined by the Owner in its sole discretion, following consultation with the Community Development Director;

- 6. Title to the Subject Property may be held in different ownership through any legal means, even if any of the resulting separately-owned parcels or tax parcels would not meet all of the PC-2 requirements and these conditions (the "Requirements") following legal separation provided that (1) collectively, the separately-owned parcels or tax parcels meet all of the Requirements and function together as a unified development site allowing vehicular and pedestrian circulation as well as the sharing of common area amenities, (2) the Subject Property is not divided in a manner that prevents vehicular access to sufficient parking entrances or exits by occupants of any structure or prevents access to the entire Development by police, fire and emergency service personnel; provided, however, the Owner shall have the right, in its sole discretion, to provide dedicated entry and secure access to all or any portion of the parking spaces within the parking decks; (3) the owner of a resulting separate parcel or tax parcel previously developed pursuant to the Requirements shall be allowed to rebuild equal or lesser floor area of any structure located on such separate parcel or tax parcel; and (4) no additional signage will be allowed beyond that permissible for the entire Subject Property under the City of Dunwoody Sign Ordinance;
- 7. Construction of the proposed Main Park shown on the Conceptual Site Plan (Exhibit "A") shall be completed prior to the issuance of the Certificate of Occupancy for any residential units in excess the first 300 units constructed as part of the Development;
- 8. The portion of the multi-use path crossing of Perimeter Center East within the City right-of-way, as shown on the Conceptual Site Plan (Exhibit "A"), shall be constructed within six months of the issuance of the Phase I Land Disturbance Permit. The remaining portion of the multi-use path shall be constructed concurrently with the proposed Main Park shown on the Conceptual Site Plan in consultation with the City's Parks Director and Director of Public Works. Upon completion of the portion of the multi-use path crossing within the City right-of-way, the City shall assume all responsibility for that portion of the path crossing's maintenance, safety, and repair;
- 9. Pursuant to O.C.G.A Section 36-71-1, et seq., the Owner shall enter into a Development Agreement with the City to contribute no more than \$100,000 toward the design and construction of additional transportation infrastructure improvements located in the vicinity of the Development, such improvements to be determined and constructed by the City;
- 10. Prior to the issuance of a building permit, a final plat of the Subject Property shall be reviewed and approved by the City of Dunwoody and recorded with DeKalb County;
- 11. The Owner shall maintain the existing intersection configuration and laneage at Perimeter Center East and Driveway #2, identified as intersection number 7 in the traffic impact study, as required by the Development of Regional Impact Review GRTA Notice of Decision dated October 5, 2017;
- 12. The Owner shall provide a TY2 transition yard type adjacent to the northern property line of the Subject Property. Within such TY2 transition yard, a pedestrian connection shall be provided between the Subject Property and the adjacent property to the north, at the approximate location indicated on the Conceptual Site Plan (Exhibit "A"); provided, however, the Owner shall not be required to construct such connection if the owner of the





adjacent property to the north refuses to provide necessary easements for the construction and use of such pedestrian connection;

- 13. The Owner shall continue to participate financially on a pro rata basis in the existing private shuttle service between the Dunwoody MARTA rail station, the Development, and other developments in the Perimeter Center East area. Should operations of the existing private shuttle terminate, the Owner will work with the Director of Community Development, and staff of the Perimeter Community Improvement District, MARTA, and other parties as appropriate to participate in other private shuttle operations in the area and facilitate MARTA bus service improvements;
- 14. If the proposed Development's vertical construction or equipment exceeds 200 feet above ground level, a completed FAA Form 7460-1 ("Notice of Proposed Construction or Alteration") must be submitted to the Federal Aviation Administration.
- 15. It is understood that the precise layout of the proposed Development has not been finalized to the extent of producing construction drawings; however, the location of all buildings, streets, driveways, and pedestrian amenities such as plazas, parks, sidewalks, pathways, and other green space shall be substantially similar to that depicted in the Conceptual Site Plan attached hereto as Exhibit "A." As the Conceptual Site Plan is finalized for purposes of seeking a Land Disturbance Permit, the Owner agrees to consult with the City's Community Development Director on any minor changes to the proposed Site Plan. To the extent any construction activities or improvements associated with the Development may occur or be located on property owned by the City, the City will cooperate with the Owner and grant all easements necessary to construct the Development and associated improvements. The precise location of such easements shall be identified as construction drawings are finalized;
- 16. All streets internal to the Development shall be of the street type depicted on the Conceptual Site Plan and shall remain private. Once constructed, the general public shall have access to such streets, however; the Owner shall consult with the Community Development Director, the Director of Public Works, and the Police Chief and/or Fire Chief prior to limiting access to the streets for purposes of security, safety, or any other purpose. Pedestrian facilities, on-street parking, and bicycle facilities within the Development and on Perimeter Center East shall be constructed in general accordance with the Conceptual Site Plan, with minor variations subject to approval by the Director of Community Development and the Public Works Director:
- 17. The total number of parking spaces located in parking structures otherwise required by the Zoning Ordinance may be adjusted downward to reflect any changes in the square footage of any of the uses in the Development, to assure adequate parking, to account for access to transit, or to account for shared parking. Shared parking facilities may be approved by the Director of Community Development pursuant to Section 27-204(g) of the Zoning Ordinance. The Owner shall have the right, in its sole discretion, to provide dedicated entry and secure access to all or any portion of the parking spaces within the parking decks. In addition, the Owner shall make deeded/dedicated parking spaces available for a fee to residential property owners, such fee to be determined in the sole discretion of the Owner;
- 18. At Development build-out, no more than ten percent (10%) of the total residential units within the Development shall be 3-bedroom units or larger;
- 19. The parking structures will use compatible materials to the building and street level facades, shall incorporate architectural elements to provide visual screening of vehicles and interior lighting, and may provide sufficient open areas to allow natural ventilation. As building designs are finalized for purposes of seeking a Building Permit, the Owner agrees to consult with the City's Community Development Director on any minor variations from the Building Design Criteria;
- 20. The Owner will commit at least \$50,000 toward public art to be installed in the Main Park shown on the Conceptual Site Plan (Exhibit "A"). The Owner shall provide these funds in tandem with the construction of the Main Park and shall include a process to engage the local arts community to generate excitement around the art, the Park, and the bike/pedestrian path;
- 21. To the extent permitted by law or regulation, no more than ten percent (10%) of the residential units in the proposed development may be made available for rent by the





owner(s) of such units at any one time. This requirement shall be included in any governing documents of any Property Owners' Association or Condominium Association, as applicable, to be formed in connection with this proposed development;

- 22. Pursuant to O.C.G.A Section 36-71-1, et seq., the Owner shall enter into a Development Agreement with the City to contribute up to fifty percent (50%) of the funds needed for the design and construction of a "best practices" multi-use bicycle facility connecting the Subject Property along Perimeter Center East to its southern intersection with Ashford-Dunwoody Road, such improvement to be designed and constructed at the direction of the Owner. Construction of this improvement shall begin no later than the date on which the Land Disturbance Permit is issued for the new office building designated as "Block D2" on the Site Plan, provided the City contribution has been made and the City has acquired any right-of-way necessary for the construction of such improvement. In no event shall the total of such contribution by the Owner exceed \$175,000;
- 23. No more than 10% of units may be rented at any one time and short-term rentals (i.e. VRBO, AirBnb) shall be prohibited; and
- 24. All site, outdoor, and structured parking lighting shall be 3500K or lower color temperature, and 85 Color Rendering Index (CRI) or higher.

Please keep this letter for your records and for future permit approvals. If we may be of service to you in the future, please contact the Community Development Department at 678-382-6800.

Sincerely,

John Olson, AICP Planning Manager

City of Dunwoody, Georgia

Cc: RZ File



### **MEMORANDUM**

To: Mr. Paul O'Shaughnessy, Grubb Properties, Inc.

From: Ms. Elizabeth Johnson, P.E., PTOE

Date: August 29, 2018

RE: The Park at Perimeter Center - Dunwoody, GA - Traffic Memorandum

Kimley-Horn is pleased to provide this memorandum regarding the project traffic for the currently proposed *Park 2.0* development in the City of Dunwoody, Georgia. The proposed *Park at Perimeter Center* development was originally analyzed as DRI #2691, submitted in September 2017 and approved in October 2017. DRI #2691 contemplated 1,200 residential units, 500,000 SF of new office space, and 12,000 SF of retail. It should be noted that the existing 92,686 SF of office space will be demolished as a part of this project, however to present a more conservative analysis, the demolished land uses were not accounted for in the trip generation. Since the approval of DRI #2691, the residential land use density has been reduced from 1,200 units to 900 units for the currently proposed *Park 2.0* development, while the office and retail land uses remain constant. This memo presents a comparison of the expected trip generation for the proposed densities.

#### TRIP GENERATION

Project traffic, for the purposes of this evaluation, is defined as the vehicle trips expected to be generated by the proposed development. Anticipated trip generation for the *Park at Perimeter Center* development was calculated using rates and equations contained in the Institute of Transportation Engineers' (ITE) *Trip Generation Manual*, 9<sup>th</sup> Edition, 2012. This analysis compared the projected trips generated by the following three land uses: Apartment (ITE Code 220), Office (ITE Code 710), and Shopping Center (ITE Code 820). The density and the anticipated project trip generation are summarized in **Table 1** and **Table 2**.

Table 1: Trip Gene	ration Summar	y: DRI #2691 (	(Septem	ber 201	7)			
		Daily Trips	AM	Peak H	our	PM	Peak H	our
Land Use	Density	(24 Hours)	Total	In	Out	Total	In	Out
Apartment (ITE 220)	1,200 units	7,396	592	118	474	678	441	237
General Office Building (ITE 710)	500,000 SF	4,461	693	610	83	638	108	530
Shopping Center (ITE 820)	12,000 SF	512	12	7	5	45	22	23
Total Gross Trips		12,369	1,297	735	562	1,361	571	790
MIXED USE REDUCTIONS – Total		-230	-28	-14	-14	-60	-30	-30
ALTERNATIVE MODE REDUCTION – Total		-1,214	-126	-72	-54	-131	-54	-77
PASS-BY REDUCTION – Total		-136	0	0	0	-10	-5	-5
Net New Trips		10,925	1,143	649	494	1,160	482	678



Mr. Paul O'Shaughnessy, August 29, 2018

Table 2: Trip Genera	ation Summary:	Revised 201	8 Site Pl	an Dens	sity			
		Daily Trips	AM	Peak H	our	PM	Peak H	our
Land Use	Density	(24 Hours)	Total	In	Out	Total	In	Out
Apartment (ITE 220)	, 900 units	5,578	445	89	356	513	333	180
General Office Building (ITE 710)	500,000 SF	4,461	693	610	83	638	108	530
Shopping Center (ITE 820)	12,000 SF	512	12	7	5	45	22	23
Total Gross Trips		10,551	1,150	706	444	1,196	463	733
MIXED USE REDUCTIONS – Total		-226	-28	-14	-14	-60	-30	-30
ALTERNATIVE MODE REDUCTION – Total		-1,032	-112	-69	-43	-115	-44	-71
PASS-BY REDUCTION – Total		-136	0	0	0	-10	-5	-5
Net New Trips		9,157	1,010	623	387	1,011	384	627

As shown in **Table 1** and **Table 2**, the 2018 proposed densities are projected to generate approximately 1,768 less total daily trips (884 in; 884 out) than the original densities proposed in DRI #2691.

Also shown in **Table 1** and **Table 2**, the 2018 proposed densities are projected to generate approximately 133 less total AM peak hour trips (26 in; 107 out) and 149 less total PM peak hour trips (98 in; 51 out) than the original densities proposed in DRI #2691.

Table 3: Percent	age Difference: Pro	oosed 2017 and 201	8 Densities
	September 2017 Trip Generation	August 2018 Trip Generation	Percentage Reduction
Total Gross Trips	12,369	10,551	15%
Net New Trips	10,925	9,157	16%

As shown in **Table 3**, there is an approximately 15% reduction in total gross trips between the densities proposed as a part of DRI #2691 in September 2017 and the 2018 proposed densities. Additionally, there is a 16% reduction in the projected net new project trips between the two scenarios.

#### SUMMARY

Based on the findings above, the proposed 2018 densities are projected to generate approximately 1,768 less total daily trips (884 in; 884 out) than the original densities proposed in DRI #2691 (September 2017). Also, the proposed 2018 densities are projected to generate approximately 133 less total AM peak hour trips (26 in; 107 out) and 149 less total PM peak hour trips (98 in; 51 out) than the original densities proposed in DRI #2691. The proposed 2018 densities are projected to reduce project trips by approximately 15% compared to the proposed densities in DRI #2691.

The project trips for the proposed development was estimated using rates and equations contained in the Institute of Transportation Engineers' (ITE) *Trip Generation Manual*, 9<sup>th</sup> Edition, 2012 in order to be consistent with DRI #2691. It should be noted that the 10<sup>th</sup> Edition of the ITE *Trip Generation Manual* has been released, but was not available at the time of DRI #2691.

K:\ALP\_PRJ\018740000\_The Park\ENG\Traffic\Park 2.0\Memo\2018-08-29\_The Park Trip Gen Compare Memo.docx

kimley-horn.com 11720 Amber Park Drive, Suite 600, Alpharetta, GA 30009

770 619 4280



Mr. Paul O'Shaughnessy, August 29, 2018

Harrison D. Fall

Harrison Forder, E.I. (AL)

**Project Analyst** 

We hope this information is helpful. If you have any questions concerning this letter or need additional information, please do not hesitate to contact me.

Sincerely,

KIMLEY-HORN AND ASSOCIATES, INC.

Elizabeth Johnson, P.E., PTOE

Elizalith Johnson

Project Manager

Attachments:

Trip Generation Analysis (9<sup>th</sup> Edition)

September 2017 DRI #2691 Site Plan

Revised 2018 Site Plan

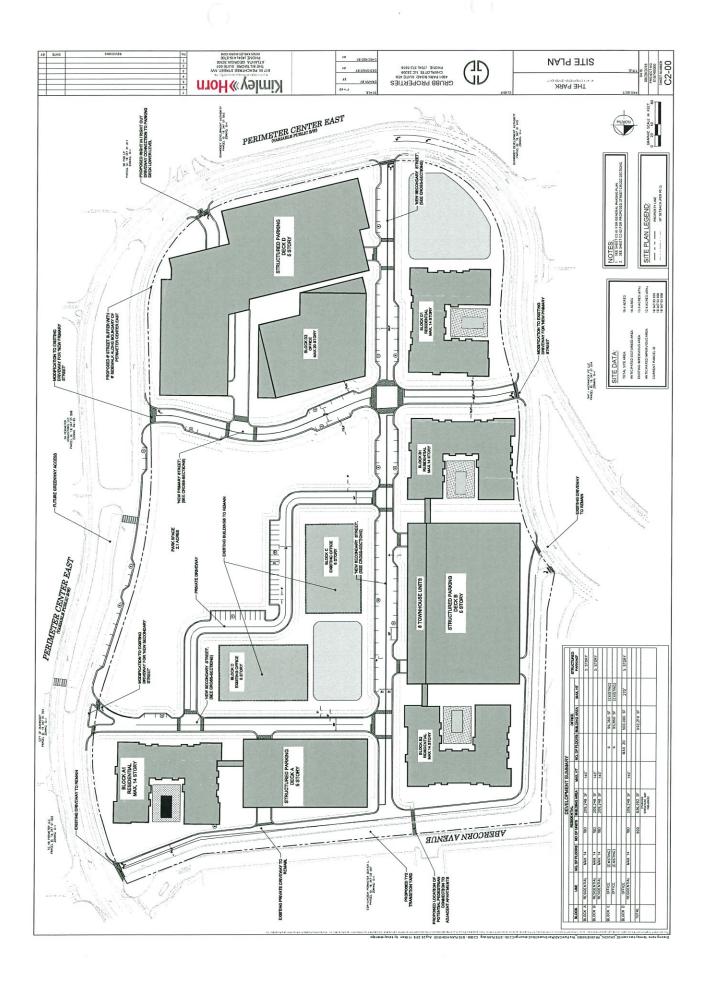
		rip Generation Analysis (9th Ed.) erimeter Center DRI #2691 - Sept City of Dunwoody, GA		•					
and Us		Intensity	Daily	I AN	/ Peak H	lour	P	M Peak He	our
		100-2553335 (2-5) <b>*</b>	Trips	Total	In	Out	Total	In	Out
ropose	d Site Traffic								
220	Apartment	1.200 d.u.	7.396	592	118	474	678	441	237
710	General Office Building	500,000 s.f.	4,461	693	610	83	638	108	530
820	Shopping Center	12,000 s.f. gross leasable area	512	12	7	5	45	22	23
0	s Trips		12,369	1,297	735	562	1,361	571	790
	ential Trips		7,396	592	118	474	678	441	237
Resid	Mixed-Use Reductions		-100	-11	-1	-10	-28	-17	-11
	Alternative Mode Reductions		-730	-58	-12	-46	-65	-42	-23
	Adjusted Residential Trips		6,566	523	105	418	585	382	203
06.	Tring		4,461	693	610	83	638	108	530
Office	Mixed-Use Reductions		-58	-12	-10	-2	-22	-9	-13
	Alternative Mode Reductions		-440	-68	-60	-8	-62	-10	-52
	Adjusted Office Trips		3,963	613	540	73	554	89	465
Retail	Trips		512	12	7	5	45	22	23
1 totali	Mixed-Use Reductions		-68	-5	-3	-2	-10	-4	-6
	Alternative Mode Reductions		-44	0	0	0	-4	-2	-2
	Pass By Reductions (Based on ITE Rates)		-136	0	0	0	-10	-5	-5
	Adjusted Retail Trips		264	7	4	3	21	11	10
	Mixed-Use Reductions		0	0	0	0	0	0	0
	Alternative Mode Reductions		0	0	0	0	0	0	0
	Pass By Reductions (Based on ITE Rates)		0	0	0	0	0	0	0
	Adjusted Restaurant Trips		0	0	0	0	0	0	0
Other	Nan Davidantial Trina		0	0	0	0	0	0	0
Other	Non-Residential Trips Mixed-Use Reductions		0	0	0	0	0	0	0
	Alternative Mode Reductions		0	0	0	0	0	0	0
			0	0	0	0	0	0	0
	Adjusted Other Non-Residential Trips		0	U	U	0	U	U	0
Mixed	-Use Reductions - TOTAL		-226	-28	-14	-14	-60	-30	-30
Altern	ative Mode Reductions - TOTAL		-1,214	-126	-72	-54	-131	-54	-77
Pass-	By Reductions - TOTAL		-136	0	0	0	-10	-5	-5
New 7	rips		10,793	1,143	649	494	, 1,160	482	678
Drive	vay Volumes		10,929	1,143	649	494	1,170	487	683

k: alp\_prj 018740000\_the park eng traffic park 2.0 memo [trip generation.xlsm]2017 dri trip gen

Trip Generation A	analysis (9th Ed.)
The Park at Perimeter Center New	Land Use Densities - August 2018
City of Duny	woody, GA

Land Use		Intensity	Daily	AN	1 Peak H	our	PI	M Peak Ho	our
			Trips	Total	In	Out	Total	In	Out
Proposed Site Traffic									
520000 20 00 000		120							
220 Apartment	900	0.000000	5,578	445	89	356	513	333	180
710 General Office Building	500,000	1986	4,461	693	610	83	638	108	530
820 Shopping Center	12,000	s.f. gross leasable area	512	12	7	5	45	22	23
Gross Trips			10,551	1,150	706	444	1,196	463	733
Residential Trips			5,578	445	89	356	513	333	180
Mixed-Use Reductions			-100	-11	-1	-10	-28	-17	-11
Alternative Mode Reductions			-548	-44	-9	-35	-49	-32	-17
Adjusted Residential Trips			4,930	390	79	311	436	284	152
Office Trips			4,461	693	610	83	638	108	530
Mixed-Use Reductions			-58	-12	-10	-2	-22	-9	-13
Alternative Mode Reductions			-440	-68	-60	-8	-62	-10	-52
Adjusted Office Trips			3,963	613	540	73	554	89	465
7.5,10.00									
Retail Trips			512	12	7	5	45	22	23
Mixed-Use Reductions			-68	-5	-3	-2	-10	-4	-6
Alternative Mode Reductions			-44	0	0	0	-4	-2	-2
Pass By Reductions (Based on ITE Rates)		977	-136	0	0	0	-10	-5	-5
Adjusted Retail Trips			264	7	4	3	21	11	10
Mixed-Use Reductions			0	0	0	0	0	0	0
Alternative Mode Reductions			0	0	0	0	0	0	0
Pass By Reductions (Based on ITE Rates)			0	0	0	0	0	0	0
Adjusted Restaurant Trips			0	0	0	0	0	0	0
			2200						
Other Non-Residential Trips			0	0	0	0	0	0	0
Mixed-Use Reductions			0	0	0	0	0	0	0
Alternative Mode Reductions			0	0	0	0	0	0	0
Adjusted Other Non-Residential Trips			0	0	0	0	0	0	0
Mixed-Use Reductions - TOTAL		ŀ	-226	-28	-14	-14	-60	-30	-30
Alternative Mode Reductions - TOTAL			-1,032	-112	-69	-43	-115	-44	-71
Pass-By Reductions - TOTAL			-136	0	0	0	-10	-5	-5
New Trips		l	9,157	1,010	623	387	1,011	384	627
Driveway Volumes		1	9,293	1,010	623	387	1,021	389	632

k: alp\_prj 018740000\_the park eng traffic park 2.0 memo [trip generation.xlsm]2018 new densities



### Kirk, David C.

From:

Andrew Smith < ASmith@atlantaregional.org>

Sent:

Tuesday, July 10, 2018 4:44 PM

To:

Kirk, David C.

Cc:

Dan Schumacher; Paul O'Shaughnessy; Houston, Justin; Richard McLeod; Emily Estes

Subject:

RE: DRI # 2691 - Park at Perimeter Center

Attachments:

Letter Regarding DRI 269107032018\_104641.pdf; Site Plan.pdf

David,

Thanks for your email. I was out all of last week and am catching up now.

Per our DRI rules, ARC may determine that a previously submitted DRI is subject to a new review if the project changes are substantial enough. Examples of changes that may lead the RC to determine that an additional comment opportunity is warranted include, but are not limited to, a substantial increase in project size or a substantial change in the mix of uses. In making its determination, the RC considers such factors as whether the potential for project impacts will change substantially for the altered project and whether significant time has passed since the previous DRI process (thus increasing likelihood that affected parties' views on the project have changed).

Based on the information submitted (attached), ARC's view is that the new proposal is not substantially different from DRI 2691 so as to warrant a new review. Specifically it is unchanged in terms of mix of uses, and the number of residential units is decreasing whereas ARC considers increases in project size when making its determinations. Site access remains unchanged as well. Finally, the review of DRI 2691 took place less than a year ago, decreasing the likelihood that affected parties' views on the project have changed.

The information in our DRI 2691 Final Report from 10/11/2017 remains substantially the same in relation to the new proposal – although if we were to conduct a new review, it is probable that our Transportation Access & Mobility Division's comments would be somewhat different, given that trip generation for the new project would presumably be different (in this case, lower) and therefore the DRI traffic study would be different.

If there are changes to the new proposed project that may cause a DRI review threshold to be met or exceeded, that information should be submitted to ARC so that another review determination can be made at that time. Please feel free to contact me with any questions.

#### Best,

### **Andrew Smith**

Principal Planner, Community Development
Atlanta Regional Commission
P | 470.378.1645
asmith@atlantaregional.org
atlantaregional.org
International Tower
229 Peachtree Street NE | Suite 100
Atlanta, Georgia 30303

From: Kirk, David C. [mailto:david.kirk@troutmansanders.com]

Sent: Tuesday, July 3, 2018 10:53 AM

To: Andrew Smith < ASmith@atlantaregional.org>

Cc: Dan Schumacher <dschumacher@grubbproperties.com>; Paul O'Shaughnessy

<poshaughnessy@grubbproperties.com>; Houston, Justin <Justin.Houston@kimley-horn.com>; Richard McLeod <Richard.McLeod@dunwoodyga.gov>

Subject: DRI # 2691 - Park at Perimeter Center

Good Morning, Andrew. I hope you are well. The attached letter and site plan relate to our conversation last week concerning the continued validity of DRI Review #2691 (Park at Perimeter Center). I submitted the "Pre-Application Review Application" to the City of Dunwoody last Friday (June 29) and expect to submit the Rezoning and SLUP applications in the near future. Once you have had the opportunity to review the attached, please let me know if you have any questions or concerns. I appreciate your assistance with this important matter.

Best regards,

David

David C. Kirk
Direct: 404.885.3415
david.kirk@troutman.com

troutman sanders
600 Peachtree Street, NE, Suite 3000
Atlanta, GA 30308
troutman.com

This e-mail message (and any attachments) from Troutman Sanders LLP may contain legally privileged and confidential information solely for the use of the intended recipient. If you received this message in error, please delete the message and notify the sender. Any unauthorized reading, distribution, copying, or other use of this message (and attachments) is strictly prohibited.

Troutman Sanders LLP 600 Peachtree Street NE, Suite 3000 Atlanta, GA 30308-2216

troutman.com



David C. Kirk david.kirk@troutman.com

July 3, 2018

## VIA ELECTRONIC DELIVERY & FIRST CLASS U.S. MAIL

Mr. Andrew Smith Principal Planner, Community Development Atlanta Regional Commission International Tower 229 Peachtree Street, NE, Suite 100 Atlanta, Georgia 30303

Re: DRI Review #2691 (The Park at Perimeter Center) - Request for Determination of Continued Validity

Dear Andrew:

As you and I discussed late last week, the rezoning and special land use permit applications submitted to the City of Dunwoody that gave rise to the above-referenced Development of Regional Impact ("DRI") Review were withdrawn without prejudice on March 26, 2018. Following additional discussions with City of Dunwoody representatives, rezoning and special land use permit applications for a substantially identical project have been prepared and will soon be submitted to the City of Dunwoody. A comparison of the initial DRI submittal and the current proposal is below:

Project Element	Initial Proposal	Current Proposal
Residential Units	1,200 (maximum of 25% rental)	1,200 (all "for sale" units)
Net New Office Space	500,000 square feet	375,000 square feet
Retail or Other Active Street Level Uses	12,000 square feet (+/-)	12,000 square feet (+/-)

For your information, I also have included a copy of the preliminary site plan for the current proposal which indicates the location of all site access points. When compared to the original DRI submittal, this indicates the project location, site acreage, and all proposed project access points are identical. As you can see, the only substantive differences between the two proposals are the reduction in proposed new office space by approximately 125,000 square feet and the elimination of any rental housing component.

Mr. Andrew Smith July 3, 2018 Page 2



I am writing to request your formal written determination that the analysis, findings, and recommendations contained in the ARC Final Report for DRI #2691, completed October 11, 2017, remain valid with regard to the current proposal outlined above.

Should you have any questions or need any additional information, please do not hesitate to contact me at your convenience. Thanks so much for your attention to this important matter.

Yours very truly,

David C. Kirk

/dck

**Enclosure** 

CC:

Mr. Dan Schumacher

Mr. Paul O'Shaughnessy

Mr. Richard McLeod

Justin M. Houston, P.E.



### **NOTICE OF DECISION**

To: Doug Hooker, ARC (via electronic mail) Sonny Deriso, GRTA Bob Voyles, GRTA

Dick Anderson, GRTA Al Nash, GRTA

Andrew Rosti, Grubb Properties

John Walker, Kimley-Horn & Associates

Elizabeth Johnson, Kimley-Horn & Associates

David Kirk, Troutman Sanders

To: Todd Williams, Grubb Properties, Inc.

(via electronic mail)

From: Christopher Tomlinson, GRTA Executive Director

(via electronic mail) Jon West, DCA

Copy: Annie Gillespie, SRTA/GRTA

Andrew Smith, ARC

Marquitrice Mangham, ARC Paul DeNard, GDOT District 7 Edlin Regis, GDOT District 7 John Olson, City of Dunwoody Michael Smith, City of Dunwoody

Greg Floyd, MARTA

John Gurbal, Perimeter CID

Ginger Sottile, City of Sandy Springs Kristen Wescott, City of Sandy Springs

Date: October 5, 2017

**DRI 2691 The Park at Perimeter Center** Re:

Packet page:...

## Notice of Decision for Request for Expedited Review of DRI 2691 The Park at Perimeter Center

The purpose of this notice is to inform Grubb Properties,Inc. (the Applicant), City of Dunwoody (the local government), the GRTA Land Development Committee, the Georgia Department of Community Affairs (DCA), the Georgia Department of Transportation (GDOT), and the Atlanta Regional Commission (ARC) of GRTA's decision regarding DRI 2691 The Park at Perimeter Center (the DRI Plan of Development). GRTA has completed an Expedited Review for the DRI Plan of Development pursuant to sections 3-101 and 3-102 of the *Procedures and Principles for GRTA Development of Regional Impact Review* and has determined that the DRI Plan of Development meets the GRTA review criteria set forth in Sections 3-101, 3-102. F. The DRI Plan of Development as proposed is **approved subject to conditions**, as provided in Attachment A and subject to the limitations placed on allowable modifications to the DRI Plan of Development, as described in Attachment B.

This decision will become final and no further review will be required, unless: (1) a request for review by the Land Development Committee is submitted to the Executive Director within five (5) business days of receipt of this notice pursuant to Section 2-502 of the *Procedures and Principles for GRTA Development of Regional Impact Review*, or (2) an appeal by the Applicant is submitted to the Executive Director within five (5) business days of receipt of this notice pursuant to Section 2-501, or (3) an appeal by the local government is submitted to the Executive Director within five (5) business days of receipt of this notice pursuant to Section 2-501. If GRTA staff receives a request for review or an appeal, you will receive another notice from GRTA, and the Land Development Committee will hear the appeal or request for Expedited Review at its November 8, 2017 regular meeting.

The notice of decision is based upon review of the applicant's DRI Review Package. The DRI Review Package includes a trip generation/access analysis dated September 2017 prepared by Kimley-Horn and Associates and site plan dated September 5, 2017 titled "The Park 41, 47, & 53 Perimeter Center East" and received by GRTA on September 19, 2017.

Approval of the above referenced DRI by expedited review shall not constitute GRTA approval of any subsequent material modifications to the proposed DRI by the local government such that the proposed DRI is no longer eligible for approval by expedited review.

DocuSigned by: 5409E9A65D48478...

Christopher Tomlinson Executive Director Georgia Regional Transportation Authority

## Attachment A - General Conditions

**General Conditions of Approval to GRTA Notice of Decision:** 

None.

Roadway Improvement Conditions of Approval to GRTA Notice of Decision:

Perimeter Center East @ Driveway #2 (Int. #7)

• Maintain the existing intersection configuration and laneage.

## Attachment B – Required Elements of the DRI Plan of Development

## **Conditions Related to Altering Site Plan after GRTA Notice of Decision:**

The on-site development will be constructed materially (substantially) in accordance with the Site Plan. Changes to the Site Plan will not be considered material or substantial so long as the following conditions are included as part of any changes:

• All "Proposed Conditions of Approval to GRTA Notice of Decision" set forth in Attachment A are provided.