

#### **MEMORANDUM**

To: Mayor and City Council

From: Jonathan DiGioia, Safe Streets Program Manager

Date: January 27th, 2025

Nandina Lane Pilot Project **Subject:** 

#### **ITEM DESCRIPTION**

This presentation provides an overview of recent and proposed reconfigurations to Nandina Lane.

#### **DISCUSSION**

See presentation for discussion items.

#### **ATTACHMENTS**

Nandina Lane Pilot Project presentation



### Background

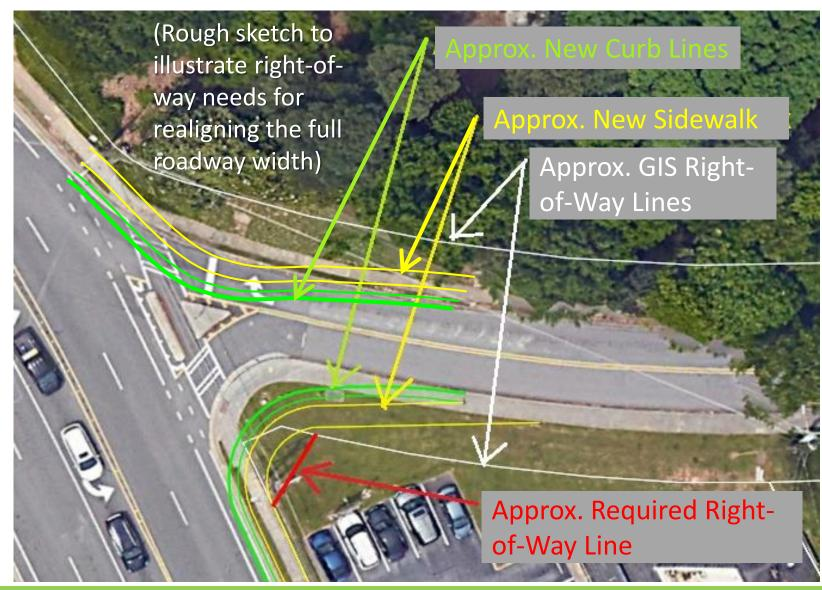
- Intersection safety concerns identified in Dunwoody Road Safety Action Plan
- Resident concerns about safety
- Crash history 2017–2023
  - ~50 crashes at Nandina Ln @ Mt. Vernon Rd
  - 1 reported pedestrian crash with injuries
  - ~5 crashes at Nandina Ln slip lane off Chamblee Dunwoody Rd
- Nandina Lane reconfiguration identified in Dunwoody Village Master Plan
- Very low traffic volumes on Nandina Lane northbound





#### Long-Term Plan

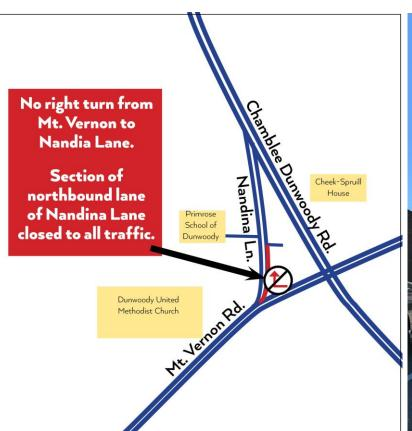
- Adjust curb lines and sidewalks to provide a more standard intersection angle to improve safety.
- Requires right-of-way acquisition and utility relocation.
- Potential timeline following Chamblee Dunwoody Village LCI project timeline.





### Pilot Project – Phase 1 (current phase)

- One-way operation of Nandina Lane at Mt. Vernon Road
- No change to traffic control north of Mt. Vernon Road



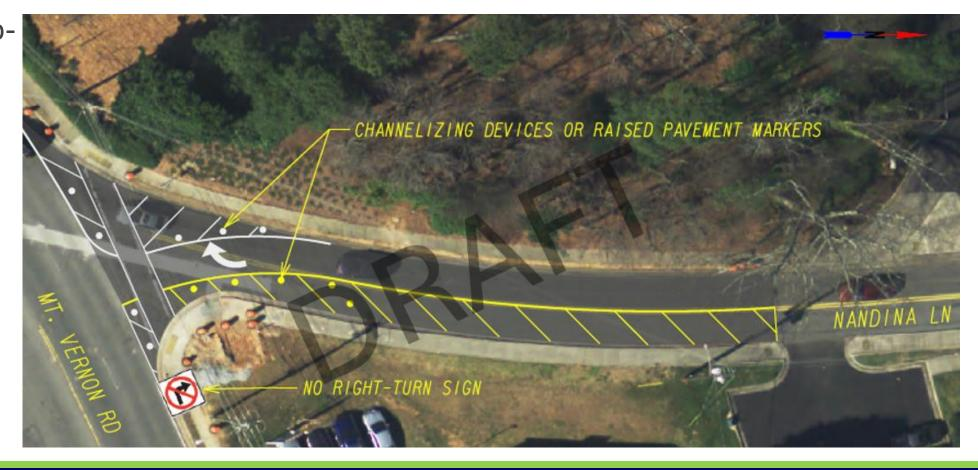






# Pilot Project - Phase 2 (proposed)

- One-way operation of Nandina Lane at Mt. Vernon Road (same as Phase 1)
- Provide a more standard intersection angle at Mt. Vernon Road to improve safety
- Provide "bulbouts" to improve pedestrian visibility





### Pilot Project - Phase 2 (proposed)

 Signing, marking, and/or other improvements at Nandina Lane at Chamblee Dunwoody Road to promote yielding for southbound drivers turning right onto Nandina Lane

 Analyze performance with near-miss data collection

 Potential to iterate with more countermeasures if needed





# Evaluation of Phase 1 (current phase)

- Economic Data
  - No significant change in visits to adjacent businesses based on Placer. Al analysis
- Crash Data
  - No new crash patterns attributable to Phase 1 implementation
- Public and Stakeholder Feedback
  - Staff coordinated with property owners along Nandina Lane prior to implementation and shared contact information
  - ~15 people reached out to staff to give feedback
    - 12 people from Primrose School of Dunwoody
    - · 3 other residents who drive through the area
  - Primary concerns included:
    - Drivers not yielding when turning right from Chamblee Dunwoody Road southbound onto Nandina Lane
    - · Longer travel times driving to and from specific destinations in the area
    - Challenges turning left out of Dunkin Donuts and dry cleaners at certain times of day



#### Staff Recommendation

- Proceed to Phase 2 implementation
- Continue to collect data and monitor performance





